

ALL PSPCL AND CHANDIGARH ADMINISTRATION MOCK TEST AVAILABLE HERE

WWW.GILLZMENTORTEST.COM

Subscribe Now

Subscribe Now

Subscribe New

SUBSCRIBE OUR CHANNEL



Gillz mentor e-learning PREPARATION WITH



499

599

INDIAN GEOGRAPHY

1250+ Objective Questions on Indian Geography for all competitive exams in India



Gillz mentor e-learning PREPARATION W



QUESTIONS WITH ANSWERS



Physiology Gillz mentor e-learning BEST PREPA of India



CLICK HERE TO GET PSPCL MOCK TEST

- 1. Which state has smallest land area? [IAS 2003]
 - (a) Goa
 - (b) Nagaland
 - (c) Sikkim
 - (d) Tripura

Ans: (a)

- 2. The climate of India is mainly tropical because: [CDS 2002]
 - (a) of the location of the Himalayas in its North
 - (b) major part of India lies within the tropics
 - (c) of the overpowering influence of India Ocean
 - (d) of the seasonal influence of jet streams

Ans: (a)

- 3. The two volcanic islands in the Indian territory are: [CDS 2002]
 - (a) Kavaratti and New Moor
 - (b) Bitra and Kavaratti
 - (c) Pamban and Barren
 - (d) Narcondam and Barren

Package 3

599

200) Section less

to be salled Nav

Ans: (d)

- 4. Among the following Union Territories of India, which one has the largest size? [CDS 2002]
 - (a) Pondicherry



Gillz mentor e-learning BEST PREPARATION WITH US



CLICK HERE TO GET PSPCL MOCK TEST

HURRY UP!

Parkage 1

Package 2

ackage 3

299

CHIQ DSDC1 / Mock York

50 Section Test

Waterfeller Tilliant has

Subscribe Man

499

All Dringage carel. Essays

Access Some E. Louises a PEU

Valuation Strengths.

Subjection Brown

599

All Dangan rasid. Exam

SODA Dicele leve

ART Donales - Day

Calculate 12 Characters

subscribe New

- (b) Lakshadweep
- (c) Daman and Diu
- (d) Chandigarh

Ans: (a)

5. Which one of the following pairs is correctly matched? [CDS 1999]

- (a) Plimsoll Line: India and Afghanistan
- (b) Durand Line: India and Myanmar
- (c) Macmohan Line: India and Nepal
- (d) Radcliffe Line: India and Pakistan

Ans: (d)

BEST PREPARATION WITH US

- Duncan Passage is situated between: [CDS 1999](a) Minicoy and Amindiv
 - (b) Minicoy and Maldives
 - (c) Little Andaman and Car Nicobar
 - (d) South Andaman and Little Andaman

Package 1

Package 2

e-learning

Package 3

Ans: (d)

7. Ten Degree Channel is between: [CDS 2011]

- (a) Dover and Calais
- (b) Alaska and Russia
- (c) Little Andaman and Car Nicobar
- (d) North Korea and South Korea

Ans: (c)

8. If the usual rule of calculation of time were applied for the extremes of Gujrat and Arunachal Pradesh, then approximately time: [CPO AC 2003]

- (a) at Gujarat would be ahead of that at Arunachal Pradesh by about 3 hours
- (b) at Gujarat would be ahead of that at Arunachal Pradesh by about 2 hours
- (c) at Arunachal Pradesh would be ahead of that at Gujarat by about 3 hours
- (d) at Arunachal Pradesh would be ahead of that at Gujarat by about 2 hours

Ans: (d)

9. 'Indian Standard Meridian' passes through the states of UP, MP: [CDS 2000]

- (a) AP and Karnataka
- 6 FREE ONLINE COACHING CLICK HERE AND FREE STUDY NOTES

- (b) AP and Tamil Nadu
- (c) Karnataka and Tamil Nadu
- (d) Orissa and AP

Ans: (d)

- 10. The Lakshadweep Islands are situated in: [Bank PO 2007]
 - (a) Indian Ocean





CLICK HERE TO GET PSPCL MOCK TEST

HURRY UP!

299

Charles Lost

Subscribe Now

All Dompay Covil I varied

2000 Earlies feed

1000 Section Test

Access Secure F Books & CDF

Valuative St Daniths

An Dangan cost Teams

one thick feat

200 Section test

they from wese

Access All L books - Ppt

Valuaty 12 Hourts

Subscibe Now

- (b) Arabian Sea
- (c) Bay of Bengal
- (d) none of these

Ans: (b)

11. Which foreign country is closest to Andaman Islands? [CPO SI 2003]

- (a) Sri Lanka
- (b) Myanmar
- (c) Indonesia
- (d) Pakistan

Ans: (b)

BEST PREPARATION WITH US

12. Which one of the following States shares boundaries with the maximum number of other States of India? [CPO AC 2003]

mentor e-learning

- (a) Madhya Pradesh
- (b) Maharashtra
- (c) Assam
- (d) Bihar

Package 2

Package 3

Ans: (c)

13. Jharkhand does not share boundary with: [CPO AC 2003]

- (a) West Bengal
- (b) Orissa
- (c) Chhattisgarh
- (d) Madhya Pradesh

Ans: (d)

Subscribe Now

Subscribe New

- 14. Which of the following is east of the Andaman and Nicobar Islands?
 - (a) Thailand
 - (b) Sri Lanka
 - (c) Indonesia
 - (d) All of them

Ans: (c)

- 15. The States which have common borders with China are:
 - 1. Jammu and Kashmir
 - 8 FREE ONLINE COACHING CLICK HERE AND FREE STUDY NOTES

- 2. Sikkim
- 3. Arunachal Pradesh
- 4. Himachal Pradesh
- (a) 1, 3 and 4
- (b) 1, 2 and 3
- (c) 1 and 3
- (d) 1, 2, 3 and 4



Gillz mentor e-learning BEST PREPARATION WITH US



CLICK HERE TO GET PSPCL MOCK TEST

HURRY UP!

Parkage 1

ening respect these years

meaning the same of the same

THE SECTION LAST

Security Section Fills

Votable 17 builties

Subscribe Now

499

All Dringsty Crivil Tysins

SUBJECT PROCESS DEST

Valuation 21 Countries

Subscribe Now

Package 3

599

100 to Direct Cont.

Carlos Socialistica (Control

and the same and t

OUTSIDE OFFICE PROPERTY.

School of the section

subscribe New

Ans: (d)

16. The States of India having common border with Myanmar are: [CDS 1993]

- (a) Mizoram, Manipur, Nagaland, Arunachal Pradesh
- (b) Mizoram, Tripura, Meghalaya, Assam
- Mizoram, Manipur, Tripura, Meghalaya (c)
- Assam, Manipur, Tripura, Arunachal Pradesh (d)

Ans: (a)

17. The State with the largest area under waste land is:

- (a) Gujarat Z TTETTOT E-1E21
- Madhya Pradesh (b)
- Jammu and Kashmir (c)
- (d) Rajasthan

Ans: (c)

18. The largest population of Scheduled Tribes is in:

- (a) Himachal Pradesh
- (b) Madhya Pradesh
- (c) Arunachal Pradesh
- Sikkim (d)

Ans: (b)

19. The Himalayan mountain system belongs to which one of the following? [Asstt Grade 1991]

- (a) Fold mountains
- (b) Volcanic mountains
- (c) Block mountains
- (d) None of these

Ans: (a)

20. The oldest mountains in India according to geographical history are: [Asstt Grade 1991]

- (a) Satpuras
- (b) Nilgiris
- (c) Vindhyas
- Aravallis (d)

Ans: (d)

- 21. The highest mountain peak in India is: [LIC 1994]
 - (a) Kanchenjunga
 - (b) Mount Everest
 - (c) Mt. K₂



Gillz mentor e-learning BEST PREPARATION WITH US



CLICK HERE TO GET PSPCL MOCK TEST

HURRY UP!

Parkage 1

Package 3

299

Chargers and Laboration

CONTRACTOR STATE OF THE STATE O

Secretary September 1980

Waterleton Titlemattes

Subscribe Now

499

All Pringaly covid 1 source

DUCKS SHOULD BE THESE

Access Section II broades a PERF

Malulity Straubles.

Subjection Brown

599

All Danguit Court 1 sca

THOSE ECONOMISSION

Secretary Add Complex a Days

Calculate 12 Characters

Sales and the Name

(d) Nanda Devi

Ans: (c)

- 22. Which one of the following is the correct sequence of the age of formation-from the youngest to the oldest-of the given mountain ranges?
 - (a) Himalayas, Vindhyas, Western Ghats, Deccan Traps
 - (b) Deccan Traps, Western Ghats, Vindhyas, Himalayas
 - (c) Himalayas, Western Ghats, Vindhayas, Deccan Traps
 - (d) Vindhyas, Himalayas, Deccan Traps, Western Ghats

Ans: (a)

- 23. Arakan Yoma is the extension of the Himalayas located in:
 - (a) Kashmir
 - (b) Nepal
 - (c) Baluchistan
 - (d) Myanmar

Ans: (d)

Package 2

ackage 3

- 24. Match the following: [CDS 2000]
- A. Pir Panjal

1. Arunachal Pradesh

- B. Dhauladhar
- 2. Uttaranchal
- C. Nag Tibba

3. Jammu and Kashmir

- D. Mishimi Hills
- 4. Himachal Pradesh

A	В	C	D Subscribe Now
(a) 4	3	1	2
(b) 3	4	2	1
(c) 3	4	1	2
(d) 4	3	2	1

Ans: (b)

- 25. The transport route connecting the Kashmir from Leh crosses the high mountain ranges at the: [IAS 2003]
 - (a) Pir Panjal pass

- Karakoram Pass (b)
- Banihal pass (c)
- (d) Zoji La pass

Ans: (b)

- 26. Which one of the following mountains is not the part of Eastern Ghats? [IAS 2003]
 - (a) Sheravoy hills



Gillz mentor e-learning PREPARATION WITH



1499

- (b) Javadi hills
- (c) Nallamala hills
- (d) Elamalai hills

Ans: (d)

27. Kodaikanal, the famous hill-station of South India, is situated on: [IAS 2003]

- (a) Palni hills
- (b) Anaimalai mountain
- (c) Nilgiri mountain
- (d) Cardamon hills

Ans: (a)

28. Which one of the following statements is NOT correct? [IAS 2003]

- (a) Black cotton soil of north-west India was formed by the weathering of basaltic lava rocks
- (b) Sedimentary rocks are distinguished from other types of rocks by the presence of distinct layers
- (c) Granite has large crystals of quartz, feldspar and mica in it
- (d) A metamorphic rock is softer and less compact than its original type

Ans: (d)

29. Which of the following relates to the formation of the Himalayas?

- (a) Folding of the earth's crust
- (b) Accumulation of loess deposits
- (c) Folding of the geosyncline
- (d) Faulting of the earth's crust

Ans: (c)

30. Which one of the following is most prone to earthquakes? [CDS 2000]

- (a) Coastal plains
- (b) Old shields
- (c) Plateaus
- (d) Young folded mountains

Ans: (d)

31. The correct sequence of the different sections of the Himalayas in terms of their

stretch (in kilometre) in the descending order is : [IAS 2003]

- (a) Punjab Him., Kumaon Him., Nepal Him., Assam Him.
- (b) Nepal Him., Assam Him., Punjab Him., Kumaon Him.
- (c) Kumaon, Hlm., Nepal Him., Assam Him., Punjab Him.
- (d) Nepal Him., Assam Him., Kumaon Him., Punjab Him.

Ans: (b)



32. The Vindhyas belong to which class of mountains?

- (a) Block mountains
- (b) Fold mountains
- (c) Volcanic mountains
- (d) Residual mountains

Ans: (a)

33. The mountain range which stretches from Gujarat in west to Delhi in the north is the:

mentor e-learning

PARATION WITH

- (a) Aravallis
- (b) Vindhyas
- (c) Satpuras
- (d) Kaimur range



Ans: (a)

34. The Himalayas are formed of parallel fold ranges of which the oldest range is: [IAS 1994]

- (a) the Siwalik Range
- (b) the Lesser Himalayas
- (c) the Great Himalayan Range
- (d) the Dhaula Dhar Range

Ans: (c)

35. Maharashtrian Plateau is made up of: [I. Tax & Central Excise 1992]

- (a) alluvial soil
- (b) coral reef
- (c) sandstone
- (d) lava

Subscribe Now

Sales III A NAM

Ans: (d)

36. The highest peak in South India is:

- (a) Doda Betta
- (b) Makurti
- (c) Analmudi
- (d) None of these

Ans: (c)

- 37. Aravalli ranges are an example of: [Asstt Grade 1993]
 - (a) straight mountains
 - (b) block mountains
 - (c) residual mountains
 - (d) volcanic mountains

Ans: (c)





CLICK HERE TO GET PSPCL MOCK TEST

HURRY UP!

Package 1

Package 3

299

CINIQ DODGE LABOR TOOL

Section 5 Section City

Votable 17 builties

Subscribe Now

499

All Dringage cover 1 scarce

Access some E. books a PER

Valuation 311 Fauther.

Subjection Brown

599

All Dangate costs. I see

SECTION DESCRIPTION

Access All I books - Day

Calculate 12 Characters

subscribe New

38. Which of the following mountain passes lies outside India?

- (a) Khyber
- (b) Bomdila
- (c) Bara Lacha La
- (d) Shipkila

Ans: (a)

39. Zozila Pass connects: [IFS 1989]

- (a) Kashmir and Tibet
- (b) Nepal and Tibet
- (c) Leh and Kargil
- (d) Leh and Snnagar



Ans: (d)

40. Which of the following passes and locations is/are wrongly matched?

- 1. Zojila and Burzil Jammu & Kashmir
- 2. Bara Lapcha La and Shipki La Uttar Pradesh
- 3. Thaga La, Niti Pass and Lipu Lekh Himachal Pradesh
- 4. Nathu La and Jelep La Sikkim
- (a) 1 and 2
- (b) 2 and 3
- (c) 3 and 4
- (d) 1, 2 and 3

Ans: (b)

41. Which of the following are true with respect to the Indian Peninsular Plateau?

- 1. The southern plateau block is formed mainly of granites and gneiss
- 2. The Deccan lava plateau is an elevated tableland consisting of horizontally arranged lava sheets

nentor e-learning

- 3. The Malwa plateau dominates the Vindhyan scarps forming the northern flank of the plateau
- 4. The troughs of the Narmada and the Tapti are interposed between the Vindhyan and the Satpura ranges.
- (a) I, II and III
- (b) I and II
- (c) I, II, III and IV

(d) I, III and IV

Ans: (c)

- 42. Which of the following is the main difference between the Western and Eastern Ghats ?
 - (a) Height
 - (b) Continuity



Gillz mentor e-learning BEST PREPARATION WITH US



CLICK HERE TO GET PSPCL MOCK TEST

HURRY UP!

*299

Chry DSDCL / Avek from P.

Assertion Fost:
Access Same PER

Subscribe Now

499

All bringley court it was a second to second t

Subscribe Now

Package 3

599

2005 Brock best 2005 Section 1984.

Server All E. Boorles - PER

School of Charles

subscribe New

- (c) Proximity to the coast
- (d) Vegetation

Ans: (b)

43. Which of the following is not true with regard to the coastal plains of India?

liz mentor e-learni

- (a) The west coast has a narrow alluvial margin interspersed by hilly terrain
- (b) The eastern coast has a wide plain with well-developed deltas of the major rivers
- (c) The west coast has little indentation except towards the south
- (d) The west and east coasts, have the same alluvial features

Ans: (d)

44. In which one of the following is the Himalayan pass Shipki La located? [IAS 2008]

- (a) Chandra valley
- (b) Hunza valley
- (c) Nubra valley
- (d) Sutlej valley

Ans: (d)

45. Arrange the following hill ranges in order from north to south:

- 1. Nallamala Hills
- 2. Nilgiri
 - 3. Anaimalai
 - 4. Cardamon Hills
 - (a) I, IV, III, II
 - (b) I, II, III, IV
 - (c) II, I, III, IV
 - (d) I, II, IV, III

Subscribe How

Salba editor Nave

Ans: (b)

46. Arrange the following Himalayan peaks in order as they occur from west to east:

- 1. Kanchenjunga
- 2. Mt. Everest
- 3. Nanda Devi
- 4. Dhaulagiri
- (a) I, II, III, IV
- (b) I, II, IV, III

- (c) III, II, I, IV
- (d) III, IV, II, I

Ans: (d)

- 47. Arrange the following ranges in order as they occur from north to south:
 - 1. Pir Panjal
 - 2. Karakoram



Gillz mentor e-learning BEST PREPARATION WITH US



CLICK HERE TO GET PSPCL MOCK TEST

HURRY UP!

299
mg respect these real
tecture less
sq section test
econes some Pla

Subscribe Now

499

Althorophy construction

2000 Exact feet

1000 Section Test

Acres Seam E books - PDI

Mahabe Strantos

Subscribe Now

Parkagers

All Dissipations I have

2005 Section lest. 1005 Topic West

Access All E. Doolos - Par

ability 12 charter

Subscribe New

- 3. Zanskar
- 4. Ladakh
- (a) II, IV, III, I
- (b) II, III, IV, I
- (c) I, II, IV, III
- (d) III, II, IV, I

Ans: (a)

48. Consider the following: [IAS 2004]

- 1. Mahadeo Hills
- 2. Sahyadri Parvat
- 3. Satpura Range



What is the correct sequence of the above from the north of the south?

- (a) 1, 2, 3
- (b) 2, 1, 3
- (c) 1, 3, 2
- (d) 2, 3, 1

MIGE

Package 3

Ans: (c)

49. Which of the following gives the correct sequence of hills in the east-west direction?

- (a) Naga, Mikir, Khasi, Garo
- (b) Garo, Khasi, Mkir, Naga
- (c) K'hasi, Garo, Naga, Mikir
- (d) Mikir, Naga, Khasi, Garo

Ans: (a)

50. Consider the following mountain ranges: [CDS 2002]

- 1. Ladakh Range
- 2. Karakoram
- 3. Greater Himalayas
- 4. Zanskar Range

What is the correct sequence of these from south to north?

- (a) 3, 4, 1, 2
- (b) 3, 1, 4, 2



- (c) 4, 2, 3, 1
- (d) 4, 3, 2, 1

Ans: (a)

51. Match the following: [CDS 2009]

Pass

State



Gillz mentor e-learning BEST PREPARATION WITH US



CLICK HERE TO GET PSPCL MOCK TEST

HURRY UP!

Park and 1

200

Child Despet Check Tools

SUSSITION TOST

Special tree personal ratio

Author as more

Subscribe Now

499

Alt Dringaly carel Teams

Access Samue E. Lioudes a PEU

Valuation 311 Fauther.

Subscribe Now

Package 3

599

TOTAL PRODUCT TOTAL

Street Southern 1984

professional and the second

Salara Day Name

- A. Zoji La Pass
- 1. Sikkim
- B. Bara Lacha Pass
- 2. Uttarakhand
- C. Jelep La Pass
- 3. Himachal Pradesh

D. Niti Pass

4. Jammu and Kashmir

- Α
- B
- D

- (a)

- $\frac{3}{3}$ m $\frac{1}{4}$ nto $\frac{4}{2}$ e-learning
- (c)

- (d) 2
- BEST PREPARATION WITH US



Which one of the following States in India has the broadest continental shelf? [IAS 2008]

- (a) Andhra Pradesh
- (b) Gujarat
- (c) Karnataka
- (d) Tamil Nadu

Ans: (d)

Which of the following are true regarding Chhota Nagpur? [CDS1994]

- It is one of the former princely states.
- 2. It is a plateau area in Jharkhand inhabited mainly by thetribals.
- It is a name given to the contiguous tribal areas in Bihar, West Bengal. Orissa and M.P.
- (a) 1 and 3
- (b) 2 and 3

- (c) 1 and 2
- 1, 2 and 3 (d)

Ans: (c)

The new alluvial deposits found in the Gangetic plain are known as: [CDS 2001] **54.**

- (a) bhabar
- (b) bhangar
- khadar (c)

(d) terai

Ans: (c)

55. Match the following:

- A. Bhabar 1. Younger alluvium
- B. Terai 2. It is very porous



Gillz mentor e-learning PREPARATION WI



499

- C. Bhangar
- 3. Has thick forest and wild life
- D. Khadar
- 4. Older alluvium
- A
- В
- \mathbf{C}
- D

- (a) 2
- 3
- 4
- 4

(b) 1 (c) 4

(d)

- 2 3
- 2
- 3
- 1
- 2

Ans: (a)

Gillz mentor e-learning



- 56. The correct order of the given hills from west to east is: [NDA 2001]

 (a) Garo-Jaintia-Naga-Khasi
 - (b) Khasi-Naga-Jaintia-Garo
 - (c) Khasi-Garo- Jaintia-Naga
 - (d) Garo-Khasi-Jaintia-Naga

Ans: (d)

57. A rift valley is formed mainly due to: [NDA 2003]

- (a) forces of tension in the earth's crust
- (b) the subsidence of the floor of a river valley
- (c) the valley formed after the formation of fold mountains
- (d) the deepening of a valley by ice action

Ans: (b)

58. The Himalayas are generally divided into three ranges which do not include:

- (a) Siwalik
- (b) Greater Himalayas
- (c) Karakoram
- (d) Lesser Himalayas

Ans: (c)

59. What do you understand by the term 'Doab'?

- (a) Where the delta of river begins
- (b) Where two or more rivers meet
- (c) Land between two separate river systems

Land between two tributaries of a river (d)

Ans: (d)

- 60. Which one of the following statements is wrong regarding the "Vale of Kashmir"? [CDS 2002]
 - (a) It is a synclinal valley
 - It is situated 'between the Pir Panjal Range and the Lesser Himalayas



- It is drained by the river Jhelum
- Previously it was a bed of a great lake, subsequently uplifted. (d)

Ans: (b)

61. Match the following: [IAS 2007]

Valley

State

- A. Dzukou Valley
- 1. Himachal Pradesh
- B. Yumthang Valley
- 2. Sikkim
- C. Neora Valley
- 3. Nagaland
- D. Sangla Valley
- 4. West Bengal



- C A B
 - (a) 1

- (b)

- (d)

Ans: (c)

62. Match the following: [CDS 2001]

Mountain passes in Himalayas

States

A. Changla

1. Arunachal Pradesh

e-learning

B. Shipkila

2. Himachal Pradesh

C. Zozila

3. Jammu and Kashmir

- D. Bomdila
 - A
- В
- \mathbf{C}
- D

- (a) 3

- 1

- (b) 3
- 4

2 (c) 3

(d)

- 3
- 1 2

1

Ans: (a)

- 63. Considering the location of mountains in India which one of the following is in right sequence from south to north? [NDA 1992]
 - (a) Dodabetta, Kailash, Dhaulagiri, Vindhyachal
 - (b) Dodabetta, Vindhyachal, Dhaulagiri, Kailash
 - (c) Dhaulagiri, Kailash, Dodabetta, Vindhyachal
 - (d) Dhaulagiri, Vindhyachal, Dodabetta, Kailash



Gillz mentor e-learning BEST PREPARATION WITH US



CLICK HERE TO GET PSPCL MOCK TEST

HURRY UP!

. 200

ening respect to hook most

SUSSELLOR TOST

Special and performance and the

Salba er iben Mana

499

All bringing const. I some

DOOR SHOULD IN THESE

Access teams I books a file.

Valuation 311 Faulties

Subscribe Now

599

and a track heat

Zinos Socialistica.

terror All E. Dender - 1959.

Mahatity 12 Charles

subscribe New

Ans: (b)

64. Siwaliks are: [IFS 1989]

- (a) to the north of Himadri
- (b) foothills of Himalayan ranges
- (c) in Meghalaya
- (d) the plateau between Pamirs and Myanmar

Ans: (b)

65. Palghat joins which of the following states? [Stenographers' Exam 1994]

- (a) Sikkim and West Bengal
- (b) Maharashtra and Gujarat
- (c) Kerala and Tamil Nadu
- (d) Arunachal Pradesh and Sikkim

Ans: (c)

66. Consider the following statements:

- 1. Cherrapunji is located on the south side of Garo hills.
- 2. Cherrapunji is about 1700 m above mean sea level.

Which of the statements given above is/are correct? [IAS 2008]

- (a) 1 only
- (b) 2 only
- (c) Both 1 and 2
- (d) Neither 1 nor 2

Ans: (c)

67. _____ forms the western boundary of the Indian sub-continent.

- (a) Aravalli
- (b) Pirpanjal
- (c) Karakoram
- (d) Hindukush

Ans: (d)

68. Why is it that the Himalayan region is poor in mineral resources?

(a) Displacement of rock strata has disturbed the arrangement of rocks and made it complex

- (b) It is made up of crystalline rock
- (c) the terrain makes exploitation of minerals difficult
- (d) The climatic conditions are not suitable, for exploitation of minerals

Ans: (a)

69. Which one of the following gives the correct sequence of Himalayan peaks in the direction east to west?



- (a) Dhaulagiri, Kanchenjunga, Makalu, Mt. Everest
- (b) Kanchenjunga, Makalu, Dhaulagiri, Mt. Everest
- (c) Makalu, Dhaulagiri, Kumaun, Namcha Barwa
- (d) Namcha Barwa, Kanchenjunga, Mt. Everest, Nanda Devi

Ans: (d)

70. Which one of the following is the junction point of the Eastern Ghats and Western Ghats? [IAS 2004]

- (a) Javadi Hills
- (b) Anaimalai Hills
- (c) Nilgiri Hills
- (d) Shevaroy Hills



Ans: (c)

71. The highest peak of the Himalayas in India is in : [CDS 2004]

- (a) Uttar Pradesh
- (b) Kashmir
- (c) Sikkim
- (d) Himachal Pradesh

Ans: (c)

72. Match the following: [NDA 2001]

Doolea	Mountain range		
Peaks	Mountain range		
A. Gurushikhar	1. Zanskar		
	- 1 - 1 - 1 - 1 - 1 - 1 - 1 - 1 - 1 - 1		
B. Dhupgarh	2. Satpura		
Subscribe New	Subscribe Now		
C. Doda Betta	3. Nilgiri		

- C. Doda Betta 3. Nilgiri
- D. Nanga Parbat 4. Vindhya

5. Aravalli

A	В	C	D
(a) 4	2	5	1
(a) 4 (b) 3	4	1	5
(c) 4	5	2	1

(d) 5 3 1 2

Ans: (d)

73. Where exactly is Aksai Chin?

- (a) Near Leh
- The north-east corner of Jammu and Kashmir
- Along the Zaskar mountains



Gillz mentor e-learning BEST PREPARATION WITH



499

(d) South of the Siachen Glacier

Ans: (b)

74. Nanda Devi peak forms a part of: [IAS 2003]

- (a) Assam Himalayas
- (b) Kumaon Himalayas
- (c) Nepal Himalayas
- (d) Punjab Himalayas

Ans: (b)

75. Which one of the following statements is not correct? [IAS 2005]

- (a) The Western Ghats are relatively higher in their northern region
- (b) The Anal Mudi is the highest peak in the Western Ghats
- (c) Tapi river lies to the south of Satpura
- (d) The Narmada and the Tapi river valleys are said to be old rift valleys

Ans: (a)

76. Which one of the following is the correct sequence of the given hills starting from the north and going towards the south? [IAS 2005]

- (a) Nallamalai Hills Nilgiri Hills Javadi Hilis Anaimalai Hills
- (b) Anaimalai Hills Javadi Hills Nilgiri Hills Nallamalai Hills
- (c) Nallamalai Hills Javadi Hills Nilgiri Hills Anaimalai Hills
- (d) Anaimalai Hills Nilgiri Hills Javadi Hills Nallamalai Hills

Ans: (c)

77. What is the name of the highest summit of Nilgiri Hills? [Asstt Comm 2008]

- (a) Coonoor-betta
- (b) Anaimudi
- (c) Doda-betta
- (d) Vellangiri

Ans: (c)

78. Which one of the following Himalayan Passes was reopened around in the middle of the year 2006to facilitate trade between India and China? [IAS 2007]

- (a) Chang La
- (b) JaraLa

34 FREE ONLINE COACHING CLICK HERE AND FREE STUDY NOTES

- Nathu La (c)
- (d) Shipki La

Ans: (c)

- 79. Where are Shevaroy Hills located? [IAS 2007]
 - Andhra Pradesh
 - Karnataka (b)



Gillz mentor e-learning BEST PREPARATION WITH



499

- (c) Kerala
- (d) Tamil Nadu

Ans: (d)

80. In which State is the Guru Shikhar Peak located? [IAS 2007]

- (a) Rajasthan
- (b) Gujarat
- (c) Madhya Pradesh
- (d) Maharashtra

Ans: (a)

Gillz mentor e-learning

81. The hill range that separates the state of Manipur from the state of Nagaland is known as: [CDS 2009]

- (a) Arakan hills
- (b) Patkai hills
- (c) Barail hills
- (d) Manipu

Package

Package 2

Package :

Ans: (c)

82. Which one of the following does NOT lie in Maharashtra? [UP PCS 2011]

- (a) Balaghat Range
 - (b) Harishchandra Range
 - (c) Mandav Hills
 - (d) Satmala Hills

Ans: (c)

83. Arrange the following hills of southern India from north to south:

- 1. Nilgiri
- 2. Cardamom
- 3. Nallamala
- 4. Anaimalai

Select the correct answer using the code given below: [Asstt Commdt 2011]

- (a) 3-1-4-2
- (b) 4-3-1-2
- (c) 1-3-4-2

(d) 1-2-3-4

Ans: (a)

- 84. Amritsar and Shimla are almost on the same latitude, but their climate difference is due to [BPSC 2011]
 - (a) the difference in their altitudes
 - (b) their distance from sea



Gillz mentor e-learning BEST PREPARATION WITH US



CLICK HERE TO GET PSPCL MOCK TEST

HURRY UP!

ening respect these trees

SUSSITION TOST

Specification permanent and

Subscribe Now

499

All Dungaly cost. Evans

.....

Access Senting T. Liouvier a PEU

Malabity 31 Families

Salar Salar Salar

Palettagers

599

TOTAL PARTY PARTY

2004 Serrion Fest

THE RESERVE OF THE PARTY OF THE

Salienty 12 Charles

subscribe New

- (c) snowfall in Shimla
- (d) pollution in Amritsar

Ans: (a)

85. The length of India's coastline is about: [SBI 2013]

- (a) 5900 km
- (b) 6100 km
- (c) 7000 km
- (d) 7500 km

Ans: (d)

Gillz mentor e-learning

- 86. Which State has the largest coastline in India? [Railway 2009]
 - (a) Gujarat
 - (b) Tamil Nadu
 - (c) Karnataka
 - (d) Andhra Pradesh

Ans: (a)

Package 2 Pack

- 87. The Karakoram Highway connects which of the following pairs of countries? [Bank PO 1991]
 - (a) India-Nepal
 - (b) India-China
 - (c) India-Pakistan
 - (d) China-Pakistan

Ans: (d)

- 88. Which of the following latitudes passes through India? [RRB 1994]
 - (a) Equator
 - (b) Arctic Circle
 - (c) Tropic of Capricorn
 - (d) Tropic of Cancer

Ans: (d)

- 89. Which one of the following countries has the longest international boundary with India? [CDS 2012]
 - (a) Bangladesh
 - 38 FREE ONLINE COACHING CLICK HERE AND FREE STUDY NOTES

- (b) Bhutan
- (c) China
- (d) Pakistan

Ans: (a)

90. India is the seventh largest country in the world and it covers a total area of approximately: [Railway 2012]



- (a) 2700000 sq. km
- (b) 3000000 sq. km
- (c) 3200000 sq. km
- (d) 3600000 sq. km

Ans: (c)

91. Consider the following statements:

- 1. The continental shelves of Lakshadweep are originated due to coral reefs.
- 2. The continental shelves of western coast are due to faulting and submergence.

Which of the statement(s) given above is/are correct? [IAS 2009]

- (a) 1 only EST PREPARATION WITH US
- (b) 2 only
- (c) Both 1 and 2
- (d) Neither 1 nor 2

Ans: (c)

92. Which of the following is the correct chronological order of the formation of the following states in India?

- 1. Sikkim
- 2. Mizoram
- 3. Goa
- 4. Arunachal Pradesh
- (a) 3, 1, 2, 4
- (b) 1, 2, 3, 4
- (c) 1, 2, 4, 3
- (d) 1, 4, 2, 3

Subscribe Now

Salba er Bas Nasa

Ans: (c)

93. The largest southernmost single island in India is: [CBI 1994]

- (a) Rameswaram Island
- (b) Minicoy Island
- (c) Car Nicobar Island
- (d) Great Nicobar Island

Ans: (d)

94. "This Union Territory possesses a coastal stretch of about 45 km with 28 marine fishing villages. However 45% of the population is engaged in agriculture and allied products".

Which among the Territories is referred passage?

- (a) Lakshadweep
- (b) Pondicherry
- (c) Andaman and Nicobar



Gillz mentor e-learning BEST PREPARATION WITH US



CLICK HERE TO GET PSPCL MOCK TEST

HURRY UP!

299

Impostor the real

Inches lest

Suscibe Now

499
All Dringaly Carol Texamon 2007 Earlies Feet to Desire Feet Access Sentine E transcer (EDF Mathelity SEE Fauthor)

599
All bringin cost Tealing
and Direck Teal
200 Section test
tros form were
Access All Libraries
Valuativ 12 Floridas
Subscribe Now

(d) Daman

Ans: (a)

- 95. Which state amongst the following has the highest percentage of the Scheduled Caste population of State's population? [IAS 2004]
 - (a) Jharkhand
 - (b) Madhya Pradesh
 - (c) Punjab
 - (d) Uttar Pradesh

Ans: (a)

Gillz mentor e-learning

- 96. The Tropic of Cancer does not pass through:
 - (a) Madhya Pradesh
 - (b) West Bengal
 - (c) Rajasthan
 - (d) Orissa

Ans: (d)



97. The Tropic of Cancer passes through the States of:

- 1. Gujarat
- 2. Jharkhand
- 3. Assam
- 4. Mizoram
- (a) 1, 2 and 4
- (b) 1 and 2
- (c) 1, 3 and 4
- (d) 1, 2, 3 and 4

SCHOOL PROCESS - PROCESS

Correspondente El Troches el PERF

Validity 3 Faultis.

Subscribe www

Subsection New

Ans: (a)

- 98. Which one of the following gives the correct sequence of places going from the east to the west of India?
 - (a) Sikhar, Tinsukhia, Indore, Vadodara
 - (b) Tinsukhia, Phulpur, Udaipur, Kota
 - (c) Jorhat, Bhopal, Ahmedabad, Rajkot
 - (d) Guwahati, Silchar, Bhopal, Rajkot

Ans: (c)

- 99. Which one of the following shows the correct sequence of occurrence of the following towns/cities as one proceeds from west to east?
 - (a) Ajmer, Darbhanga, Kohima, Sikhar
 - (b) Surat, Ward ha, Rourkela, Bharuch
 - (c) Pandharpur, Gulbarga, Kottagudem, Vishakhapatnam
 - (d) Anand, Rajkot, Dhanbad, Aizawl



Gillz mentor e-learning BEST PREPARATION WITH US



CLICK HERE TO GET PSPCL MOCK TEST

HURRY UP!

299

ANAMAR LOST SUSSITION LOST

Subsection Man

499

Alt bringaly carely freezes

mos section less

SALES OF THE STATE OF THE SALES OF THE SALES

599

SMEDNINGHENSE Esseni SMOS Brook Best

1990 Francischer

ALLEGO WITH DECORD - 1915

Subscribe New

Ans: (c)

100. Which states of India have a common border with Pakistan?

- 1. Jammu and Kashmir
- 2. Himachal Pradesh
- 3. Punjab
- 4. Gujarat
- 5. Rajasthan
- (a) I, II, III, V
- (b) I, II, III, IV
- (d) I, III, IV, V



Ans: (d)

101. Which of the following sets of cities is located on the reference longitude for Indian standard time?

EPARATION WITH

- (a) Bangalore-Varanasi
- (b) Chennai-Varanasi
- (c) Kakinanda-Pondicherry
- (d) Pondicherry-Varanasi

Ans: (c)

102. Mac Mohan Line demarcates the boundary between:

- (a) India and Pakistan
- (b) India and China
- (c) India and Nepal
- (d) India and Bangladesh

Ans: (b)

103. The northern part of the west coast is known as:

- (a) Konkan coast
- (b) Coromandal coast
- (c) Malabar coast
- (d) None of these

Ans: (a)

ncksop 3

Package :

di Danjati Kasil 1 se 1003 Direk Test

1000 Topic west

fighty 12 Charles

subscribe Nov

104. The Konkan Coast stretches between:

- Goa and Cochin (a)
- Goa and Mumbai (b)
- (c) Goa and Daman
- (d) Goa and Diu

Ans: (a)





499

105. The Eastern Coast of India is known as : [I.Tax & Central Excise 1992]

- (a) Eastern Plateau
- (b) Bengal Coast
- (c) Coromandal Coast
- (d) Cyclonic Coast

Ans: (c)

106. Which of the following is the capital of the Union Territory of Dadra and Nagar Haveli? [UTI 1993]

mentor e-learning

- (a) Dadra
- (b) Nagar Haveli
- (c) Kavaratti
- (d) Silvassa

Ans: (d) CAFERE O GE PSPCL MOCK TEST

107. Kanchipuram is in which of the following states? [Bank PO 1993]

- (a) Kerala
- (b) Andhra Pradesh
- (c) Tamil Nadu
- (d) Karnataka

Ans: (c)

108. Nine Degree Channel separates: [CDS 2001]

- (a) Car Nicobar and Great Nicobar
- (b) Lakshadweep and Minicoy
- (c) Little Andaman and Car Nicobar
- (d) North Andaman and South Andaman

Ans: (b)

109. Which one of the following groups of Indian states has a common frontier with Bhutan? [CDS 2001]

- (a) Assam, Bihar, Sikkim and West Bengal
- (b) Bihar, Meghalaya, Sikkim and West Bengal
- (c) Arunachal Pradesh, Assam, Sikkim and West Bengal
- (d) Arunachal Pradesh, Assam, Sikkim and West Bengal



Subscribe New

Ans: (c)

110. Lakshadweep Islands are the product of: [CDS 1999]

- (a) volcanic activity
- (b) wave action
- (c) sea-floor expansion
- (d) reef formation



Gillz mentor e-learning BEST PREPARATION WITH US



CLICK HERE TO GET PSPCL MOCK TEST

HURRY UP!

Parkage 1

Parkings 3

200

emily period allock foot

50 Section Lest.

Sections because Fills

Author assessed

bactles Now

499

All Pringaly covid 1 years

TOCK SHOULD INST

Accessor territor II Territor e ITAT

Valuation 311 burtles.

Subjection Blow

599

All Dangah casar Toca

PROOF TOTAL WIND

Access All E. Books - PIM.

Calculate 12 Characters

subscribe New

Ans: (d)

111. Match the following: [IAS 2003]

- A. Ho 1. Chhattisgarh
- B. Baiga 2. Sikkim
- C. Kuki 3. Jharkhand
- D. Bhutia 4. Nagaland

A Gilbz mentor e-learning

- (a) 2 (b) 1 BE $\frac{3}{4}$ T PR $\frac{4}{2}$ PAR $\frac{1}{3}$ TION WITH US
- (b) 1 4 2 3 (c) 3 1 4 2
- $\binom{(c)}{(d)} \binom{3}{4} = \binom{1}{2} = \binom{3}{3} \binom{2}{1} = \binom{3}{1} \binom{$

Ans: (c)

112. Consider the following statements:

- 1. Longitude of Jabalpur's location is between those of Indore and Bhopal
- 2. Latitude of Aurangabad's location is between those of Vadodara and Pune.
- 3. Bangalore is situated more southward than Chennai.

Which of these statements is/are? [IAS 2003]

- (a) 1 and 3
- (b) Only 2
- (c) 2 and 3
- (d) 1, 2 and 3

Ans: (c)

113. India lies in the hemisphere: [SSC Graduate 2003]

- (a) Northern and eastern
- (b) Southern and eastern
- (c) Northern and western
- (d) Northern and southern

Ans: (a)

114. Which of the following cities lies to the western-most longitude? [CPO SI 2002]

- (a) Jaipur
- (b) Nagpur
- (c) Bhopal
- (d) Hyderabad

Ans: (a)





CLICK HERE TO GET PSPCL MOCK TEST

HURRY UP:

Package 1

1400

Package 3

Child DSDC1 (These field

ENTERFOR ROSE

Materials Transfer

Subscribe Now

499

All bringsty covil Twants

Access Samuel Louises - PER

Walnutty Strengths.

Subject to a second

599

All Disriptor cond. Lean

SECTION DELICISION SPENIS

titles fopolwise

Access All E. Densky - Phyl.

Walleting 12 Characters

subscribe New

115. Which one of the following sequences in the ascending order of their geographical size is correct? [CDS 2003]

- (a) Bihar Chhattisgarh Jharkhand Orissa
- (b) Jharkhand West Bengal Tamil Nadu Chattisgarh
- (c) West Bengal Bihar Chhattisgarh Tamil Nadu
- (d) Chhattisgrah Jharkhand Tamil Nadu Orissa

Ans: (b)

116. Which one of the following towns is situated easternmost? [CDS 2003]

- (a) Kohima
- (b) Jorhat
- (c) Itanagar = PARATION WITH US
- (d) Dibrugarh

Ans: (d) CK HERE TO GET PSPCL MOCK TES

117. Which of the following towns is located at easternmost? [IAS 2003]

- (a) Bokaro
- (b) Jamshedpur
- (c) Patna
- (d) Ranchi

Ans: (b)

118. Among the following cities, which one is nearest to the Tropic of Cancer? [IAS 2003]

- (a) Delhi
- (b) Kolkata
- (c) Jodhpur
- (d) Nagpur

Subscribe Now

Subscribe Now

Ans: (b)

119. Which among the following is the smallest state area wise? [IAS 2003]

- (a) Nagaland
- (b) Mizoram
- (c) Meghalaya
- (d) Manipur

Ans: (a)

120. Which one of the following States does not form border with Bangladesh? [UP PCS 2002]

- (a) Meghalaya
- (b) Tripura
- (c) Manipur
- (d) Mizoram



Gillz mentor e-learning BEST PREPARATION WITH US



CLICK HERE TO GET PSPCL MOCK TEST

HURRY UP!

Parkage 1

- ar-kasje z

Package 3

299

CITED DOUBLE LABOR TOOL

Account to the second of the second

Materials Streetles

Subscribe Now

499

All Dringage cover 1 scarce

....

Access Senting T. Leannes of PERF

Valuation Strengths.

Subscribe Now

599

All Dangah Gasar Tsan

The state of the s

Access All I Donales - Days

Calculate 12 Characters

subscribe New

	MLINE WOCK II	EST SERIES	
Ans: (c)			
121.	West Bengal shares bou	ındaries with how many foreign co	untries? [NDA 2004]
,	a) One	v	
	b) Two		
(6	c) Three		
(d) Four		
Ans: (c)			
122.	The capital of Lakshady	weep is : [Stenographers' Exam 19	901
		entor e-learn	ing
	b) Silvassa		
	c) Aizawl	EPARATION WITH	US M
(d) Kavaratti		
Ang. (d)			
Ans: (d)			
123.	Indian sovereignity in s	e <mark>a extend</mark> s uptonautical miles	•
(;	a) 8		
(1	b) 10		
(c) 12	499	599
(d) 14		
Ans: (c)		All Pringley Creek Teamer 2000 Carrier Fred	
Alis. (C)			
124.	Mount Everest, the high	nest peak in the world, is located in	100000 Federal Switzer
(:	a) Bhutan		
(1	b) China		
	c) India		
(d) Nepal	Substitute Now	
Ans: (d)			
125.	Which one of the follow	ing mountain. peaks of Himalayas i	s NOT in India? [NDA 2003]
(:	a) Annapurna		
(1	b) Nanda Devi		
(0	c) Mt. Kamet		
· ·	d) Kanchenjunga		
	-		

126. The second highest peak in the world is:

- (a) Kanchenjunga
- (b) K-2 (Godwin Austin)
- (c) Nandadevi
- (d) Lhotse

Ans: (b)





CLICK HERE TO GET PSPCL MOCK TEST

HURRY UP!

Parkago 1

Parkings 3

200

CITED DOUBLE LABOR TOOL

COLETA TOTAL TOTAL

Section 5 Section Child

Votable 17 builties

Salba ariba Mau

499

All Dangage cover 1 source

DOCK SHOULD BE THESE

Access Senting T. Leannes of PERF

Valuation Strengths.

Subscribe How

599

All banjah rasat Tsar

SECTION DESCRIPTION

DESCRIPTION OF THE PROPERTY OF

professional and the second

a based by New

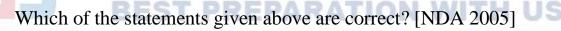
127. The highest Himalayan peak in India is:

- (a) Kanchenjunga
- (b) K-2
- (c) Nandadevi
- (d) Nanga Parbat

Ans: (a)

128. Consider the following statements:

- 1. The equatorial forests are evergreen.
- 2. The Mediterranean region has deciduous forests of broad-leaved trees.
- 3. Taiga forests are found in Kashmir.



G

- (a) 1 and 2
- (b) 2 and 3
- (c) 1 and 3
- (d) 1, 2 and 3

Ans: (d)

Package 2

Package:

129. Consider the following statements:

- 1. Korba is west to Rourkela.
 - 2. Rourkela is south to Ranehi.

Which of the statements given above is/are correct? [CDS 2005]

- (a) 1 only
- (b) 2 only
- (c) Both 1 and 2

(d) Neither 1 nor 2

Subscribe Now

Subscribe Nov

Ans: (c)

130. Match the following: [CDS 2005]

Tourism Place State

A. Munnar 1. Gujarat

B. Lonavla 2. Kerala

- C. Panehamarhi
- 3. Madhya Pradesh
- D. Saputara

4. Maharashtra

Codes:

- A
- В
- \mathbf{C}
- D

- (a) 1
- 3
- 4
- 2



Gillz mentor e-learning BEST PREPARATION WITH US



CLICK HERE TO GET PSPCL MOCK TEST

HURRY UP:

Child Desired Chick Took

and the second second second

SO SELLION LOST

499

All Dangage covid 1 years

STREET TRACER DESIGN

TOOL Services I have

Access terms I bronks a IIII

Valuation Strengths.

Subscribe Now

Package 3

599

All Dunguit tuner Tocal

DEGO: Topic Write

Access All I books - Dist

Mahatity 12 Character

subscribe New

JOIN ONLINE MOCK TEST SERIES (b) 1 1 3 2 (c) 4 3 (d) 2 4 Ans: (c) 131. Consider the following sites/ monuments: Champaner-Pavagadh Archaeological Park 1. 2. Chhatrapati Shivaji Railway Station, Mumbai Mamallapuram Sun Temple (Konark Temple) 4. Which of the above are included in the World-Heritage List of UNESCO? [IAS 2005] 1, 2, 3 and 4 1, 3 and 4 (b) 2 and4 (c) 1, 2 and 3 (d) Ans: (d) 132. In which one of the following Islands of India is an active volcano found? [CDS 2009] (a) Car Nicobar Island (b) Nancowry Island (c) Barren Island (d) Maya Bunder Island Ans: (c) 133. Which one of the following longitudes determines the Indian Standard Time? [CDS 2009] 85.5°E (a)

- (b) 86.5°E
- (c) 84.5°E
- (d) 82.5°E

Ans: (d)

134. Which one of the following cities will never get the vertical rays of the sun? [CDS 2009]

- (a) Srinagar
- (b) Mumbai

- (c) Kolkata
- (d) Thiruvananthapuram

Ans: (a)

135. Madhya Pradesh shares its border with how many States? [CDS 2009]

- (a) 3
- (b) 4



Gillz mentor e-learning BEST PREPARATION WITH US



CLICK HERE TO GET PSPCL MOCK TEST

HURRY UP!

Parkage 1

rickinge 3

299

Child Depart Check Lock

CONTRACTOR TO SERVICE TO SERVICE

Security Section Fills

Votable 17 builties

Subscribe Way

499

All Pringaly covid 1 source

.....

Access Some E. Louises a PEU

Valuation Strengths.

Subscribe Now

599

All Danjah rasar Tsar

SECON Discolic Sense.

Access All I books - Day

Calculate 12 Characters

subscribe New

OIN	ON	LINE MOCK TE	EST SERIES	
	(c)	5		
	(d)	6		
Ans: (c)			
,	ŕ	India harrana Ctat	oz alague 4lag ogga4lima9 [TAC 2000]	
130	(a)	india, now many Stati	es share the coastline? [IAS 2008]	
	(b)	8		
	(c)	9		
	(d)	10		
	(u)		ontor o loorn	in a
Ans: (c)	GIIIZ M	entor e-learn	ing
137	. Re	tween which one of th	he following pairs of islands is Dunc	can Passage located? [[AS
10,		08]	ne following pairs of islands is zen.	turi i ussuge rocureu. [1715
	(a)	South Andaman and I	Little Andaman	
	(b)	Little Andaman and C		
	(c)		nd Little Nicobar Island	
	(d)		and Great Nicobar Island	
Ans: (h)			
`	0.00			
138		nong the following Sta untry? [IAS 2008]	ates of India, which one has the old	est rock formations in the
	(a)	Assam	200000000000000000000000000000000000000	
	(b)	Bihar		
	(c)	Karnataka		
	(d)	Uttar Pradesh		
	. ,			
Ans: (c)			
139	. An	nong the following Sta	ntes, which one has the largest fore	st area? [IAS 2008]
	(a)	Gujarat	,	
	(b)	Karnataka		
	(c)	Orissa		
	(d)	Tamil Nadu		
Ans: (a)			
140	. Po	rt Blair - the capital o	of Andaman and Nicobar Islands, is	located in which one of the
0		lowing islands? [NDA	•	
			- 4	

58 FREE ONLINE COACHING CLICK HERE AND FREE STUDY NOTES

- North Andaman (a)
- Little Andaman (b)
- Middle Andaman (c)
- (d) South Andaman

Ans: (d)

141. The hill station of Coonoor is located in which one of the following states? [CDS 2008]



- (a) Karnataka
- (b) Andhra Pradesh
- (c) Kerala
- (d) Tamil Nadu

Ans: (c)

- 142. 28.38 N. and 77.12 E are the respective latitude and longitude of which one of the following places? [CDS 2008]
 - (a) Jaipur
 - (b) Delhi | z mentor e-learning
 - (c) Lucknow
 - (d) Allahabad PREPARATION (S)



Ans: (b)

- 143. Which one of the following Indian states does not have a common international border with Bangladesh? [CDS 2008]
 - (a) Manipur
 - (b) West Bengal
 - (c) Tripura
 - (d) Assam

Ans: (a)

- 144. What is the correct order of occurrence of the following places as one moves from east to west? [CDS 2008]
 - (1) Murshidabad
 - (2) Gorakhpur
 - (3) Bhopal
 - (4) Bhavnagar
 - (a) 2-4-3-1
 - (b) 1-3-4-2
 - (c) 1-2-3-4
 - (d) 4-3-2-1

Ans: (c)

- 145. Which one among the following major Indian cities is most eastward located? [IAS 2007]
 - 60 FREE ONLINE COACHING CLICK HERE AND FREE STUDY NOTES

- (a) Hyderabad
- (b) Bhopal
- (c) Lucknow
- (d) Benguluru (Bangalore)

Ans: (c)

146. Out of the four southern States: Andhra Pradesh, Karnataka, Kerala and Tamil Nadu,



which shares boundaries with the maximum number of Indian States? [IAS 2007]

- (a) Andhra Pradesh only
- (b) Karnataka only
- (c) Each of Andhra Pradesh and Karnataka
- (d) Each of Tamil Nadu and Kerala

Ans: (c)

147. Match the following: [IAS 2007]

Town	River Ne	earer to it	stor o loar	ning [
A. Betul	1.lndra		PARATION WITH	
B. Jagdalpur	2.	Narmada	AILAHON WITH	
C. Jabalpur	3. S	Shipra		
D. Ujjain	4. Tap		IIPRY IID	
A	В	C	O D	
(a) 1	4	2	Package 2	
(b) 4	91	2	3 2 5 5	599
(c) 4	1	3	2	
(d) 1	4	3	2	
. Location to			ENGINE TERMEN DESCRI	
Ans: (b)				

148. Consider the following statements:

- 1. Assam shares a border with Bhutan and Bangladesh.
- 2. West Bengal shares a border with\ Bhutan and Nepal.
- 3. Mizoram shares a border with Bangladesh and Myanmar.

Which of the statements given above are correct? [IAS 2006]

- (a) 1, 2 and 3
- (b) 1 and 2 only
- (c) 2 and 3 only
- (d) 1 and 3 only

Ans: (a)

- 149. Identify from the following states of India through which the Tropic of Cancer passes and arrange them from east to west:
 - Gujarat 1.
 - West Bengal
 - Uttar Pradesh 3.
 - **Jharkhand** 4.
 - 5. Madhya Pradesh



Gillz mentor e-learning PREPARATION WITH



- 6. Bihar
- 7. Chhattisgarh

Select the correct answer using the code given below: [NDA 2011]

- (a) 2-5-7-4-1
- (b) 2-4-7-5-1
- (c) 3-2-6-7-5
- (d) 3-7-4-6-2

Ans: (b)

150. Which of the following organisations prepares topographical maps of India? [SSC (10+2) 2010]

- (a) Geographical Survey of India
- (b) Survey of India
- (c) Geological Survey of India
- (d) Archaeological Survey of India

Ans: (a)

151. Consider the following places of Kashmir region:

- 1. Srinagar
- 2. Gilgit
- 3. Kargil
- 4. Banihal

Arrange the above places from north to south using the code given below: [CDS 2010]

- (a) 1 2 3 4
- (b) 4-3-2-1
- (c) 2 3 1 4
- (d) 2 1 3 4

Ans: (c)

152. Consider the following statements regarding Andaman and Nicobar Islands:

- 1. It enjoys equatorial climate
- 2. This is the only place in India where a volcano is located
- 3. This is the only place in India where coral bed is found

Which of the statements given above is/are correct? [NDA 2010]

- 1, 2 and 3 (a)
- 1 and 2 (b)
- 2 and 3 (c)
- (d) 1 only

Ans: (b)



Gillz mentor e-learning PREPARATION WITH



499

- 153. The latitudes that pass-through Sikkim also pass through [IAS 2010]
 - (a) Rajasthan
 - (b) Punjab
 - (c) Himachal Pradesh
 - (d) Jammu & Kashmir

Ans: (a)

- 154. Duncan Passage is located between [CDS 2012]
 - (a) South and Little Andaman
 - (b) Little and Great Nicobar
 - (c) North and Middle Andaman
 - (d) Middle and South Andaman



Ans: (a)

155. If India adopts two time zones based on 75°E meridian for western India and 90°E meridian for eastern India, which one among the following states of eastern India will be benefitted most? [Asstt Commdt2011]

or e-learning

- (a) Manipur
- (b) West Bengal
- (c) Assam
- (d) Bihar

Ans: (c)

- 156. The large States of India in the order of area are [BPSC 2011]
 - (a) Rajasthan, Madhya Pradesh, Maharashtra
 - (b) Madhya Pradesh, Rajasthan, Maharashtra
 - (c) Maharashtra, Rajasthan, Madhya Pradesh
 - (d) Madhya Pradesh, Maharashtra, Rajasthan

Ans: (a)

- 157. Which of the following States has the largest number of people belonging to Scheduled Caste? [BPSC 2011]
 - (a) Bihar
 - (b) West Bengal
 - (c) Uttar Pradesh
 - (d) Punjab

Ans: (d)

158. Which one of the following is the southern-most city? [CDS 2004]

- Bhopal (a)
- Kolkata (b)
- Raipur (c)
- Udaipur (d)



Gillz mentor e-learning BEST PREPARATION WITH



1499

Ans: (c)

159. Bhutan is surrounded by which of the following Indian States? [CDS 2004]

- (a) Assam, Arunachal Pradesh, West Bengal, Sikkim
- (b) Assam, Mizoram, West Bengal, Bihar
- (c) Arunachal Pradesh, Meghalaya, West Bengal, Bihar
- (d) Arunachal Pradesh, Sikkim, Bihar, Meghalaya

Ans: (a)

160. 82 1 E longitude is geographically significant to India because: [CPO SI 2003]

- (a) it determines the Indian standard time
- (b) it has a bearing on the tropical climate of India
- (c) it divides' India into eastern and western zones
- (d) it enables determining local time in eastern India

Ans: (a)

161. Which one of the following groups comprises of States sharing borders with Chhattisgarh? [NDA 2002]

- (a) Andhra Pradesh, Jharkhand, Maharashtra and Orissa
- (b) Andhra Pradesh, Bihar, Maharashtra and Uttar Pradesh
- (c) Bihar, Maharashtra, Jharkhand and Orissa
- (d) Andhra Pradesh, Jharkhand, Uttar Pradesh and West Bengal

Set Set Hou Fost

Section Setting 1990

Valuable 1990 of

iubscribe Now

Subscribe New

Ans: (a)

162. The 'Mahe region' located on the western coast of India is politically a part of the Union Territory of: [NDA 2002]

- (a) Dadra and Nagar Haveli
- (b) Diu and Daman
- (c) Lakshadweep
- (d) Pondicherry

Ans: (d)

163. Which of the following would have to be crossed to reach Sri Lanka from Nagercoil?

- (a) Sunda Strait
- (b) Gulf of Mannar
- (c) Palk Strait
- (d) Cook Strait

Ans: (b)

164. With which of the following countries has India no boundary?

- (a) Nepal
- (b) Mongolia
- (c) Myanmar
- (d) Bhutan

Ans: (b)

165. The southernmost point of India is located in:

- (a) Kerala
- (b) Tamil Nadu
- (c) Little Andaman
- (d) Great Nicobar

Ans: (d)

166. Which of the following gives the correct match of states and concentration of religious groups?

- 1. Maharashtra- Zaroastrians
- 2. Maharashtra and Arunachal Pradesh Buddhists
- 3. Rajasthan and Gujarat Jains

- Sikkim Christians 4.
- 1, 2 and 4 (a)
- (b) 2, 3 and 4
- 1, 2 and 3 (c)
- 1 and 3 (d)

Ans: (c)



Gillz mentor e-learning PREPARATION WITH



499

167. The group of languages spoken by the largest number of people in India is:

- (a) Austro-Asiatic
- (b) Indo-Aryan
- (c) Dravidian
- (d) none of these

Ans: (b)

168. Match the following:

Tribes	rea	ntor e-learr	ina F
A. Angamis	1.Meghalay		iiiig
B. Todas	2.Tamil Nadu	PARATION WITH	US H
C. Moplahs	3. Kerala		
D. Birhors	4. Nagaland		
E. Khasis	5. Madhya Pra	adesh	
Package 1	ВС	D E	
(a) 4	2 3	5499	599
(b) 5	4	анто 2 раучения по1 има	
(c) 4	3 5	$\simeq 1$ is the second to 2	
$(d) \sim 2$	5 4	1003 (500 1100) 1-1	
Anna error Senitone, PRA			
Ans: (a)			
169. Most Indians	s belong to the	group:	
(a) Caucasoi		Subscribe Now	
(b) Mongolo	id		

Ans: (a)

(d)

170. The oldest inhabitants of India are considered to be:

(a) Mongoloids

(c) Australoid

Negroid

- (b) Negritoes
- (c) Indo-Aryans

(d) Mediterraneans

Ans: (b)

171. The most urbanised community in India is that of the:

- Hindus (a)
- Muslims (b)
- Christians (c)



Gillz mentor e-learning BEST PREPARATION WITH



499

(d) Zoroastrians

Ans: (d)

172. Arrange the following religious groups in increasing order of their population in India:

- 1. Muslims
- 2. Buddhists
- 3. Sikhs
- 4. Jains
- 5. Christians
- (a) IV, II, III, V, I mentor e-learning
- (b) IV, II, I, III, V
- (c) II, IV, III, V, I
- (d) II, III, IV, I,V



Ans: (a)

150 II G. () III ' T ' ' ' I I ' O IIID DOG 20021

- 173. How many States and Union Territories are there in India? [UP PCS 2002]
 - (a) 25 States and 7 Union territories
 - (b) 28 States and 7 Union territories (including National capital territory-1)
 - (c) 24 States and 6 Union territories.
 - (d) None of the above

Ans: (b)

174. Which one among the following States is smallest in area? [IAS 2003]

- (a) Andhra Pradesh
- (b) Gujarat
- (c) Karnataka
- (d) Tamil Nadu

Subscribe Now

Subscribe Nov

Ans: (d)

175. In which one of the following Union Territories, people of the Onge tribe live? [IAS 2004]

- (a) Andaman and Nicobar Islands
- (b) Dadra and Nagar Haveli
- (c) Daman and Diu
- (d) Lakshadweep

Ans: (a)

176. Consider the following statements:

Among the Indian States:

- 1. Andhra Pradesh has the longest coastline
- 2. Gujarat has the highest number of airports





Which of the statements given above is/are correct? [IAS 2004]

- (a) only 1
- (b) only 2
- (c) Both 1 and 2
- Neither 1 nor 2 (d)

Ans: (d)

177. Amongst the following Indian States which one has the minimum total forest cover?

[IAS 2004]

- (a) Sikkim Z mentor e-learning
- (b) Goa
- **PARATION WIT** Haryana (c)
- (d) Kerala

Ans: (c)

178. Among the Union Territories which has the highest literacy rate?

- (a) Lakshadweep
- (b) Pondicherry
- (c) Delhi
- Daman and Diu

Ans: (a)

179. The percentage of literates in India is:

- (a) almost equal among males and females
- (b) lower among males than females
- (c) higher among males than females
- (d) lower in urban areas than in rural areas

Ans: (c)

180. Why is that India has one of the lowest agricultural yields in the world?

- (a) Summers are very hot
- (b) Lack of fertile soil
- (c) Farmers being poor and illiterate do not use modern farming techniques
- Occurrence of frost at night

Ans: (c)

181. To which group do the tribals of central and southern India belong?

- Proto-Australoid
- **Negritos** (b)
- Mongoloids (c)
- (d) Brachycephals

Ans: (a)





182. Why has the Green Revolution benefitted only a small section of India?

- (a) Large dependence on manual labor
- (b) Poor storage facilities
- (c) Poor farm management and administration
- (d) All of the above

Ans: (d)

183. Which one among the following is nearest to the Tropic of Cancer? [CDS 2004]

- (a) Agra
- (b) Delhi
- (c) Gwalior
- (d) Jhansi EST PREPARATION WITH US



Ans: (d)

184. Match the following:

Place of Tourist Interest

- A. Araku Valley
- B. Dalhousie
- C. Kodaikkanal
- D. Munnar

Indian State

- 1. Andhra Pradesh
 - 2. Himachal Pradesh

mentor e-learning

- 3. Kerala
 - 4. Tamil Nadu
- 5. Uttaranchal
 - 6. Uttar Pradesh

s A celbe N	В	C	D Subscribe Now	
(a) 6	3	1	5	
(b) 1	2	4	3	
(c) 1	3	4	5	
(d) 6	2	1	3	

Ans: (b)

185. The Tropic of Cancer passes through: [NDA 2004]

(a) Bihar

- Gujarat (b)
- Uttar Pradesh (c)
- Orissa (d)

Ans: (b)

186. The present demographic transition of India is indicative of: [IAS 2004]

(a) High population growth potential but low actual growth



Gillz mentor e-learning PREPARATION WITH



- (b) High population growth potential and high actual growth
- (c) Partial industrialised economy
- (d) Typically increasing urbanization

Ans: (d)

187. Match the following: [NDA 2004]

Tourist Place State

A. Amber Fort 1. Uttar Pradesh

B. Auroville 2. Pondicherry

C. Buland Darwaza 3. Karnataka

D. Gol Gumbaz 4. Rajasthan

5. Madhya Pradesh

6. Tamil Nadu

PA-kase B	C	DPackage 2	
(a) 4	6 1	2499	599
(b) 1 (c) 4	2 5 2 1	Alt Designation of the Samuel	
(d) 1	6 5	2	

Ans: (c)

188. Which one of the following pairs of states and tribes is not correctly matched? [IAS 1999]

(a) Assam: Miri

(b) Nagaland: Konyak

(c) Arunachal Pradesh: Apatani

(d) Madhya Pradesh: Lambada

Ans: (d)

189. Which of the following is/are correct about the Rann of Kachchh?

- 1. It is a flat saline marsh land
- 2. It is in Rajasthan

- 3. It is the home of the Indian Wild Ass
- 4. It is a unique land formation supporting several singular species of fauna
- (a) 1, 2 and 3
- (b) 2, 3 and 4
- (c) 1, 3 and 4
- (d) 1, 2, 3 and 4

Ans: (c)



Gillz mentor e-learning BEST PREPARATION WITH US



CLICK HERE TO GET PSPCL MOCK TEST

HURRY UP!

Package 1

Package 3

299

CITED DODGE CANCELLOCK

The Colonial Local

SO SELLION LOST

97 - 757 - 0575 - 045

The relies were

499

All Dangage covil 1 years

.....

Access Samme E. Loontes & PEU

Walnutty STEmpter

Subscribe Now

599

Will Dringate Guiser Toscini

THOSE ECONOMISSION

Access All E. Books - PIM.

Calculate 12 Characters

a based has bloom

190. Which of the following statements regarding literacy in India are correct?

- 1. A person who can only read but cannot write is not defined literate
- 2. Children below 7 years of age are not taken into consideration even if they are able to read and write
- 3. For the purpose of census, a person is deemed literate if he or she can read and write with understanding in any of the 22 languages mentioned in the Eighth Schedule of the Constitution
- 4. The fact that a district has attained hundred percent literacy does not mean that the entire population in the district is literate

mentor e-learning

- (a) 1, 3 and 4
- (b) 2, 3, and 4
- (c) 1, 2 and 3 ST PREPARATION WITH US
- (d) 1, 2, and 4

Ans: (b) CX FERETO GET PSPGL MOCK TEST

191. Match the following:

District Package	State		
A. Anantapur		injab	500
B. Bijapur	2. Raja	sthan	All Dongon cost 1 sams
C. Bharatpur	3. Ka	rnataka	
D. Ferozepur	4. A ₁	ndhra Pradesh	
A B	C	D Valuative Stranities,	
(a) 4 3 (b) 4 3		1 Subscribe Now	
	4 1	2	
(d) 3	4 2	1	

192. Which of the following tribes is not found in Central India? [IAS 2003]

(a) Gonds

Ans: (a)

- (b) Todas
- (c) Bhils
- (d) Munda

Ans: (b)

- 193. In which of the following towns does the LMT (Local Meridian Time) show the greatest deviation from the 1ST (Indian Standard Time)? [NDA1991]
 - (a) Delhi
 - (b) Cochin



Gillz mentor e-learning BEST PREPARATION WITH US



CLICK HERE TO GET PSPCL MOCK TEST

HURRY UP!

200

chargers and characteristics.

50 Section Test

Votettly 17 better

Subscribe Now

499

All Dringaly cared Teamer

.....

Access terms I bronks a IIII

Withhitty STEmples

Subscribe Now

Package 3

599

and they bear

.....

BILLION THURSDAY SAFERS

Access All E. Danillo, - Phys.

Calculate 12 Charles

subscribe New

- (c) Mumbai
- (d) Kohima

Ans: (d)

194. What separates Daman and Diu? [RRB 1993]

- (a) Narmada River
- (b) Gulf of Khambat
- (c) Gir Hills
- (d) Tapti River

Ans: (b)

Gillz mentor e-learning

195. Which of the following Indian states does not lie on in 1do-Banqla border? [Bank PO 1993]

- (a) Assam
- (b) Mizoram
- (c) Tripura
- (d) Manipur

Ans: (d)

Package 2

196. Port Blair is situated in : [NDA 1993]

- (a) North Andaman
 - (b) South Andaman
 - (c) Middle Andaman
 - (d) Little Andaman

Ans: (b)

197. Lakshadweep is a group of how many islands? [Teachers' Exam 1994]

- (a) 22
- (b) 25
- (c) 32
- (d) 35

Ans: (b)

198. The Union Territory of Dadra and Nagar Haveli lies between which of the following states of India? [UDC 1993]

(a) Andhra Pradesh and Madhya Pradesh

83 FREE ONLINE COACHING CLICK HERE AND FREE STUDY NOTES

- (b) Gujarat and Madhya Pradesh
- (c) Madhya Pradesh and Maharashtra
- (d) Gujarat and Maharashtra

Ans: (d)

199. The smallest Union Territory is:

(a) Chandigarh



Gillz mentor e-learning BEST PREPARATION WITH US



CLICK HERE TO GET PSPCL MOCK TEST

HURRY UP!

299
Chity respect to the areas?
Assessed to the Less to the Accesses Seattle (CE)
Valuable Telepothe
Subscribe Now

499
All Dringaly Carol Texamon 2007 Earlies Feet to Desire Feet Access Sentine E transcer (EDF Mathelity SEE Fauthor)

An Diagraph Color Leading
1003 Drock Leat
2003 Sortion Lest
1003 Topic Write
Ancess All L. Books - PDF
Malanty 12 (books
Subscribe Now

- (b) Pondicherry
- (c) Lakshadweep
- (d) Andaman and Nicobar Islands

Ans: (c)





CLICK HERE TO GET PSPCL MOCK TEST

Package 1

Indian Rivers, Lakes

and Water World



1. The 'Chilka lake region' lies in between the deltas of: [NDA 2003]

- (a) Ganga and Mahanadi
- (b) Godavari and Krishna
- (c) Mahanadi and Godavari
- (d) Krishna and Cauvery

Subscribe Now

Salba elles New

Ans: (c)

2. River Damodar is called 'Sorrow of Bengal' because it : [CPO SI 2003]

- (a) gets flooded often causing havoc
- (b) causes maximum soil erosion
- (c) forms number of dangerous waterfalls
- (d) is not a perennial river

Ans: (a)

- Shyok is a tributary of: **3.**
 - (a) Brahmaputra
 - Indus (b)
 - Chenab (c)
 - (d) Sutlej

Ans: (b)



Gillz mentor e-learning PREPARATION WITH



4. In the decreasing order of the length of the rivers, the correct sequence is : [CPO AC 2003]

- (a) Brahmaputra Ganga Godavari Narmada
- (b) Ganga Godavari Brahmaputra Narmada
- (c) Brahmaputra Narmada Godavari Ganga
- (d) Ganga Brahmaputra Godavari Narmada

Ans: (a)

5. Which of the following is true with regard to the, characteristics of the Himalayan rivers?

- 1. Many of them have their sources in the Inner Himalayas
- 2. They have a perennial flow
- 3. They have a great capacity for erosion
- 4. They do not form gorges
- (a) I and II
- (b) I, II and III
- (c) III and IV
- (d) II and IV

ackage 2

Package 3

Ans: (b)

6. Match the following:

Rivers Origin

- A. Indus
- B. Ganga 2. Tibet
- C. Godavari 3. Madhya Pradesh
- D. Narmada 4. Maharashtra

5. Karnataka

A	В	C	D
(a) 2	1	4	3
(b) 4	3	2	1
(c) 1	2	3	4
(d) 3	4	1	2

Ans: (a)

- 7. Teesta forms a part of which major river system?
 - Ganga
 - Krishna (b)
 - (c) Cauvery
 - (d) Brahmaputra



Gillz mentor e-learning PREPARATION WITH



Ans: (d)

By what name is the Ganga known in Bangladesh? 8.

- (a) Padma
- (b) Bhagirathi
- Rupnarayan (c)
- Nubra (d)

Ans: (a)

9. Which of the following is false?

- (a) Krishna serves Maharashtra and Andhra Pradesh
- (b) Godavari serves Madhya Pradesh
- Mahanadi serves Bihar and Orissa (c)
- (d) Narmada serves Maharashtra and Madhya Pradesh

Ans: (b)

10. Which of the following peninsular rivers is westward flowing?

- (a) Mahanadi
- (b) Godavari
- Tapti
- Cauvery (d)

Ans: (c)

11. Which of the following rivers is known as 'Vridha Ganga'?

- (a) Godavari
- (b) Krishna
- Mahanadi
- (d) Cauvery

Ans: (a)

Match the following: **12.**

- A. Flows between the Satpuras and the Vindhyas
- 1. Mahanadi

B. Formsa delta in Orissa

- 2. Narmada
- C. Hemavati, Herangi and Amravati are tributaries
- 3. Brahmaputra

D. Riveralso known as Tsangpo

4. Cauvery

5. Krishna

A

В

 \mathbf{C}

D

(a) 2

5

3 4

(b) 1 (c)



Gillz mentor e-learning PREPARATION WITH



OIN	ON	LINE M	<u>IOCK</u>	TEST S	ERIES			
	(d)	5	1	3	2			
Ans: (a)							
13.		ost of the i	rivers fla	wing west	tward from	n the Westeri	n Chats do n	ot form deltas
13.		cause:	111015110	owing west	waru mon	i tiic vvesteri		ot form deltas
	(a)	of the hig	h gradie	nt				
	(b)	they are t						
	(c)	they are	_					
	(d)	there is 1			tor	e-leai	mina	
Ans: (a	a)		-				ming	
14.	_	ACCOUNT NO.	4 40 0	m	e correctly	matched?	H US	
	1.	Narmada Godavari	-	ır				
	2. 3.	Mahanadi		ek				
S	elect				codes give	n b <mark>elo</mark> w:		
	(a)	2 and 3						
	(b)	1 and 3			1/1/0			'E00
	(c)	1 and 2 1, 2 and	3					322
A (ari, 2 and	J. 14.15					
Ans: (d)							
15.				O		the Himalay		1000 Form were
	1.	They are activity	of youthi	tul nature, 1	forming dee	p gorges and j	performing in	tense erosional
	2.	•	free to fo	orm their c	ourses and	follow a dend	lritic pattern	
	3.			rge basins			1	
	(a)	I and II						
	(b)	I and III						
	(c) (d)	II and III I, II and						
A	` /	i, ii uiid	•••					
Ans: (a)							
16.	_		re four	places situ	ated on th	e banks of th	e Narmada :	
<u> </u>	1. 1 <u>F</u>	Jabalpur REF ONI	INF CO	ACHINC	CI ICK HI	ERE AND FR	FF STIIDV N	NOTES
9	' I I'	KIND OITL		ACIIIII	CLICK III	ME ALLD I'M	EE GIUDII	ICIED

- 2. Mandla
- 3. Amarkantak
- 4. Bharuch

In which order do these places occur from the source of the river to its mouth?

- (a) 3, 2, 1,4
- (b) 4, 3, 2, 1



Gillz mentor e-learning BEST PREPARATION WITH US



CLICK HERE TO GET PSPCL MOCK TEST

HURRY UP!

Parkage 1

rickinge 3

299

Child bear a large and

SUSSELLION LOST.

Section 5 Section City

Waterlets Tribunities

The relies were

499

All Fringsty covil 1 years

no che sveneta e la la sella

Access Samme E. Loontes & PEU

Valuation Strengths.

Subscribe How

599

All Dangate color 1 see

SECTION DESCRIPTION

Service Management

Calculate 12 Characters

ubscribe New

- (c) 2, 1, 4, 3
- (d) 1, 4, 3, 2

Ans: (a)

17. Which of the following gives the correct descending order by length of the rivers of India?

- (a) Brahmaputra, Ganga, Godavari, Kosi
- (b) Ganga, Brahmaputra, Krishna, Godavari
- (c) Ganga, Godavari, Krishna, Yamuna
- (d) Ganga, Yamuna, Godavari, Mahanadi

Ans: (c)



18. The Himalayan riversare:

- (a) monsoon fed
- (b) snow fed
- (c) ephemeral
- (d) seasonal

Ans: (b)

Package 2

rickige :

19. By which name does the Brahmaputra enter into India?

- (a) Manas
 - (b) Dhansiri
 - (c) Dlhang
 - (d) Tsangpo

Ans: (c)

20. The Tibetan river 'Tsangpo' enters India through the State of: [NDA 2004]

- (a) Arunachal Pradesh
- (b) Assam
- (c) Manipur
- (d) Nagaland

Ans: (a)

21. Near the lake Mansarovar in Tibet, the river which has its source is/are: [Teachers' Exam 1994]

(a) Indus

- (b) Sutlej
- (c) Brahmaputra
- (d) All of these

Ans: (d)

- 22. Which of the following is an inland drainage area? [CDS 1994]
 - (a) Sambhar area



Gillz mentor e-learning BEST PREPARATION WITH US



CLICK HERE TO GET PSPCL MOCK TEST

HURRY UP!

299

This population for a section for the sec

499
Althogay cool resonance too test
roos section test
access teams I books a fill yellolicy a Danthey

599

Millimon cost Teams

mos muck feat

200 Section test

mos form were

Access All Libroks - PDF

Malanty 12 Librokhs

Subscribe Now

- Chilka region (b)
- Mansarovar lake (c)
- Rann of Kutch (d)

Ans: (d)

23. Which of the following rivers flows through Maharashtra and Gujarat? [CDS 1993]

- Sabarmati (a)
- Godavari (b)
- (c) Mahi
- z mentor e-learning **Tapti** (d)

Ans: (d)



- 24. The river basin which is called 'Ruhr of India' is:
 - (a) Damodar
 - (b) Hooghly
 - (c) Godavari

Swarnarekha Ans:

(a)

25. Which of the following is the longest river in India? [LIC 1994]

- (a) Ganga
 - (b) Narmada
 - (c) Brahmaputra
 - (d) Godavari

Ans: (a)

26. The longest river of peninsular India is:

- (a) Narmada
- (b) Godavari
- Mahanadi (c)
- (d) Cauveri

Ans: (b)

27. Which of the following rivers meet Ganga in Bihar? [PCS 1995]

- Ghaghra 1.
- Gandak



95 FREE ONLINE COACHING CLICK HERE AND FREE STUDY NOTES

- 3. Son
- Punpun 4.
- (a) 1, 2 and 4
- 1, 3 and 4 (b)
- 2 and 4 (c)
- 1, 2, 3 and 4 (d)



Gillz mentor e-learning PREPARATION WITH



Ans: (d)

28. Which of the following river is known as India's River of Sorrow? [UDC 1993]

- (a) Hooghly
- (b) Damodar
- (c) Ghaghara
- (d) Kosi

Ans: (d)

29. The highest waterfall in India is: [PCS 1994]

- (a) Sivasundaram
- (b) Jog
- (c) Courtallam
- (d) Hogenakal

Ans: (b)

30. In which state is Jog Falls located?

- (a) Maharashtra
- (b) Karnataka
- (c) Tamil Nadu
- (d) Kerala

Ans: (b)

31. Consider the following rivers:

- 1. Ganga
- 2. Brahmaputra
- 3. Godavari
- 4. Krishna

Which of these rivers build a common delta? [CDS 2001]

- (a) 1 and 4
- (b) 1 and 3
- (c) 1 and 2
- (d) 3 and 4

Ans: (c)



Package 3

`599

2005 Section field

disting 12 Changles

INDEED NOW

- The Sivasamudram Falls is on: [Teachers' Exam 1994]
 - (a) Cauvery
 - Subernarekha (b)
 - (c) Indravati
 - (d) None of these

Ans: (a)



Gillz mentor e-learning PREPARATION WITH



33. The Bhakra Nangal Multipurpose Project is a joint venture of [IAS 2009]

- (a) Punjab and Haryana only
- (b) Punjab, Haryana and Rajasthan only
- (c) Punjab, Haryana, Rajasthan and Himachal Pradesh
- (d) Punjab and Himachal Pradesh only

Ans: (b)

34. The correct sequence of the eastward flowing rivers of the peninsular India from north to south is: [IAS 2002]

- (a) Subarnarekha, Mahanadi, Godavari, Krishna, Pennar, Cauvery and Vagai
- (b) Subarnarekha, Mahanadi, Krishna, Godavari, Cauvery, Vagai and Pennar
- (c) Mahanadi, Subarnarekha, Godavari, Krishna, Cauvery, Pennar and Vagai
- (d) Mahanadi, Subarnarekha, Krishna, Godavari, Cauvery, Vagai and Pennar

Ans: (a)

35. Wular lake of Kashmir is a: [IAS 2003]

- (a) Ox-bow lake
- (b) Lake formed by blocking of ice
- (c) Lake formed by terminal morainic dam
- (d) Lake formed by deposition of silt

Ans: (c)

36. The second largest river basin in India is of the river: [CBI1994]

- (a) Brahmaputra
- (b) Narmada
- (c) Krishna
- (d) Godavari

Ans: (d)

37. The second largest basin in Peninsular India is:

- (a) Cauvery Basin
- (b) Godavari Basin
- (c) Narmada Basin
- (d) Krishna Basin

Ans: (d)

- Which of the following rivers existed before the uplift of the Himalaya? [IAS 2003] **38.**
 - Brahamaputra (A)
 - (B) Sutlej
 - Indus (C)
 - (D) Bhagirathi
 - A and C (a)
 - Band C (b)



Gillz mentor e-learning PREPARATION WITH



- (c) A, Band C
- (d) A, B, C and D

Ans: (c)

39. Which one the following is a correct sequence of rivers in terms of their total basin area, in the descending order? [IAS 2003]

e-learning

- (a) Ganga, Indus, Brahmaputra, Godavari
- (b) Indus, Ganga, Brahmaputra, Godavari
- (c) Brahmaputra, Indus, Ganga, Godavari
- (d) Indus, Ganga Godavari, Brahmaputra

Ans: (c)

- 40. Which of the following lakes were formed by volcanic activities? [IAS 2003]
 - (A) Lonar lake
 - (B) Bhim Tal of Kumaun
 - (C) Toba lake
 - (D) Keloed lake
 - (a) A and C
 - (b) A and D
 - (c) A, C and D
 - (d) A, B, C and D

Ans: (c)

41. Match the following: [Asstt Comm PF 2002]

City River passing through the city

- A. Nasik
- 1. Krishna

B. Surat

2. Cauvery

C. Ujjain

- 3. Godawari
- D. Vijayawada
- 4. Shipra
- 5. Tapti
- A
- В
- C
- D

 (a) 3
 5
 4
 1

 (b) 4
 1
 3
 2

 (c) 3
 1
 4
 2

 (d) 4
 5
 3
 1

Ans: (a)

42. What is the correct sequence of the rivers- Godavari, Mahanadi, Narmada and Tapi in the descending order of their lengths? [IAS 2003]



Gillz mentor e-learning BEST PREPARATION WITH US



CLICK HERE TO GET PSPCL MOCK TEST
HURRY UP:

Package 1

Package 2

Package 3

* 299

**Mily testic (// Mark test)

Alt huggly cost (// Same test)

Access ton test

Valuativ (I Flantis)

Valuativ (I Flantis)

Subscribe Now

Subscribe Now

Subscribe Now

- (a) Godavari Mahanadi Narrnada Tapi
- (b) Godavari Narmada Mahanadi Tapi
- (c) Narmada Godavart Tapi Mahanadi
- (d) Narmada- Tapi Godavari Mahanadi

Ans: (b)

43. Arrange the following rivers from South to North: [CPO SI 2002]

- 1. Cauvery
- 2. Krishna
- 3. Godavari
- 4. Mahanadi
- (a) 1, 3, 2, 4 ST PREPARATION WITH US
- (b) 3, 4, 1, 2
- (c) 2, 4, 3, 1 = P = TO G = T PS PC | MOCK TEST
- (d) 1, 2, 3, 4

Ans: (d)

44. Arrange the following rivers in descending order of their length:

- 1. Ravi
- 2. Cauvery
- 3. Sutlej
- 4. Yamuna
- (a) 1, 2, 4, 3
- (b) 3, 4, 1, 2
- (c) 4, 3, 2, 1
- (d) 1, 2, 3, 4

Ans: (c)

499

All Dringage Covel Twants

erress teamer II brontes e 1959.

Valuation 311 handles.

Subscribe Now

All Proposition Color Law

Wit Dunjub Color Texam 1005 Chick Fest

ess All Lucies - PD

Solution 12 Charles

Subscribe New

45. Lake Sambhar is nearest to which one of the following cities of Rajasthan? [IAS 2004]

- (a) Bharatpur
- (b) Jaipur
- (c) Jodhpur
- (d) Udaipur

Ans: (b)

46. Canal irrigation is most important in the Northern Plains of India because:

103 FREE ONLINE COACHING CLICK HERE AND FREE STUDY NOTES

- the soil is porous (a)
- the level of underground water is high (b)
- the sources of canals are perennial rivers (c)
- (d) the region is densely populated

Ans: (c)

47. Which one of the following east flowing rivers of India forms rift valley due to down



warping? [IAS 1998]

- (a) Damodar
- (b) Mahanadi
- (c) Son
- (d) Yamuna

Ans: (a)

48. 'Hinterland' refers to:

- (a) continental shelf in the sea from which oil can be extracted
- (b) natural harbour used for international trade
- (c) land region extending from a seaport
- (d) abandoned sea port where trade was carried out initially

Ans: (c)

49. The port especially developed for exporting iron ore to Japan is: [CDS 2002]

- (a) Haldia
- (b) New Tuticorin
- (c) Paradeep
- (d) Vishakhapatnam

Ans: (c)

50. Which one of the following is the first company-managed major port in India? [CDS 2001, CDS 2003]

- (a) Cochin
- (b) Ennore
- (c) Tuticorin
- (d) Vishakhapatnam

Ans: (b)

51. Which one among the following has the, largest shipyard in India? [IAS 2003]

- (a) Kolkata
- (b) Kochi
- (c) Mumbai
- (d) Vishakhapatnam

Ans: (d)



Which one of the following statements is correct? [NDA 2003] **52.**

- India ranks 9th in the world's shipping tonnage
- Mumbai port handles half of the country's foreign trade (b)
- (c) Kandla and Kolkata are tidal ports
- India has 14 major ports and 129 minor ports (d)

Ans: (b)

Gillz mentor e-learning PREPARATION WITH



53. Consider the following seaports:

- 1. Chennai
- 2. Machilipattinam
- 3. Nagapattinam
- 4. Tuticorin

The correct sequence of these ports as one moves from north to south is: [CDS 2000]

- (a) 1, 2, 3, 4
- (b) 2, 1, 3, 4
- (c) 1, 3, 2, 4 z mentor e-learning
- (d) 2, 1, 4, 3



BEST PREPARATION WITH US



54. Match the following: [CPO AC 2003]

Major Port

State

- A. Jawaharlal Nehru
- 1. Tamil Nadu
- B. Paradwip Port
- 2. Maharashtra
- C. Kandla Port
- 3. Orissa
- D. Ennore Port
- 4. Gujarat

 \mathbf{C}

- A
- D

- (a) 4
- 1
- ,
- .

B

2

(b) 4

- 4
- 3
- ŀ

(c) 2 (d) 2

- 4
- s.1.

Ans: (c)

55. Which one of the following pairs of sea ports and states is not correctly matched?

- (a) Kandla: Gujarat
- (b) Paradip: Orissa
- (c) Quilon: Kerala
- (d) Kakinada: Maharashtra

Ans: (d)

- Which of the following is the deepest landlocked protected port? **56.**
 - Kandla
 - Vishakhapatnam (b)
 - (c) Haldia
 - (d) **Tuticorin**



Gillz mentor e-learning PREPARATION WITH



Ans: (b)

57. Which of the following port caters to the export of Kudremukh iron ore?

- (a) Cochin
- (b) New Mangalore
- Mumbai (c)
- Vishakhapatnam (d)

Ans: (b)

58. Which one of the following gives the correct sequence of ports down the western coast of India?

- (a) Kandla, Mumbai, Kochi, Mangalore
- (b) Porbandar, Marmagao, Mangalore, Kochi
- (c) Veraval, Okha, Marmagao, Mangalore
- (d) Mangalore, Marmagao, Kochi, Negercoil

Ans: (b)

59. Which of the following ports are on the west coast?

- Marmugao 1.
- Cochin
- New Mangalore
- 4. Paradeep
- (a) 1, 2 and 3
- (b) 1 and 3
- (c) 2, 3 and 4
- 2 and 3 (d)

Ans: (a)

60. Consider the following:

- Chilika Lake 1.
- Pulicat Lake
- 3. Vembanad Lake

Which of the above is/are lagoon(s)? [CDS 2005]

- (a) 1 and 2
- (b) 2 only

- 1 and 3 (c)
- (d) 1, 2 and 3

Ans: (d)

Consider the following ports:

- Karaikal 1.
- 2. Machilipatnam



Gillz mentor e-learning PREPARATION WITH



499

- 3. Paradeep
- 4. Visakhapatnam

What is the correct sequence of the above ports from north to south? [NDA 2005]

: Sharavati

: Godavari

- (a) 1-2-4-3
- (b) 1-4-2-3
- (c) 3-2-4-1
- (d) 3-4-2-1

Ans: (d)

62. Which of the following pairs are correctly matched? [IAS 2008]

[3]

Waterfall

- 1. Kapildhara Falls
- 2. Jog Falls
- 3. Sivasamudram Falls :: Cauvery
- (a) 1 and 2 only
- (b) 2 and 3 only
- (c) 1 and 3 only
- (d) 1, 2 and 3

Ans: (b)

63. Consider the following pairs:

Tributary River

Main River

1. Chambal

Narmada

2. Sone

Yamuna

3. Manas

Brahmaputra

Which of the pairs given above is/are correctly matched?

- (a) 1, 2 and 3
- (b) 1 and 2 only
- (c) 2 and 3 only
- (d) 3 only

Ans: (d)

- 64. Which of the following is not a tributary of the Ganga?
 - (a) Yamuna
 - (b) Son
 - (c) Gomti
 - (d) Sutlej



Gillz mentor e-learning BEST PREPARATION WITH US



CLICK HERE TO GET PSPCL MOCK TEST

HURRY UP!

Park and 1

rickage 3

299

CITED DISDOL CARROL TOOL

entre service de l'accept

Secretary Sentence PRO

Waterlety Tribuilties

Subscribe Now

499

All Fringsty covil 1 years

notes See Street, Lessit.

Access to one E. Irontes e. P. H.

Malable Shartter

Subject to a second

599

All Danguts Cold 1 John

EFFOR Toron West

Access All I books - Day

Calculate 12 Characters

subscribe New

Ans: (d)

65. River Godavari flows through: [NDA 1994]

- (a) Maharashtra and Andhra Pradesh
- (b) Maharashtra, Orissa and Andhra Pradesh
- (c) Maharashtra, Karnataka and Andhra Pradesh
- (d) Maharashtra, Karnataka, Orissa and Andhra Pradesh

Ans: (a)

66. The river Cauvery originates from which of the following states? [Bank PO 1994]

- (a) Andhra Pradesh
- (b) Tamil Nadu
- (c) Karnataka
- (d) Madhya Pradesh

Ans: (c)

67. The main river flowing in the state of Jammu and Kashmir is:

- (a) Jhelum
- (b) Indus
- (c) Chenab
- (d) Nubra

Ans: (a)

68. Which of the following rivers flows through a rift valley?

- (a) Cauvery
- (b) Narmada
- (c) Kosi
- (d) Godavari

Ans: (b)

69. The Naga hills form the watershed between India and: [IES1994]

- (a) China
- (b) Myanmar
- (c) Bhutan
- (d) Bangladesh

Ans: (b)

- 70. Which one among the following rivers has the largest catchment area? [IAS 2008]
 - (a) Cauvery
 - (b) Krishna
 - (c) Mahanadi
 - (d) Narmada

Ans: (b)





CLICK HERE TO GET PSPCL MOCK TEST

HURRY UP!

299
Chito respect takes these assertions to be some first executed Summerfully Valuables. To booths.

*499
Althopaytout ryans
2000 Each feet
1000 Section Test
Vicess Same E books a film
Valuate Strantice

599
All Danjub cost Teaths
1005 Direck Test
2005 Section Test
1005 Term West
Access All L Danks - Plat
Malighty 12 L banks
Subscribe Now

- 71. Which Indian state is known as 'Land of Five Rivers' ? [Railways 1993]
 - (a) U.P.
 - (b) Punjab
 - (c) Haryana
 - (d) Jammu and Kashmir

Ans: (b)

- 72. The biggest lake in India is:
 - (a) Dal Lake
 - (b) Chilka Lake
 - (c) Wular Lake
 - (d) Sambhar Lake



Ans: (b)

73. Which are the west-flowing rivers of southern Indian which flow into Arabian Sea? [Teachers' Exam 1991]

mentor e-learning

- (a) Chambal and Betwa
- (b) Damodar and Mahanadi
- (c) Narmada and Tapti
- (d) Krishna and Cauveri

Ans: (c)

- 74. Which of the following rivers joins Ganga at Allahabad? [RRB 1991]
 - (a) Gandak
 - (b) Ghaghra
 - (c) Kosi
 - (d) Yamuna

Subscribe Nov

to be a like New

Ans: (d)

- 75. Which of the following groups of rivers fall in the Bay of Bengal?
 - (a) Ganga, Brahmaputra, Hooghly
 - (b) Ganga, Yamuna, Godavari
 - (c) Ganga, Yamuna, Brahmaputra
 - (d) Ganga, Yamuna, Gandak

Ans: (a)

- Which one of the following states does not form part of the Narmada basin? [NDA 1993]
 - (a) Gujarat
 - Maharashtra (b)
 - Rajasthan (c)
 - Madhya Pradesh (d)



Gillz mentor e-learning PREPARATION WITH



1499

Ans: (c)

77. Narmada river originates from Amarkantak in:

- (a) Gujarat
- (b) Maharashtra
- (c) Madhya Pradesh
- (d) Chhattisgarh

Ans: (c)

78. Which one of the following is a north flowing river?

- (a) Cauvery
- (b) Narmada
- (c) Chambal
- (d) Brahmaputra

Ans: (b)

79. Match the following: [CDS 2009]

River Package 1	Tributary	Package 2	
A. Brahmaputra	1. Musi	499	599
B. Krishna	2. Tawa		
C. Names de	2 Dh	SCHOOL PARKETS CARRY	
C. Narmada	3. Bhava	ni	
D. Cauvery	4. Dikhov	V 1825 Sentine E Trombs e Prof	
Valuation 12 builting		Validity 31 builts.	
A B	C I)	
(a) 4 - 2 - 2	1	3 Subscribe Now	
(b) 4 1	2	4	

(d) Ans: (b)

(c)

3

3

80. Match the following: [IAS 2007]

Name of Confluence River merging with Alaknanda

- A. Vishnu Prayag
- 1. Bhagirathi

- B. Karna Prayag
- 2. Mandakini
- C. Rudra Prayag
- 3. Pindar
- D. Deva Prayag
- 4. Dhauli Ganga

- Α
- В
- \mathbf{C}
- D



Gillz mentor e-learning PREPARATION WI



499

- (a) 1

- 4

4

1

1

- (b) 1
- 3
- 2

- (c)
- 2
- 3
- 3 (d)

Ans: (d)

The river Cauvery flows from: [UPCS 1994] **81.**

- Andhra Pradesh to Tamil Nadu
- (b) Karnataka to Maharashtra
- (c) Karnataka to Tamil Nadu
- Kerala to Tamil Nadu (d)

Ans: (c)

BEST PREPARATION WITH US



82. Which one of the following rivers is not the tributary of Ganga? [I. Tax & Central **Excise 19931**

or e-learning

- (a) Indrawati
- (b) Son
- (c) Gomati
- (d) Yamuna

Ans: (a)

83. Which of the following rivers flows between the Vindhya and Satpura ranges?

- (a) Narmada
- (b) Tapti
- (c) Gandak
- Godavari (d)

Ans: (a)

- 84. Which of the following is an east following river of Indian Peninsula?
 - (a) Tapti
 - (b) Narmada
 - (c) Mahanadi
 - Periyar (d)

Ans: (c)

85. From north towards South, which one of the following is the correct sequence of the

given rivers in India? [IAS 2006]

- (a) Shyok Spiti Zaskar Sutlej
- (b) Shyok Zaskar Spiti Sutlej
- (c) Zaskar Shyok Sutlej Spiti
- (d) Zaskar Sutlej Shyok Spiti

Ans: (c)



Gillz mentor e-learning BEST PREPARATION WITH US



CLICK HERE TO GET PSPCL MOCK TEST

HURRY UP!

Parkage 1

200

Ching Despite Chinese Tools

SENSOR DEVICE HAS SOLD

SO SELLION LOST

Section Section Fills

Votable 17 builties

Subscribe Now

499

All Pringage and Teamer

SCHOOLESPOOLS Dest

Control of the Contro

Access territor II bronnes e III.II

Author at partition

Subscribe Now

ackage 3

599

Williampute Guisat Tasam

HOS BODO WEST

brown All F. Brooks - Day

Calculate 12 Charles

subscribe New

86. Which one of the following statements in not correct? [IAS 2006]

- (a) Mahanadi River rises in Chattisgarh
- (b) Godavari River rises in Maharashtra
- (c) Cauvery River rises in Andhra Pradesh
- (d) Tapti River rises in Madhya Pradesh

Ans: (c)

87. Among the following areas, the widest continental shelf of India is found: [IAS 1991]

- (a) around the Gulf of Cambay
- (b) around the Konkan coast
- (c) off the Krishna and Godavari deltas
- (d) around the Palk strait

Ans: (c)

88. Which one of the following lakes in India has the highest Water salinity? [NDA 1994]

- (a) Dal
- (b) Chilka
- (c) Wular
- (d) Sambhar

Ans: (d)

89. Which of the following states has the largest number of salt lakes in India?

- (a) West Bengal
- (b) Rajasthan
- (c) Gujarat
- (d) Maharashtra

Ans: (b)

90. Match the following: [IAS 2003]

- A. Tapi 1. Brahmagir
- B. Narmada 2. Mahabaleshwar
- C. Krishna 3. Amarkantak
- D. Cauvery 4. Betul

A	В	C	D
(a) 2	4	1	3
(b) 4	2	3	1
(c) 1	3	2	4
(d) 4	3	2	1

Ans: (d)



Gillz mentor e-learning BEST PREPARATION WITH US



CLICK HERE TO GET PSPCL MOCK TEST

HURRY UP!

Package 1

299

Charge testing a large at the American

SO SOLDON LOST

Section Section Filtre

Author assistance

Subscribe Now

499

All Dringage covil Teamer

Walnutry 20 Character

Package 3

599

All Dungah Gast Tocan

THOSE ECONOMISSION

Access All I Dunks - Day

Calculate 12 Charles

a baselina Naw

91. Which one of the following pairs is not correctly matched?

River City

(a) Gomti Lucknow
(b) Saryu Ayodhya
(c) Alaknanda Badrinath
(d) Narmada Satna

Ans: (d)

92. Match the following: [IAS 2004]

Beaches in India States

- A. Gopinath Beach
- 1. Andhra Pradesh
- B. Lawsons Bay Beach
- 2. Kerala

- C. Devbagh Beach
- 3. Gujarat
- D. Sinquerim Beach
- 4.Goa

Package 3

5. Karnataka

A	В	C	D All propagations F resemble	
(a) 5	B680 4	3	STRUCTURE DESIGNATION	
(b) 3		5	4 consention test	
(c) 5	00,000	2	Acces 4 some Edwards & Plan	
(d) 3	4	5	Mality Strautte	

Ans: (b)

3. Which one of the following rivers flow between Vindhyan and Satpura ranges? [NDA 2008]

e-learning

- (a) Narmada
- (b) Son
- (c) Mahe
- (d) Netravati

Ans: (a)

- 94. Amravati, Bhavani, Hemavati and Kabini are tributaries of which one of the following rivers? [NDA 2008]
 - Mahanadi (a)
 - Godavari (b)
 - Cauvery (c)
 - Krishna (d)

Ans: (c)



Gillz mentor e-learning PREPARATION WITH



499

95. Consider the following rivers:

- 1. Betwa
- 2. Kosi
- 3. Gandak

Which of the above joint(s) Yamuna river? [NDA 2008]

- (a) 1 only
- (b) 1 and 2
- (c) 1 and 3
- (d) 2 and 3

Ans: (d)

BEST PREPARATION WITH US

96. Which of the following tributaries of the Ganga System flows northwards? [CDS 2008]

z mentor e-learning

- (a) Kosi
- (b) Ghaghara
- (c) Gandak
- (d) Sone

Ans: (d)

Package 2

ackage 3

97. Match the following: [Asstt Commdt 2011]

River Tributary

- A. Godavari
- B. Krishna 2. Chambal
- C. Yamuna 3. Bhima
- D. Ganga 4. Manjira

A	В	C	D
(a) 4	3	2	1
(b) 4	2	3	1
(c) 1	2	3	4
(d) 1	3	2	4

Ans: (a)

- 98. Which one of the following cities is not located on the bank of river Ganga? [BPSC 2011]
 - (a) Fatehpur
 - Bhagalpur (b)
 - (c) Uttarkashi
 - Kanpur (d)

Ans: (c)



Gillz mentor e-learning PREPARATION WI



499

- 99. The Brahmaputra, Irrawady and Mekong rivers originate in Tibet and flow through narrow and parallel mountain ranges in their upper reaches: Of these rivers, Brahmaputra makes a "U" turn in its course to flow into India. This "U" turn is due to [CSAT 2011]
 - (a) Uplift of folded Himalayan series
 - (b) Syntaxial bending of geologically young Himalayas
 - (c) Geo-tectonic disturbance in the tertiary folded mountain chains
 - (d) Both (a) and (b) above



100. Among the following rivers, which one is the longest? [Asstt Comm 2008]



- (a) Godavari
- (b) Krishna
- (c) Mahanadi
- (d) Narmada

Ans: (a)

Package:

299
Chity Despet Fasce Foot
As a face from Jost
Accords Salme PER
Valuables

Indian Soil, Seasons

and Natural Vegetation

All Danjah casa Tsains
ands thick feat
2005 Section Dest
1005 Telm Wree
Access All L Deals - PDF
Validity 12 Featle

- 1. The formation of laterite soil is mainly due to:
 - (a) weathering
 - (b) erosion
 - (c) leaching
 - (d) deposition

Ans: (c)

- 2. Which of the following are the components of loamy soils?
 - Red soil
 - 2. Clay soil
 - 3. Alluvial soil
 - 4. Silt soil
 - Sandy soil 5.



Gillz mentor e-learning PREPARATION WITH



1499

- (a) I and II
- (b) I, III and IV
- (c) II and V
- (d) II, III and V

Ans: (c)

- 3. Soil can best be conserved on the hills by which of the cultivating methods?
 - (a) Strip cropping
 - (b) Crop rotation
 - (c) Contour ploughing
 - (d) Terracing

Ans: (c)





- 4. Which of the following is not a tropical type of soil?
 - (a) Red soil
 - (b) Desert soil
 - (c) Black soil
 - (d) Brown soil

HURRY UP

Package 2

ackage :

Ans: (d)

5. Match the following:

- A. Chernozems
- 1. Rich in calcium carbonate
- B. Black soil

2. Contains aluminium compound

C. Laterite

3. Richest soils in the world

- D. Terra Rosa
- 4. Formed in limestone
- E. Alluvial soil
- 5. It is a mixture of clay, sand and silt

A	1	В	C	D	E
(a)	1	2	3	4	5
(b)	3	1	2	4	5
(c)	4	5	3	1	2
(d)	3	4	5	2	1

Ans: (b)

- What do you understand by the word regur? 6.
 - Black soil found in the Deccan
 - Grey-brown soil found in Russia
 - Red, colour sticky soil, found in the Amazon area (c)
 - (d) Black soil found in northern Argentina



Gillz mentor e-learning PREPARATION WITH



1499

Ans: (a)

- 7. Which of the following soils is most suitable for cultivation of cereals? [CRPF 1990]
 - (a) Alluvial soils
 - (b) Red soils
 - (c) Laterite soils
 - (d) None of these

Ans: (a)

- 8. Which of the following types of soils have a marked capacity to retain water?

 [Stenographers' Exam 1994]
 - (a) Desert soil
 - (b) Laterite soil
 - (c) Red soil
 - (d) Regur soil

Ans: (d)

- 9. Under which climatic conditions do the laterite soils develop?
 - (a) Wet tropical Climate
 - (b) Hot and dry Climate
 - (c) Cold temperature Climate
 - (d) Mediterranean type of Climate

Ans: (a)

- 10. Deforestation results in:
- 1. flora destruction
- 2. fauna destruction
- 3. ecological disbalance
 - (a) 2 and 3
 - (b) 1, 2 and 3
 - (c) 1 only
 - (d) 1 and 3

Ans: (b)

- 11. The soil formed by the deposition of silt brought by rivers is :
 - (a) alluvial soil
 - (b) red soil
 - (c) black soil
 - (d) pod soil

Ans: (a)





CLICK HERE TO GET PSPCL MOCK TEST

HURRY UP!

299
may experience from
Assume East
Su Section Test
Section Same Plin
Valuates Tabouths

Subscribe Now

499

All bringing cover reserved

2000 (Exocal reserved)

1000 Section Fest

Access Source Chooses (SER

Validate Strainths)

Subscribe Now

214.46

2005 Section liest.

arrest All E. Donder - Phil

Salienty 12 Charles

a based has bloom

The Red soils develop a reddish colour due to: **12.**

- deforestation and over-grazing
- the presence of potash and magnesia (b)
- tropical monsoonal climate (c)
- a wide diffusion of iron in ancient crystalline and metamorphic Jacks (d)

Ans: (d)

Which of the following soils is very hard to cultivate? [Railways 1994] 13.

- Alluvial
- Iz mentor e-learning Black (b)
- Red (c)
- (d) Sandy



Ans: (d)

The soil which is a mixture of sand, clay and silt is known as: 14.

- (a) loamy soil
- (b) sandy soil
- (c) clayey soil
- desert soil (d)

Ans: (a)

Which of the following soils is best suited for cotton? **15.**

- (a) Regur
- (b) Alluvial

- (c) Red
- (d) Clayey

Ans: (a)

16. Which of the following characteristics is not true of alluvial soils?

- (a) These vary from sandy loam to clay in texture
- (b) These are generally rich in phosphorus but poor in potash
- (c) These are usually fine grained
- (d) These are by far the most fertile

Ans: (b)

Gillz mentor e-learning

- 17. Of the following statements about the major soil types, the incorrect one is :
 - (a) alluvial soils are easy to plough
 - (b) red soils are rich in phosphorus, nitrogen and lime content
 - (c) laterite is typically a soil of tropical regions which receive heavy seasonal rainfall
 - (d) black soil is highly retentive of moisture and very productive

Ans: (b)

18. Match the following:

- A. Alluvial Soil
- 1. Cotton
- B. Black Soil

2. Rice

C. Brown Soil

3. Tea

D. Red Soil

4. Wheat

A Subjectibe i	В	C	D Subscribe No
(a) 2	3	1	4
(b) 2	1	3	4
(c) 3	1	2	4
(d) 4	1	3	2

Ans: (d)

19. Match the following: [IAS 2003]

- A. Alluvial soil
- 1. high land of soil of plateaus



B. Black soils

2. on the periphery of plateaus

C. Red soil

3. river basin sand coastal plains

- D. Laterite soils
- 4. deccan lava tract

- A
- В
- C
- D

- (a) 3
- 4
- 2
- 1



Gillz mentor e-learning BEST PREPARATION WITH US



CLICK HERE TO GET PSPCL MOCK TEST

HURRY UP!

Parking 1

ackage 3

299

conty respect to heat frost

STENSING LINE

West and Section CITE

Votable Tribuilties

Subscribe Now

499

All Dringage cover 1 scarce

....

Access Some E. Louises a PEU

Valuation Strengths.

Subscribe How

599

All Dangah Gost Tsam

Access All I books - Day

Calculate 12 Characters

a based has bloom

- (b) 1
- 3

2

4

- (c) 3
- 4

4

1

- (d) 2
- 1

Ans: (a)

20. On the basis of the process of their formation, which' of the following soils is formed differently from the other three? [NDA 2003]

- (a) Khadar
- (b) Bhangar
- (c) Bhabar z mentor e-learning
- (d) Regur



Ans: (d)

BEST PREPARATION WITH US

- 21. Which of the following are true in respect of alluvial soil?
 - 1. Generally confined to river basins
 - 2. It has been deposited by rivers
 - 3. It is rich in phosphorus and poor in potash
 - 4. It is the most fertile soil
- Package 2

- (a) I and II
- (b) III and IV
- (c) I, II and IV
- (d) I, II and III

Ans: (c)

- 22. Peaty soil is found in:
 - (a) Kerala
 - (b) Kashmir
 - (c) Assam
 - (d) Gujarat

Ans: (a)

23. Which of the following is the most important factor in soil formation?

- (a) Relief
- (b) Climate
- (c) Natural vegetation
- (d) Rock cover

- Package 3
- 599
- Stittling to cold test
- 1000 From West
- Mahality 12 Charles
 - ubscribe New

Ans: (b)

24. Which of the following is/are not the characteristics of red soils?

- 1. They are derived from weathering of old crystalline and metamorphic rocks
- 2. They contain iron oxides
- 3. They have high water retention capacity
- 4. They have high nitrogen content



Gillz mentor e-learning BEST PREPARATION WITH US



CLICK HERE TO GET PSPCL MOCK TEST

HURRY UP!

299
congressor and real
assessor less
sussessor less
section les
sectio

499
Altringay cast review
2003 Section Test
1003 Section Test
Access Secure F Books & PEF
Maledity, S F Builtis,

599
All Dingut cold Learns
and Entire Learn
200 Section Lest
100 form West
Access All Learns
Volume 12 Floritis
Subscribe Now

- (a) II and III
- (b) Only III
- (c) Only IV

B. Dharwar Plateau

A

(d) III and IV

Ans: (d)

25. Match the following:

RegionsSoil TypesA. Malwa Plateau1. Alluvial

C. Punjab Plains 3. Red

B

D. Western Ghats 4. Regur

or e-learning

(a) 4 3 1 2 (b) 4 2 1 3 (c) 3 1 4 2

(d) 2 3 4 1

Ans: (a)

26. Which of the following is/are methods of checking soil erosion?

2. Lateritic

- 1. Strip cropping
- 2. Contour ploughing
- 3. Use of irrigation and fertilisers
- 4. Terrace farming
- (a) 1 and 2
- (b) 3 and 4
- (c) 2, 3 and 4
- (d) 1, 2, 3 and 4

Ans: (d)

27. In which of the following ways can soil be conserved?

1. Contour ploughing

JO<u>IN ONLINE MOCK TEST SERIES</u>

- 2. Terracing
- 3. Shifting cultivation
- 4. Crop rotation
- (a) I, II and IV
- (b) II, III and IV
- (c) II and IV
- (d) I and III



Gillz mentor e-learning BEST PREPARATION WITH US



CLICK HERE TO GET PSPCL MOCK TEST

HURRY UP

Parkage 1

299

enrighteened dated from

The Colonia Tools

Materials 12 feetles

Subscribe Now

499

All Dirigids covid 1 years

Transaction in the same

Access teams I because a file.

Automics arranges

Subject to a second

Package 3

599

Sings mark bear

2009 Section Less

1000 Francisco

Access All E. Danillo, - Phys.

School of Charles

subscribe New

Ans: (a)

28. Winter rains in North and North-West India are generally associated with the phenomenon of: [NDA 2003]

- (a) retreating monsoon
- (b) temperate cyclones
- (c) local thunderstorms
- (d) shift in jet streammovement

Ans: (c)

29. 'Sal' is a very important tree of: [NDA 2003]

- (a) Tropical dry deciduous forest
- (b) Tropical rain forest
- (c) Thorn forest
- (d) Alpine forest

Ans: (a)

30. Consider the following statements:

- 1. Alluvial soil is rich in chemical properties and is capable of yielding Rabi and Kharif crops.
- 2. Black soil is suitable for cotton, groundnut.
- 3. Rabi crops are reaped in autumn after sowing in June.

Which of these statements are correct ? [Asstt Comm PF 2002]

- (a) 1, 2 and 3
- (b) 1 and 2
- (c) 2 and 3
- (d) 1 and 3

Ans: (b)

31. Forest policy of govt. aims to bring what percentage of total area, under forest?

- (a) 33%
- (b) 25%
- (c) 22%
- (d) 27%

Ans: (a)

32. Riparian forest is found:

- (a) along the banks of rivers and other wetland
- (b) the tarai region, on the foot hills of Himalayas
- (c) on the foot hills of Eastern slope of Western Ghats
- (d) on the foot hills of Eastern slope of Eastern Ghats

Ans: (a)



And period there text

As there lost

SO section lost

Accord source Plo

Volute Triumths

499
All Danjaly Carel Transaction Level
1000 Section Level
Microsoftenius II Transaction
Valuative St Faultice

An Danjan cost Teams

1002 Drock Peat

2003 Sortion Dest

1002 Topic Write

Access All Eleoks - PER

Volumey 12 Christin

Subscribe Now

- 33. Most of the floods in the lowlands of N. India, the Bihar plateau and Orissa are associated with:
 - (a) easterly depression
 - (b) orographic rainfall
 - (c) South-West Monsoon
 - (d) Thunderstorm

Ans: (b)

- 34. Which of the following characteristics are associated with the dry monsoon forest of India?
 - 1. Annual rainfall is below 50 cm
 - 2. The trees are short rooted
 - 3. Thorny shrubs and grassland
 - 4. Mango, Mahua, Sisam and Keeker are the prominent trees.
 - (a) 1 and 2
 - (b) 2 and 4
 - (c) 3 and 4
 - (d) 1, 2 and 3

Package 2

Package:

Ans: (c)

- 35. The state which has attained the dubious distinction of being topper in the list with the highest encroachment of forest land:
 - (a) Bihar
 - (b) Andhra Pradesh
 - (c) Haryana
 - (d) Punjab

Ans: (c)

Subscribe Now

Subscribe Nev

- 36. During the monsoon season rainfall decreases from the Ganga delta to the Punjab plains. It is because:
 - (a) monsoon current moves westward along the Ganga plain and becomes drier
 - (b) western regions are warmer than the eastern region
 - (c) hills do not form barriers for winds
 - (d) the area is far away from the sea

Ans: (a)

- 37. The extreme of temperature between summer and winter is quite low in southern part of Peninsular India mainly because:
 - (a) the adjoining oceans moderate the temperature
 - (b) the sky is generally cloudy
 - (c) The sun's rays are almost vertical throughout the year
 - (d) strong winds flow throughout the year



Gillz mentor e-learning BEST PREPARATION WITH US



CLICK HERE TO GET PSPCL MOCK TEST

HURRY UP!

Parkage 1

Mary 1

ackage 3

299

CITED DOSDEL CANCEL TOOL

A Service Rest.

Waterlety Tribuilties

Subscribe Now

499

All Dringaly cover 1 years

TOCK SHOULD INST

Accessor territor II Territor e ITAT

Valuation Strengths.

Title costs a second

599

All Disright costs. Examp

2005 Section lost.

titles from wese

distribution of the second of the second

a baselina Naw

Ans: (a)

- 38. Which one of the following types of vegetation is referred as Monsoonforest?
 - (a) Tropical Dry-evergreen forests
 - (b) Tropical Moist-deciduous forests
 - (c) Tropical Semi-evergreen forests
 - (d) Tropical Dry-deciduous forests

Ans: (b)

- 39. Which one of the following statements is wrong regarding the "Norwesters" of Bengal?

 [IAS 2003]
 - (a) It is caused due to strong surface heating
 - (b) It originates in the Chhotanagpur plateau region
 - (c) It is a kind of thunderstorm
 - (d) None of the above

Ans: (d)

- 40. The average annual temperature of a meteorological station is 26°C, its average annual rainfall is 63 cm and the annual range of temperature is 9°C. The station in question is : [IAS 2002]
 - (a) Allahabad
 - (b) Chennai
 - (c) Cherapunji
 - (d) Kolkata

Ans: (b)

- 41. For short-term climatic predictions, which one of the following events, detected in the last decade, is associated with occasional weak monsoon rains in the Indian subcontinent? [IAS 2002]
 - (a) La Nina
 - (b) Movement of jet streams
 - (c) El Nino and southern oscillations
 - (d) Green-house effect on global level

Ans: (c)

42. What proportion of geographical land area is under actual forest cover in India? [IAS

1992]

- (a)
- (b)
- (c)
- (d)



Gillz mentor e-learning PREPARATION WITH



499

Ans: (a)

43. The most important commercial forests of India are:

- (a) tropical evergreen
- (b) tropical deciduous
- coniferous (c)
- (d) mangrove

Ans: (b)

44. Which one of the following pairs is not correctly matched? [CDS 1999]

- (a) Flood-prone area: North Bihar Plain
- (b) Drought-prone area: Kalahandi district of Orissa
- (c) Seismic zone: Himalayan region
- (d) Landslide zone: Chhotanaqpur plateau

Ans: (d)

45. The wet hill forest are found in the: [CDS 1999]

- (a) Aravallis
- (b) Mahadev Hills
- (c) Nilgiris
- (d) Satpura Hills

Ans: (c)

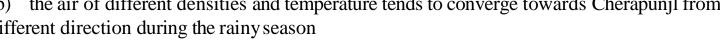
46. With reference to India, which one of the following statements is not correct? [IAS 20021

- About one-third of the area of the country records more than 750 millimetres of annual (a) rainfall.
- (b) The dominant source of irrigation in the country is wells
- Alluvial soil is the predominant type of soil in the northern plains of the country
- The mountain areas account for about thirty percent of the surface area of the country

Ans: (d)

47. Cherapunji receives more rainfall than Shillong because:

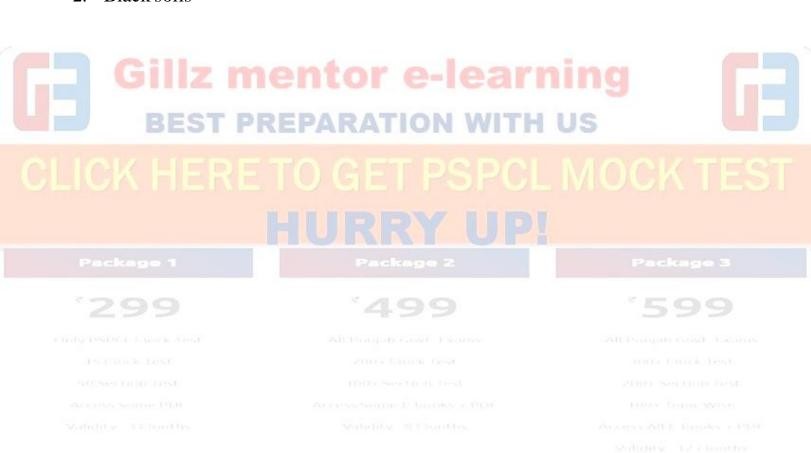
- (a) the former is nearer to the sea
- (b) the air of different densities and temperature tends to converge towards Cherapunjl from different direction during the rainy season



- (c) Cherapunji is located on the windward side
- (d) convective precipitation brings more rain at Cherapunji

Ans: (b)

- 48. Put in descending order of area with the following soils in India:
 - 1. Red soils
 - 2. Black soils



- 3. Laterite soils
- 4. Alluvial soils
- (a) I, IV, II, III
- (b) IV, II, I, III
- (c) IV, I, III, II
- I, III, IV, II (d)

Ans: (a)

49. Consider the following statements about the soils of India: [IAS 2004]

- High temperature during most of the year retards formation of humus
- Soils which have humus require regular application of chemical fertilizers to remove 2. nitrogen deficiency _____
- 3. Titanium salts in basalt impart black, colour to the soils of the Indianplateau
- Red soils are confined to the peripheral areas of the Indian plateau 4.

Which of the statements given above are correct?

- (a) 1 and 2
- (b) 1, 3 and 4
- (c) 2 and 3
- (d) 2 and 4

Ans: (b)

50. Match the following types of climate with respective regions: [IAS 2003]

- A. Monsoon type with dry summer
- 1. Interior Peninsula
- B. Monsoon type with dry winter

- 2. Indian Plain
- C. Monsoon type with short dry season
- 3. S. E. Coast

D. Semi-Arid Steppe

4. Western Coast

A	В	C	D
(a) 3	2	4	1
(b) 2	4	1	3
(c) 4	1	3	2
(d) 1	3	2	4

Ans: (a)

51. Match the following: [IAS 1997]

Climatic Conditions

- A. Madras is warmer than Calcutta
- B. Snowfall in Himalayas

Reasons

- 1. North-East Monsoon
- 2. Altitude



Gillz mentor e-learning BEST PREPARATION WITH US



CLICK HERE TO GET PSPCL MOCK TEST

HURRY UP!

Parkago 1

Package 2

ackage 3

299

emily bester translations

SUSSITION TOST

Sections because Fills

Votable 17 builties

Subscribe Now

499

All bringspread Tyans

notes See Street, Lessit.

Autorites (entre 17 december e 1904)

Valuation Strengths.

Subscribe How

599

All Dangate Gold 1-85

Access All I books - Day

Calculate 12 Characters

subscribe New

- C. Rainfall decreases from West Bengal to Punjab
- 3. Western depressions
- D. Sutlej-Ganga Plain gets some rain in winter
- 4. Distance from sea
- 5. Latitude

A	1	В	C	D
(a)	1	2	4	5
(b)	4	5	1	3
(c)	5	2	4	3

(d) 5Gill 1 m 3nto4 e-learning

Ans: (c)

- 52. Among the following places, the average annual rainfall is highest at: [CDS 2004]
 - (a) Chennai
 - (b) Kolkata
 - (c) Shillong
 - (d) Thiruvananthapuram

Ans: (c)

Package 2

Package:

53. Consider the following statements:

- 1. Tamil Nadu is the only area which receives about half of its rainfall from north-east monsoon winds.
 - 2. Kerala is the only state receiving very heavy rainfall from the south-west monsoon winds.
 - 3. In India, the south-west monsoon is stronger than the north-east monsoon.

Which of these are correct statements? [NDA 2001]

- (a) 1, 2 and 3
- (b) 1 and 2
- (c) 1 and 3
- (d) 2 and 3

Ans: (a)

54. The mean monthly temperature and rainfall of a station are given below:

Month Temperature °C Rainfall mm

January	24	2
February	25	1
March	27	0
April	29	3
May	30	16



Gillz mentor e-learning BEST PREPARATION WITH US



CLICK HERE TO GET PSPCL MOCK TEST

HURRY UP!

Parkago 1

ackage 3

299

Child Deep Control Control

SUSSITION LOST

Secretary Sentance Philip

Votable 17 builties

Subscribe Way

499

All Dringaly Carel Technol

Access Senting T. Leannes of PERF

Valuation Strengths.

Subscribe Now

599

All thangate cases a tocan

THOSE BODIES WAS A

Access All E. Books - PIM.

Calculate 12 Charles

Subscribe New

June 29 520

July 28 709

August 27 419

September 27 297

October 28 88

November 28 21

December 3 26 ment 2 re-learning

Yearly 27 2078

The above said data relate to which of following cities? [CDS 2004]

- (a) Ahmedabad
- (b) Bangalore
- (c) Mumbai
- (d) Vadodara

Package 2

Package :

Ans: (c)

55. Which one of the following pairs is correctly matched? [IAS 1997]

(a) Teak: Jammu and Kashmir

(b) Deodar: Madhya Pradesh

(c) Sandalwood: Kerala

(d) Sundari: West Bengal

Ans: (c)

56. Match the following:

Area Forest Type

A. Himalayas 1. Tropical Evergreen

B. Aravallis 2. Temperate Alpine

C. Sunderbans 3. Dry Tropical Deciduous

D. Western Ghats 4. Mangrove

A	В	C	D
(a) 1	2	4	3
(b) 4	3	1	2
(c) 2	3	4	1
(d) 2	4	3	1

Ans: (c)



Gillz mentor e-learning PREPARATION WITH



499

57. Which of the following are the main reasons for the origin of the south-west monsoon in India?

mentor e-learning

- 1. Development of a low pressure in north-west India
- 2. Deflection of trade winds
- 3. Arrival of cyclonic stream from the Pacific Ocean
- 4. Heating of the Arabian Sea and the Bay of Bengal
- (a) I, II and III
- (b) I and II
- (c) II and III
- (d) III and IV





- (a) convectional
 - (b) orographic
 - (c) monsoonal
 - (d) cyclonic

Ans: (d)

Package 2

Package :

- 59. Which of the following functions performed by a forest help most in controlling drought?
 - (a) forests act as water sheds
 - (b) forests bring rainfall in monsoon
 - (c) forests lower the temperature of the environment
 - (d) forests prevent soil erosion

Ans: (b)___

Subscribe Now

Subscribe New

- 60. Which one of the following shows the correct sequence of places in descending order of the average summer rainfall? [CDS 1993]
 - (a) Jaisalmer, Pune, Allahabad, Cherapunji
 - (b) Cherapunji, Jaisalmer, Pune, Allahabad
 - (c) Allahabad, Pune, Jaisalmer, Cherapunji
 - (d) Cherapunji, Allahabad, Pune, Jaisalmer

Ans: (d)

61. In which of the following cities of India the diurnal range of temperature is maximum?

- (a) New Delhi
- Mumbai (b)
- (c) Chennai
- Kolkata (d)

Ans: (a)

62. In which season is the frequency of tropical cyclones in the Bay of Bengal maximum? [I.



Tax & Central Excise 1991]

- (a) During monsoon
- (b) After summer
- (c) During winter
- (d) During autumn

Ans: (b)

63. The north-western India receives substantial rainfall during winter months because of:

entor e-learning

- (a) south-west monsoons
- (b) retreating monsoons
- (c) north-east monsoons
- (d) westerly disturbances

63

Ans: (d)

- 64. In which of the following states, retreating monsoon has more effect? [Asstt Grade 1991]
 - (a) Orissa
 - (b) West Bengal
 - (c) Punjab
 - (d) Tamil Nadu

Ans: (d)

- 65. Which one of the following states receives the highest rainfall during winter months? [NDA 1994]
 - (a) Punjab
 - (b) Kerala
 - (c) Meghalaya
 - (d) Tamil Nadu

Ans: (d)

- 66. The premonsoon mango showers occur predominantlyin
 - (a) West Bengal and Assam
 - (b) Deccan Plateau
 - (c) Gujarat and Maharashtra
 - (d) Kerala and Karnataka

Ans: (a)

- 67. The place which experiences minimum and maximum temperature of 28.3°C and 15°C respectively is: [Railways 1995]
 - (a) Srinagar
 - (b) Shimla
 - (c) Kullu
 - (d) Leh



Gillz mentor e-learning BEST PREPARATION WITH US



CLICK HERE TO GET PSPCL MOCK TEST

HURRY UP!

299

Chity (Special Areas Food)

Assertion Test
Accorde Same (CD)

Valuation Telepoths

499
Alternational residence from the section less to the section less to the section feet to the section f

2599
All Danjah casat Teedric
2005 Section Lest

Ans: (d)

68. Arrange the following cities in decreasing order of the rainfall they receive from the south-west monsoons in summer months:

- 1. Allahabad
- 2. Kolkata
- 3. Delhi
- 4. Patna
- (a) 2, 4, 1, 3
- (b) 3, 1, 4, 2
- (c) 1, 4, 3, 2

EPARATION W

(d) 2, 4, 3, 1



Ans: (d)

69. The climate of India is: [UP PCS 1994]

- (a) tropical climate
- (b) sub-tropical climate
- (c) savanna type of climate
- (d) subtropical monsoon

Package 3

Ans: (d)

70. Which of the following statements is true with regard to the erratic behaviour of Indian monsoons?

- (a) Uniform duration but varying amounts of rain from one year to another, as well as at different places
- (b) Uncertain date of onset and withdrawal, as well as unequal distribution of rain
- (c) Uncertain date of onset and withdrawal as well as varying amounts of rainfall during different years
- (d) Uniform duration but varying amounts of rain from place to place

Ans: (c)

71. 'Natural Vegetation' refers to:

- (a) a plant community that has been left undisturbed over a long time
- (b) plant species which live and grow together
- (c) a protected area created by using contour bunding
- (d) all of the above

Ans: (a)

72. What do you mean by 'reserved forest'?

- (a) Reserved for local use
- (b) Reserved for commercial exploitation
- (c) Reserved for hunting
- (d) Reserved for growing medicinal herbs



Gillz mentor e-learning BEST PREPARATION WITH US



CLICK HERE TO GET PSPCL MOCK TEST

HURRY UP!

Package 1

rickage 3

299

Chargers and Laboration

engine value and a second

Secretary Sections Fill II

Votable Tribuilties

Subscribe Man

499

All Dangage cover 1 source

.....

Access Samme E. Loones a PEU

Malabity 31 Families

Subject to a second

599

All Dungati Caser Toxar

1000 Form West

Access All E. Dooles - Phil-

Calculate 12 Characters

subscribe New

Ans: (b)

73. Moist tropical evergreen forests are found in:

- (a) the Shillong plateau
- (b) the Siwaliks
- (c) the Deccan plateau
- (d) southern India

Ans: (a)

74. Which of the following is not a species of tropical moist deciduous forests?

- (a) Mahagony
- (b) Sal
- (c) Shisham
- (d) Teak

Ans: (a)

75. The reason for Rajasthan being deficient in rainfall is:

- (a) the monsoon fail to reach this area
- (b) it is too hot
- (c) there is no water available and thus the winds remain dry
- (d) the winds do not come across any barrier to cause necessary uplift to be cooled

Ans: (d)

76. Rainfall from the south-west monsoon reaches:

- (a) Lahauland Spiti
- (b) Ladakh
- (c) Tamil Nadu
- (d) Delta region of Mahanadi

Ans: (d)

77. Select the correct sequence in the decreasing order of contribution to the forest cover on India: [CPO AC 2003]

- (a) Dense forest Open forest Mangrove forest
- (b) Open forest Dense forest Mangrove forest
- (c) Dense forest Mangrove forest Open forest
- (d) Open forest Mangrove forest Dense forest



Ans: (b)

- 78. Which one of the following is the characteristic vegetation of regions between the snow line and about 3000 meters above mean sea level of the Himalayan region? [CDS 2000]
 - (a) Thick forests of birch, fir, spruce and other trees
 - (b) Forests of oak, deodar, chestnut and maple trees
 - (c) A few dwarf shrubs





CLICK HERE TO GET PSPCL MOCK TEST

HURRY UP!

299

Chry Psper Lawer foot

As Care Lest

See Section Test

See Seame Plan

Valuate Telepaths

All bringay cover reasons
address to the section test
Access tennic II bronks a fill of
Valudity of Flantics

2005 Section Leafure
2005 Section Lest
2005 Section Lest
1005 Topic Wise
Access All L. Books - PDF
Volunty - 12 Floriths
Subscribe New

(d) Forests of khair, sandalwood, palas and other trees

Ans: (b)

79. Match the following:

A. Cold weather

1. June to September

B. Hot weather

- 2. October to November
- C. South-West monsoon
- 3. December to February
- D. Retreating Monsoon

4. March to May

(a) 2

T DDEDA

- (a) 3
- 1
- (b) 4
- (c) 1
- 2

(d) 3

3

(4)

4

and the same of

80. The retreating monsoon withdraws from the:

(a) west coast to the east coast

3

- (b) north to the south
- (c) north-east India to the west coast
- (d) north-west India to Bengal

Ans: (d)

Ans: (a)

81. Which of the following is recognised as a season by the meteorological department of India?

- (a) Cold weather
- (b) Hot weather
- (c) Retreating monsoon
- (d) North-eastern monsoon

Ans: (d)

82. Which one of the following places ranks second among the coldest places in the world? [CDS 2000]

(a) Dras (Jammu and Kashmir)

- Kullu (Himachal Pradesh) (b)
- Manali (Himachal Pradesh) (c)
- Itanagar (Arunachal Pradesh) (d)

Ans: (a)

- 83. Which of the following factors does not have influence on the Indian climate?
 - (a) Presence of Indian Ocean



Gillz mentor e-learning BEST PREPARATION WITH



1499

- (b) Nearness to equator
- (c) Monsoons
- (d) Ocean currents

Ans: (d)

84. Which of the following is incorrectly matched?

- (a) Aandhi Uttar Pradesh
- (b) Kalbaisakhi West Bengal
- (c) Loo North west India
- (d) Mango-showers Orissa

Ans: (d)

85. Which one of the following cities never experiences vertical rays of the sun during noon? [NDA 2002]

- (a) Chennai
- (b) Mangalore
- (c) Mumbai
- (d) New Delhi

Package 2

Package:

Ans: (d)

86. Coastal Andhra Pradesh and Orissa often face natural disasters due to: [CPO SI 2003]

- (a) cyclones
- (b) earthquakes
- (c) landslides
- (d) tornadoes

Ans: (a)

Subscribe Now

Subscribe New

87. Consider the following statements:

- 1. The south-west monsoon causes heavy rainfall in the Shillong plateau.
- 2. The north-east monsoon causes the rainfall over Orissa coast during winter.

Which of these statements is/are correct ? [CDS 2003]

- (a) 1 only
- (b) 2 only
- (c) Both 1 and 2
- (d) Neither 1 nor 2

Ans: (a)

88. Mumbai receives more rainfall than Pune because: [CPO SI 2003]

- Mumbai is on the windward side
- Pune is at a-greater elevation
- Mumbai is a coastal city (c)
- Pune has greater vegtetation than Mumbai (d)



Gillz mentor e-learning PREPARATION WITH



Ans: (a)

89. At which place will you find maximum sunlight in December?

- (a) Pune
- (b) Leh
- (c) Kolkata
- (d) Kanyakumari

Ans: (d)

90. M6nsoon retreat is marked by: [UP PCS 1995]

- 1. clear sky
- 2. high pressure conditions at the Bay of Bengal
- 3. rise in temperature on land
- (a) 1 only
- (b) 1 and 2
- (c) 2 and 3
- (d) 1, 2 and 3

Ans: (a) Package 1

Package 2

Package 3

91. Amritsar and Shimla have the same latitude yet Shimla is cooler than Amritsar because it:

- (a) lies north of Amritsar
- (b) comes under the influence of cold winds
- (c) is at a higher elevation
- (d) receives a lot of snow

Ans: (c)

92. Most of India's rainfall is: [NDA 1993]

- (a) cyclonic
- (b) convectional
- (c) elusive
- (d) orographic

Ans: (a)

93. Which region in India receives substantial rain during the winter month of January?

(a) Kerala coast

College of the street

- (b) Central India
- (c) Punjab
- (d) Rajasthan

Ans: (c)

94. Match the following:

Forest Type

Regions



Gillz mentor e-learning BEST PREPARATION WITH US



CLICK HERE TO GET PSPCL MOCK TEST

HURRY UP!

299
Interest of Assessment
Assessment fost
Assessment fost
Assessment fost
Assessment fost
Assessment fost
Assessment fost

Subscribe New

499

Alt bringing const. Essence 2000 Essent field 1000 Section Fest

Access some I hones a Mar

Subscribe Now

Package 3

599

1005 Duck lest

1000x Tournaweres

Salarity 12 Charles

subscribe New

- A. Tropical evergreen
- 1. Chhotanagpur plateau, Siwaliks

B. Monsoon

2. Shillong plateau, Sahyadris

- C. Temperate
- 3. West Bengal, Terai
- D. Mangrove

4. Eastern and Western Himalayas, Nilgiris

Α

B

 \mathbf{C}

- (a)

- (b)

- (c) 3 (d)
- BEST PREPARATION WITH US





Ans: (c)

- The temperature of Thiruvananthapuram is lower than that of Mumbai in May and 95. higher than that of Mumbai in January, because: [IAS 2004]
 - Thiruvananthapuram has cold current and Mumbai is faced with warm current
 - (b) Thiruvananthapuram has higher rainfall in summer and it is nearer to the equator
 - Thiruvananthapuram is on the windward side and Mumbai is on the leeward side (c)
 - Thiruvananthapuram is Vegetated while Mumbai is not

Ans: (b)

- 96. Xerophytic vegetation is characteristic feature of: [IAS 2004]
 - (a) Chhotanagpur plateau
 - (b) Khasi hills
 - Eastern Ghats
 - (d) Kuchchh

Ans: (d)

- 97. Of the floating iceberg in the sea, the portion remaining above the sea level is:
 - (a) 1/10th
 - 1/9th (b)
 - 1/6th (c)
 - 1/5th (d)

Ans: (a)

- 98. Which one of the following is not essentially a species of the Himalaya vegetation? [IAS 2008]
 - (a) Juniper
 - (b) Mahogany
 - (c) Silver fir
 - (d) Spruce

Ans: (b)



Gillz mentor e-learning BEST PREPARATION WITH US



CLICK HERE TO GET PSPCL MOCK TEST

HURRY UP!

299
Imigrospici (Aleck Feet)
Assertion Fost
Accurs Summerfull
Valuative Telepiths

A499
All Dumply Cover France
2000 Earch field
1000 Section Fest
Access Secure F bronks a fill of
Valenty & Flanting

599
Anthonian cost Teams
1003 Drock feet
2003 Section feet
1003 februarie
Access All Librorie
Valoury 12 Februarie
Subscribe New

- 99. Which one of the following pairs of cities have the largest annual average rain difference as compared to the other three pairs? [IAS 2008]
 - (a) Jabalpur and Nagpur
 - (b) Mumbai and Pune
 - (c) Kolkata and Bhubaneshwar
 - (d) Guwahati and Shillong

Ans: (b)

- 100. With reference to Indian forests, consider the following pairs:
 - 1. Tropical Moist Deciduous Forests Sandalwood (Santalum album)
 - 2. Tropical Dry Deciduous Forests: (Shorea robusta)
 - 3. Tropical Thorn Forests: Shisham (Dalbeigia sissoo)

Which of the pairs given above is/are correctly matched? [IAS 2001]

- (a) 1 only
- (b) 1 and 2 only
- (c) 2 and 3 only
- (d) 1, 2 and 3

Package 2

Package 3

Ans: (b)

- 101. Which one of the following types of forest covers the maximum area in India? [NDA 2001]
 - (a) Tropical rain forest
 - (b) Tropical moist deciduous forest
 - (c) Tropical dry deciduous forest
 - (d) Tropical dry evergreen forest

Ans: (b)

- 102. Among the following, which State has highest level of literacy? [NDA 2001]
 - (a) Mizoram
 - (b) West Bengal
 - (c) Gujarat
 - (d) Punjab

Ans: (a)

- 103. Which one of the following states has the largest forest area to its total land area?
 - 170 FREE ONLINE COACHING CLICK HERE AND FREE STUDY NOTES

[CDS 2001]

- (a) Mizoram
- (b) Arunachal Pradesh
- (c) Sikkim
- (d) Jammu and Kashmir

Ans: (a)





CLICK HERE TO GET PSPCL MOCK TEST

HURRY UP!

emigrosper check rock

The second second second

Secretary Sentance Philip

Author a summittee

Subscribe Now

499

All Dringsty covil 1 years

Access Samme E. Loones a PEU

Valuation Strengths.

Subscribe How

Package 3

599

All Dinnguit Color Toca

titios formi wese

Service All P. Donalds - David

Calculate 12 Charles

subscribe New

- 104. Which one of the following is a global biodiversity hotspot in India? [CDS 2001]
 - (a) Western Ghats
 - (b) Western Himalayas
 - (c) Eastern Ghats
 - Northern Himalayas (d)

Ans: (a)

- 105. Which one among the following types of forests exhibits highest bio-diversity? [Asstt Comm 2001]
 - (a) Dry deciduous forest
 - (b) Tropical rain forest
 - Moist deciduous forest (c)
 - Mangrove forest (d)

Ans: (b)

- 106. 1. The Shivaliks have tropical moist deciduous flora.
 - 2. The Bundelkhand plateau has thorn and scrub forest type of vegetation.

Which of the statements given above is/are correct? [Asstt Comm2008]

- 1 only (a)
- (b) 2 only
- (c) Both 1 and 2
- Neither 1 nor 2 (d)

Ans: (c)

- 107. Among the following places, which one receives comparatively lowest average monsoon rainfall from June to September? [Asstt Comm 2008]
 - (a) Eastern Uttar Pradesh
 - (b) Southern West Bengal
 - (c) Punjab
 - Western Uttar Pradesh (d)

Ans: (d)

108. At which one of the following places is the monkey called Lion-tailed macaque naturally found? [Asstt Comm 2008]

- (a) Shivaliks
- (b) Pachmarhi
- (c) Nallamalai hills
- (d) Nilgiris

Ans: (d)

109. Consider the following statements:



- 1. In India, Red Panda is naturally found in the Western Himalayas only.
- 2. In India, Slow Loris lives in the dense forests of the North East.

Which of the statements given above is/are correct? [IAS 2007]

- (a) 1 only
- (b) 2 only
- (c) Both 1 and 2
- (d) Neither 1 nor 2

Ans: (b)

110. Consider the following statements:

- 1. In the wet temperate forests at above 1500 m on the Nilgiris and Anaimalais, the Magnolias and Rhododendrons are commonly found.
- 2. Tropical dry evergreen forests are mostly found in Andhra Pradesh, Chhattisgarh and Orissa.

Which of the statements given above is/are correct? [IAS 2007]

- (a) 1 only
- (b) 2 only
- (c) Both 1 and 2
- (d) Neither 1 nor 2

Ans: (a)

- 111. Taking into account the amount of rainfall occurring from June to September, which one of the following is the correct order of cities in terms of rainfall? [IAS 2007]
 - (a) Kolkata > Ahmedabad > Allahabad
 - (b) Kolkata > Allahabad > Ahmedabad
 - (c) Allahabad > Kolkata > Ahmedabad
 - (d) Ahmedabad > Kolkata > Allahabad

Ans: (b)

- 112. Which type of climate(s) prevail(s) in the long corridor (Leeward side) of the Western Ghats and the Nilgiri Hills? [IAS 2007]
 - (a) Tropical wet and dry climate
 - (b) Tropical wet and dry with winter rain
 - (c) Tropical semi-arid steppe

Subtropical monsoon rainforest (d)

Ans: (c)

113. Consider the following statement and identify with the help of the code the tree with which the statement is related to?

The branches of this tree root themselves like new trees over a large area. The roots then give



rise to more trunks and branches. Because of this characteristic and its longevity, this tree is considered immortal and is an integral part of the myths and. legends of India. [CDS 2009]

- (a) Banyan
- (b) Neem
- (c) Tamarind (lmli)
- (d) Peepal

Ans: (a)

114. Arrange the following States on the basis of ascending dates of the onset of monsoon: [NDA 2010]

- 1. Uttar Pradesh
- 2. Kerala
- 3. West Bengal
- 4. Rajasthan
 - (a) 2-3-1-4
 - (b) 3-2-1-4
 - (c) 3-1-2-4
 - (d) 1-2-3-4

Package 2

Package:

Ans: (b)

115. Among the following regions of India, which one receives comparatively least amount of annual rainfall? [IAS 2009]

- (a) An 80 km wide coastal belt from Nellore to Point Calimere
- (b) The middle and lower Asom valley
- (c) North-eastern Rajasthan
- (d) The coastal plains of Gujarat south of Narmada

Ans: (c)

116. Among the following states, in which one is the percentage of forest area to total geographical area the highest? [IAS 2009]

- (a) Arunachal Pradesh
- (b) Himachal Pradesh
- (c) Sikkim
- (d) Uttarakhand

Ans: (a)

176 FREE ONLINE COACHING CLICK HERE AND FREE STUDY NOTES

117. Consider the following pairs:

Tree: Location of its natural habitat

- 1. Rosewood: Slopes of Western Ghats of Karnataka and Kerala
- 2. Spruce: Western Himalayas at elevations from 2100 m to 3600 m
- 3. Walnut: Lower elevations on Eastern Himalayas



Gillz mentor e-learning BEST PREPARATION WITH US



CLICK HERE TO GET PSPCL MOCK TEST

HURRY UP!

Park and 1

Package 3

299

CITED DOUBLE LABOR TOOL

Accessors Services PERI

Votable 17 builties

Subscribe Now

499

All Pringaly covid 1 years

no che sveneta ne al Tresit.

Access Senior E. Leonies & P.D.

Malulity Shiparttee

Subjection Blow

599

All Danjah Gold Tscan

100074 D310000 19294

Effect Topic write

transport of the Contract of t

Calculate 12 Charles

subscribe New

Which of the pair(s) given above is/are correctly matched? [IAS 2009]

- (a) A only
- (b) A and B
- (c) Band C
- (d) A, B and C

Ans: (b)

118. Consider the following statements:

- 1. Biodiversity hots pots are located only in tropical regions.
- 2. India has four biodiversity hots pots, i.e., Eastern Himalayas, Western Himalayas, Western Ghats and Andaman and Nicobar Islands.

Which of the statements given above is/are correct? [IAS 2010]

- (a) 1 only
- (b) 2 only
- (c) Both 1 and 2
- (d) Neither 1 nor 2

Ans: (d)

119. The western coast of India receive very high rainfall in summer mainly due to [NDA 2011]

- (a) Tropical location
- (b) Nearness to sea
- (c) Western Ghats
- (d) Himalayas

Ans: (c) Subscribe New

120. In India the State with the largest area under very dense forests is [UP PCS 2011]

- (a) Arunachal Pradesh
- (b) Madhya Pradesh
- (c) Maharashtra
- (d) Orissa

Ans: (a)

121. Which of the following statements regarding red soils of India is/are correct?

- 1. The colour of the soil is-red due to ferric oxide content.
- 2. Red soils are rich in lime, humous and potash.
- 3. They are porous and have friable structure.

Select the correct answer using the code given below: [(OS2011]

- (a) 1 only
- (b) 1 and 3 only



Gillz mentor e-learning BEST PREPARATION WITH US



CLICK HERE TO GET PSPCL MOCK TEST

HURRY UP!

Package 1

ackage 3

299

emity restrict three treet

CONTRACTOR CONTRACTOR

Section 5 Section City

Voluntey Tribunities

Salba ariba Mau

499

All Dirigids cover 1 years

.....

access Senting E. Liounes a PEU

Valuative Streetles.

Title costs a second

599

Att Dangun casar Tsan

SEEDS DECKE RESE

Section 10 In Contract

Mahatity 12 Character

a ba called Name

- (c) 2 and 3 only
- 1, 2 and 3 (d)

Ans: (b)

122. Which one of the following is not a site for 'in-situ' method of conservation of flora? [CSAT 2011]

- (a) Biosphere Reserve
- (b) Botanical Garden
- (c) National Park
- Wildlife Sanctuary (d)

Ans: (b)

BEST PREPARATION WITH US

- 123. The Himalayan Range is very rich in species diversity. Which one among the following is the most appropriate reason -for this phenomenon? [CSAT 2011]
 - (a) It has a high rainfall that supports luxuriant vegetative growth
 - (b) It is a confluence of different bio-geographical zones
 - (c) Exotic and invasive species have not been introduced in this region
 - (d) It has less human interference

Ans: (b)

124. Which city has the longest day in the month of June?

- (a) Delhi
- (b) Kolkata
- (c) Chennai
- (d) Bangalore

Ans: (b)

- 125. In May-June each year, the monsoon winds approach the southern tip of India from: [IFS 1990]
 - (a) northly direction
 - (b) north-easterly direction
 - (c) north-westerly direction
 - south-westerly direction

Ans: (d)

126. The rains along the western coast of India are:

- (a) cyclonic
- (b) convectional
- (c) orographic
- (d) monsoonal

Ans: (c)

127. The driest place in India is: [NDA 2003]



- (a) Leh
- (b) Barmer
- (c) Jaisalmer
- (d) Bikaner

Ans: (a)

128. Indian monsoon is marked by seasonal shift caused by: [Teachers' Exam 1994]

- (a) differential heating of land and sea
- (b) cold winds of Central Asia
- (c) great uniformity of temperature
- (d) None of these

Ans: (a)





129. Rainfall in India is not associated with:

- (a) orography
- (b) convection
- (c) cyclones
- (d) anticyclones

Parks and 2

Package 3

Ans: (d)

130. Which of the following statements is not true?

- (a) The intensity of monsoons is determined by tropical depressions
- (b) Tamil Nadu receives rainfall from north-east monsoon
- (c) Andhra Pradesh is not much affected by retreating south-west monsoon
- (d) All are correct

Ans: (d)

Subscribe Now

Subscribe Now

Indian Agriculture

and Animal Husbandry

- 1. Which one of the following statements in not correct? [CDS 2003]
 - (a) India is the highest oil-seeds and vegetable oil producing country in the world
 - (b) India is the second largest exporter of jute goods in the world



- India is the largest producer of silk in world (c)
- India is the second largest producer of three-wheeler motor vehicles in the world (d)

Ans: (c)

2. **Consider the following statements:**

- India is the original home of the cotton plant. 1.
- India is the first country in the world to develop hybrid cotton variety leading to increased production.

Which of these statements is/are correct? [IAS 2003]

- Only 1 (a)
- (b)
- Both 1 and 2 (c)
- Neither 1 nor 2 (d)

Ans: (c)

Consider the following statements:

- India ranks first in the world in fruit production.
- India ranks second in the world in the export of tobacco.

Which of these statements is/are correct? [IAS 2003]

- (a) Only 1
- (b) Only 2
- (c) Both 1 and 2
- (d) Neither 1 nor 2

Ans: (c)

Murrah is a breed of: 3.

- (a) pig
- (b) buffalo
- (c) sheep
- goat (d)

Ans: (b)

Match the following:

Animal Largest number

- A. Cattle 1. Punjab
- B. Goats 2. Uttar Pradesh
- C. Sheep 3. Andhra Pradesh
- D. Buffaloes 4. Rajasthan



Gillz mentor e-learning BEST PREPARATION WITH US



CLICK HERE TO GET PSPCL MOCK TEST

HURRY UP!

Park and 1

Package 2

ackage 3

299

CINIQUESTICAL CARROL TOOLS

....

Secretary September 1980

Votette Tribuiltie

Subscribe Now

499

All Dringag Covil Twansa

200000 DAGGER 19240

TOOL Services I have

Access terms I bronks a IIII

Valuation 317 Families.

Subscribe Now

599

All Danguts Good. Exam

DEGO: Topic Write

Access All I books - Dist

Calculate 12 Charles

subscribe New

В \mathbf{C} Α D (a) 2 3 1 (b) 1 2 3 4 (c) 1 (d) 3 1

Ans: (c)

- Which one of the following is the correct sequence of crop rotation with a view to increasing soil fertility? e-learning
 - Wheat, Potato, Barley, Pea (a)
 - Potato, Wheat, Pea, Barley (b)
 - Barley, Pea, Wheat, Potato (c)
 - (d) Pea, Barley, Wheat, Potato

Ans: (c)

- The three major cereals in India under high yielding varieties in declining order are:
 - (a) wheat, paddy and coarse cereals
 - barley, wheat and coarse cereals (b)
 - (c) paddy, wheat and coarse cereals
 - coarse cereals, paddy and wheat

Ans: (c)

Match the following:

Chief Producer Crops

- A. Barley 1. Karnataka
- B. Groundnut 2. Uttar Pradesh
- C. Ragi 3. Gujarat
- D. Rice 4. West Bengal
 - Α B \mathbf{C} D
 - (a) 1 2 4 (b) 2 4

- (c) 4
- 3
- 2
- 1 1

- (d) 3
- 4
- 2

•

Ans: (b)

- 9. Match the following:
- **Crops**

Annual Rainfall

- A. Rice
- 1. 100 to 150 cm



Gillz mentor e-learning BEST PREPARATION WITH US



CLICK HERE TO GET PSPCL MOCK TEST

HURRY UP!

Parkano 1

ackage 3

299

Child Dorbert Chiefe Look

50 Section Test

Access to the PER

Votette Tribuiltie

To the or the Water

499

All Dringely Covel Twenty

....

Access Samme E. Loones a PEU

Valuation 311 builties.

Subjection Brown

599

All Danjah raish Tsah

SERVE TREESES FRANCE

1100x Topin were

Access All E. Dondon - P197

Saliently 12 Characters

subscribe New

- B. Wheat
- 2. 50 to 75 cm
- C. Ragi
- 3. 40 to 50 cm
- D. Bajra
- 4. 50 to 100 cm
- Α
- В
- \mathbf{C}
- D

3

1

(a) 1

(b)

- 2
- 4
- 3
- 2

- (c) 3 (d) 2
- 2 1

Ans: (a)

BEST PREPARATION WITH US

10. Match the following [IAS 1997]

Crops Geographical conditions

- A. Barley
- 1. Hot and dry climate with poor soil
- B. Rice
- 2. Cool climate with poorer soil
- C. Millets
- 3. Warm and Moist climate with high altitude
- D. Tea
- 4. Hot and Moist climate with rich soil
- A
- В
- \mathbf{C}
- D

- (a) 2
- 4
- 1

1

3

(b) 3

- 2

- (c) 2
- 3

(d) 3

- 4
 - Subscri

Ans: (a)

11. Match the following: [IAS 1999]

A. Cotton

1. Rainfall 1000-1500 mm; Temperature 40°-60°C

B. Flax

- 2. Rainfall 1500-2000 mm; Temperature 25°-35°C
- C. Sugarbeet

3. Rainfall 600-S00 mm; Temperature 5°-18°C

D. Jute

4. Rainfall 500-1000 mm; Temperature 18°-22°C

5. Rainfall 500-600 mm; Temperature 18°-22°C

A B C D

(a) 1 3 4 2

(b) 2 3 5 4 (c) 4 5 2 1

(d) 4 3 5 2



Gillz mentor e-learning BEST PREPARATION WITH US



CLICK HERE TO GET PSPCL MOCK TEST

HURRY UP!

Sar karas I

ackage 3

299

Child better Chieff foot

Access of the control of the

Materials Transition

Subscribe Now

499

All Dringage convl. I warned

SOMEON BANKS DESIGN

DOCK SHOULD BE THESE

terres terme I bronte e Itali

Valuation Strengths.

Subscribe Brown

599

All Danjah Gost Tsam

Access All I books - Day

Valuative 12 Characters

subscribe New

Ans: (d)

12. Which one of the following Indian States is the largest producer of natural rubber? [NDA 2004]

- (a) Tamil Nadu
- (b) Assam
- (c) Kerala
- (d) Andhra Pradesh

Ans: (b)

13. Which one of the following statements correctly defines the term transhumance? [NDA 1991]

- (a) Economy that solely depends upon animals
- (b) Farming in which' only one crop is cultivated by clearinghill slopes
- (c) Practice of growing crops on higher hill slopes in summer and foothills in winter
- (d) Seasonal migration of people with their animals up and down the mountains

Ans: (d)

14. Golden Fibre refers to [CDS 2009]

- (a) Hemp
- (b) Cotton
- (c) Jute
- (d) Nylon

Ans: (c)

15. Sucrose content in sugarcane decreases: [IAS 1993]

- (a) if frost occurs during the process of ripening
- (b) if high rainfall occurs during the period of growth of the plant
- (c) if there is high temperature during the time of ripening
- (d) if there is fluctuation in temperature during the period of growth of the plant

Ans: (b)

16. The important feature of shifting cultivation is : [Excise & I. Tax 1993]

- (a) cultivation by transplantation
- (b) cultivation of Leguminous crops
- (c) change of cultivation site

(d) rotating of crops

Ans: (c)

- 17. Fertility of soil can be improved by : [IAS 1989]
 - (a) adding living earthworms
 - (b) adding dead earthworms
 - (c) removing dead earthworms



Gillz mentor e-learning BEST PREPARATION WITH US



CLICK HERE TO GET PSPCL MOCK TEST

HURRY UP!

Parkage 1

Package 3

299

CIMITY DOSERT I ARREST TOOLS

Accessors to a series (FILE)

Waterleton Titlemattes

Subscribe Man

499

All Dangage cover 1 scarce

Access some E. books a PER

Walnutty STEmpter

Subject to a second

599

All Dangah Gasar Tsan

.....

THOSE ECONOMISSION

Access All E. Dondon - PAR

Calculate 12 Characters

subscribe New

(d) removing living earthworms and adding dead earthworms

Ans: (a)

18. Extensive subsistence agriculture is ; [Stenograpers' Exam 1990]

- (a) farming on the slopes of Western Ghats
- (b) farming in the thickly populated areas
- (c) farming in the thinly populated areas
- (d) farming in the forests of equatorial region

Ans: (c)

19. What is multiple cropping?

- (a) When seeds are sown on a piece of land and then seedings are transplanted in different fields
- (b) Dividing a field in two or more parts and then sowing different crops in each part
- (c) Raising in succession only one type of crop in the same piece of land
- (d) Raising two or more crops in succession in a year on the same land

Ans: (b)

20. What type of farming is practised in the densely populated regions of the world?

- (a) Commercial farming
- (b) Extensive farming
- (c) Intensive farming
- (d) Plantation farming

Ans: (c)

21. Crop rotation refers to:

- (a) method of farming without irrigation in an area of limited rainfall
- (b) farming done on the same land by different people turn-wise
- (c) growing same crop in alternate years
- (d) growing different crops in succession

Ans: (d)

22. Mixed farming means: [IAS 2003]

- (a) growing two crops at the same time
- (b) growing different crops in succession
- (c) producing crops

using mixture of manures and fertilizer (d)

Ans: (a)

- 23. In the coastal lowland of Kerala two crops of rice is grown per year because of: [IAS 2003]
 - high temperature in winter 1.
 - adequate rain throughout the year



- 3. adequate irrigation facility
- 4. presence of water retentive clayey loam soil
- (a) Only 1
- (b) 2 and 3
- (c) 1 and 2
- (d) 1, 3, and 4

Ans: (c)

- 24. Which one of the following regions experiences three cropping season for rice in India (Rice Bowl of India)? [IAS 2003]
 - (a) Krishna-Godavari delta

 - (c) Coastal Kerala
 - (d) Littoral Tamil Nadu

Ans: (b)

25. Match the following: [IAS 2004]

25. Watch the follows	ilg. [IAD 2007]	
Shifting Cultivation	State Package 2	
A. Jhum	1. Kerala	599
B. Podu	2. Madhya Pradesh	
C. Beera	3. Andhra Pradesh	
D. D.	A A	
D. Ponam	4. Assam	

A	В	C	D
(a) 4	3	2	Subscribe Now
(b) 2	1	4	3
(c) 4	1	2	3
(d) 2	3	4	1

Ans: (a)

- 26. Consider the following crops:
 - 1. Cotton
 - 2. Groundnut

- 3. Maize
- Mustard 4.

Which of the above are the Kharif crops? [IAS 2004]

- 1 and 2 (a)
- 1, 2 and 3 (b)
- 3 and 4 (c)



Gillz mentor e-learning PREPARATION WITH



499

JOIN ON	LINE MOCK TES	ST SERIES	
(d)	1, 2, 3, and 4		
Ans: (b)			
27. In	which month are the kl	narif crops sown?	
(a)	April	•	
(b)	June		
(c)	September		
(d)	November		
Ans: (b)	Cille ma	whom a learn	in a
28 Wł	nich of the following is 1	not a rahi cron?	ning
(a)		EPARATION WITH	He
(b)	Maize	PARALION WITH	03
(c)	Mustard		
(d)	Grain		
Ans: (b)			
29. WI	nich one of the following	g groups of crops is grown in Inc	dia during the Rabiseason?
[C]	PO AC 2003]		
(a)	Wheat, barley, gram.	499	599
(b)	Rice, maize, wheat		
(c)	Barley, maize, rice	STREET RESIDENCE	
(d)	Millet, gram, rice		
Ang. (a)			
Ans: (a)			
30. Wh	hich of the following cro	ops is grown in India mainly by d	lry farming?
(a)	Millet	Subscribe Now	
(b)	Tobacco		
(c)	Maize		
(d)	Groundnut		
Ans: (a)			
31. Ma	ntch the following:		

A. Largest irrigated 196 FREE ONLINE COACHING CLICK HERE AND FREE STUDY NOTES

1. Tamil Nadu

States

Area

- B. Largest tank irrigated
- 2. Punjab
- C. Largest well irrigation
- 3. Gujarat
- D. Largest net canal irrigated
- 4. Jammu & Kashmir

- A
- В
- C
- D



Gillz mentor e-learning BEST PREPARATION WITH US



CLICK HERE TO GET PSPCL MOCK TEST

HURRY UP!

Parkage 1

Package 2

ackage 3

299

ening restrict these treat

December 1680

THE SECTION OF THE PERSON

97 -0725 - 0707 - 045

Subscribe Man

499

All Dringag Covil Twansa

200000 DAGGER 19240

TOOL Services I have

Access territor II bronnes e III.II

Valuation Strengths.

Subjection Brown

599

All Danguit Court Toca

Access ART Burds - Day

Scholing 12 Charles

subscribe New

- (a)

- 4

- (b) 1 (c)
- 3
- 3
- 4 1

- 3 (d)
- 2
- 1
- 4

Ans: (a)

32. Which of the following is/are correct about shifting cultivation?

- It involves no ploughing
- 2. It is slash and burn agriculture
- 3. It involves crop rotation
- 4. It is combined with transhumance
- (a) I, II, III and IV
- (b) II, III and IV
- (c) II and III
- (d) I and II



Ans: (d)

33. Which of the following is the major silk producing state in India?

- (a) Karnataka
- (b) Andhra Pradesh
- (c) Assam
- (d) Bihar

Ans: (a)

34. Among the following crops which one occupies the largest area in India? [CDS 2002]

- (a) Groundnut
- (b) Mustard
- Rapeseed (c)
- Sugarcane (d)

Ans: (d)

35. Which one of the following States is the largest producer of black pepper in India? [CDS 2009]

- (b) Kerala
- (c) Karnataka

(d) Andhra Pradesh

Ans: (b)

- 36. The following are the major oilseeds produced in India: [IAS 1997]
 - 1. Sesamum
 - 2. Mustard
 - 3. Groundnut



Gillz mentor e-learning BEST PREPARATION WITH US



CLICK HERE TO GET PSPCL MOCK TEST

HURRY UP!

Package 1

499

ening respect to hook from

discrete the Best

50 Section Lest.

97 -025 0000 90

Subscribe Now

Alt Daniglay Casel Twan

Street Lance rest

DOCK SHOULD BE THESE

Access teams I become a file.

Valuation 311 Faulties

Subscribe How

599

All Dargati Gold Tscam

1000 Topo week

Access All E. Dondor - PDF

ability 12 charter

subscribe New

4. Soyabean

Which one of the following is the correct sequence of the descending order of the quantity of their production?

- (a) 1, 2, 3, 4
- (b) 3, 2, 4, 1
- (c) 2, 4, 3, 1
- (d) 3, 4, 2, 1

Ans: (b)

37. Match the following: [IAS 2003]

A. Coffee

- 1. Anaimalai Hills
- B. Alphanso Mango
- 2. Kozhikode

C. Tea

- 3. Nilgiri Hills
- D. Cinchona

4. Ratnagiri

	A	1	
,			

- (a) 2 3
- 499
- (b) 1 2
- $\frac{1}{3}$
- (c) 4 1
- 2 3
- $(d) \sim 2$

rootson rest

Ans: (d)

38. Where is pearl fishing well developed in India?

- (a) Off the Bengal coast
- (b) Off Kerala coast
- (c) Off the coast at Rameshwaram
- (d) Nowhere

Ans: (c)

39. The most important item of export among marine products from India is :

- (a) crabs
- (b) lobsters
- (c) shrimp
- (d) none of these

Ans: (c)

40. Which of the following items and leading producer is not correctly matched?

- (a) Red chillies Andhra Pradesh
- (b) Saffron Jammu & Kashmir
- (c) Ginger Sikkim
- (d) Natural rubber- Kerala

Ans: (c)

BEST PREPARATION WITH US



- (a) Ratnagiri
- (b) Banaras
- (c) Malda
- (d) Vijayawada

Package 2

Package :

Ans: (a)

42. Which amidst the following States does not cultivate wheat? [SSC Graduate 2003]

- (a) Karnataka
- (b) Maharashtra
- (c) West Bengal
- (d) Tamil Nadu

Ans: (d)

Subscribe Now

Subscribe New

43. Which one among the following is not a reason for practising tank irrigation in the Peninsular India? [NDA 2011]

- (a) The undulating relief and hard rocks
- (b) little percolation of rain water due to impervious rock structure
- (c) Most of the rivers of Peninsular India are perennial
- (d) There are many streams which become torrential during rainy season

Ans: (c)

44. The odd product out of the following is [RAS 2010]

201 FREE ONLINE COACHING CLICK HERE AND FREE STUDY NOTES

- Sesame (a)
- Groundnut (b)
- Caster seed (c)
- (d) Mustard

Ans: (c)

45. The approximate representation of land use classification in India is [IAS 2010]



- (a) net area sown 25%; forests 33%; other areas 42%
- (b) net area sown 58%; forests 17%; other areas 25%
- (c) net area sown 43%; forests 29%; other areas 28%
- (d) net area sown 47%; forests 23%; other areas 30%

Ans: (d)

- 46. In India, during the last decade, the total cultivated land for which one of the following crops has remained more or less stagnant? [IAS 2010]
 - (a) Rice

 - (c) Pulses
 - (d) Sugarcane



Ans: (c)

- 47. Following are the characteristics of an area in India: [IAS 2010]
 - 1. Hot and humid climate
 - 2. Annual rainfall 200 cm
 - 3. Hill slopes up to an altitude of 1100 metres
 - 4. Annual range of temperature 15 degree C to 30 degree C

Which one among the following crops are you most likely to find in the area described above?

- (a) Mustard
- (b) Cotton
- (c) Pepper
- (d) Virginia tobacco

Ans: (c)

48. Which of the following crops are grown mainly in the irrigated areas during Zaid? [UP PCS 2011]

- (a) Arhar and Gram
- (b) Moong and Urad
- (c) Riceand Millets
- (d) Maize and Groundnut

Ans: (b)

49. In which of the following crops Uttar Pradesh is not the largest producer in India? [UP

203 FREE ONLINE COACHING CLICK HERE AND FREE STUDY NOTES

PCS 2011]

- (a) Potato
- Rice (b)
- (c) Sugarcane
- Wheat (d)

Ans: (b)



Gillz mentor e-learning PREPARATION WITH



499

- 50. Which one among the following is not a plantation crop? [Asstt Commdt 2011]
 - (a) Coffee
 - (b) Sugarcane
 - (c) Wheat
 - (d) Rubber

Ans: (d)

- 51. The lower Gangetic plain is characterized by humid climate with high temperature throughout the year. Which one among the following pairs of crops is most suitable for this region? [CSAT 2011]
 - (a) Paddy and Cottort
 - (b) Wheat and Jute
 - (c) Paddy and Jute
 - (d) Wheat and Cotton

Ans: (c)

- 52. Salinization occurs when the irrigation water accumulated in the soil evaporates, leaving behind salts and minerals. What are the effects of salinization on the irrigated land? [CSAT 2011]
 - (a) It greatly increases the crop production
 - (b) It makes some soils impermeable
 - (c) It raises the water table
 - (d) It fills the air spaces in the soil with water

Ans: (b)

- 53. Among the following States, which one has the most suitable climatic conditions for the cultivation of a large variety of orchids with minimum cost of production, and can develop an export oriented industry in this field? [CSAT 2011]
 - (a) Andhra Pradesh
 - (b) Arunachal Pradesh
 - (c) Madhya Pradesh
 - (d) Uttar Pradesh

Ans: (b)

- 54. Which of the following is a cash crop? [CPO AC 2003]
 - (a) Wheat

- Millets (b)
- (c) Rice
- Rubber (d)

Ans: (d)

- 55. Which of the following soil is most suited for tea plantation? [UP PCS 2002]
 - (a) acidic



Gillz mentor e-learning PREPARATION WITH



499

- (b) alkaline
- (c) alluvial
- (d) regur

Ans: (a)

56. Consider the following statements:

- 1. Chikmagalur is well-known for sugar production.
- 2. Mandya is well-known as a coffee-producing region.

Which of the statements given above is/are correct? [IAS 2008]

- (a) 1 only
- (b) 2 only EST PREPARATION WITH US
- (c) Both 1 and 2
- (d) Neither 1 nor 2

Ans: (d)

57. The leading states in the production of cotton in India are: [NDA 2003]

- (a) Maharashtra and Guja<mark>rat</mark>
- (b) Gujarat and Andhra Pradesh
- (c) Maharashtra and Punjab
- (d) Gujarat and Punjab

Ans: (a)

58. Consider the following statements:

- 1. In India, groundnut crop is raised mostly during the Khartf season under rainfed conditions.
- 2. In India, tobacco is cultivated only in black cotton soils.

Which of the statements given above is/are correct? [IAS 2007]

- (a) 1 only
- (b) 2 only
- (c) Both 1 and 2
- (d) Neither 1 nor 2

Ans: (a)

59. Which State has the largest number of sugar mills?

- (a) Punjab
- Haryana (b)
- Tamil Nadu (c)
- (d) Uttar Pradesh

Ans: (d)

60. Which one among the following pairs of States is the leading producer of tobacco in



India? [IAS 2007]

- (a) Andhra Pradesh and Gujarat
- (b) Karnataka and Madhya Pradesh
- (c) Maharashtra and Chhattisgarh
- (d) Uttar Pradesh and Rajasthan

Ans: (a)

61. Match the following:

Public Sector Undertaking Location

- A. Fertilizer Corporation of India
- 1. Pimpri
- B. Hindustan Antibiotics Ltd.
- 2. Sindri
- C. Indian Rare Earths Ltd.
- 3. Nepanagar
- D. National Newsprint Ltd.
- 4. Alwaye

- A B
- C
- (a) 2 1
- (b) 1 2
- •
- (c) 4

4

- (c) 4
- Alt I

(d) 3

2

Ans: (a)

Access Sention Level

62. Match the following:

- A. Central Building Research Institute
- 1. Chennai
- B. Central Road Research Institute
- 2. Roorkee
- C. Central Drug Research Institute
- 3. Lucknow
- D. Central Leather Research Institute
- 4. New Delhi

- A
- В
- C

- (a) 1
- 2
- 3

- (b) 2
- 4
- 3
 - .
- (c) 4
- 2
- 1

D

5

- (d) 5 1 3 4
- Ans: (b)

Which of the following is/are correct?

- Broad guage railway engines- Varanasi 1.
- Electric locomotives Bhopal
- Integral Coach Factory Kolkata 3.



Gillz mentor e-learning PREPARATION WITH



1499

- (a) 1
- 2 (b)
- 3 (c)
- 1, 2 and 3 (d)

Ans: (d)

64. Diesel locomotives are manufactured at :

- Kapurthala (a)
- (b) Perambur
- Varanasi mentor e-learning (c)
- Jamshedpur (d)

Ans: (c)



65. Match the following: [CDS 1999]

Atomic Power Stations

States

A. Kakrapara

1. Rajashthan

B. Narora

2. Gujarat

C. Kalpakkam

3. Tamil Nadu

D. Tarapur

4. Maharashtra

5. Uttar Pradesh

- Valuativ 3 Familie
- (a) 1

 \mathbf{C}

(b) 5

- 2 (c) 5

(d) 1 5

Ans: (c)

Which of the following are true with regard to coal in India?

- Coal is found in sedimentary rocks
- The best quality of coal is lignite
- 3. The largest and oldest coalfied in india is known as the ruhr of india
- The Damodar river valley is popularly known as the 'Ruhr of India'

211 FREE ONLINE COACHING CLICK HERE AND FREE STUDY NOTES

JO<u>IN ONLINE MOCK TEST SERIES</u>

- (a) I and IV
- (b) I, II and III
- (c) I, II and IV
- (d) II, III and IV

Ans: (c)



Gillz mentor e-learning BEST PREPARATION WITH US



CLICK HERE TO GET PSPCL MOCK TEST

HURRY UP!

Parkage 1

299

Child together track their

50 Section Test

Sections Service PRO

499

All Dungaly covil 1 years

.....

Access temper E. Leonies e. P.D.C.

Valuation 311 Faulties

Subjection Brown

Package 3

599

and owner bear

Street Southern 1984

THE STATE OF STREET

The second secon

Saludity 12 character

subscribe New

67. Match the following: [CDS 2004]

- A. Koradi 1. Manipur
- 2. Karnataka B. Kalinadi
- 3. Maharashtra C. Loktak
 - C Α B
 - (a)

 - mentor e-learning (c)
 - BEST PREPARATION 3 (d)



Ans: (c)

68. Match the following: [IAS 2004]

Sources Energy Place

- 1. Khambhat A. Geothermal
- B. Wind 2. Manikaran
- C. Wave 3. Bhavnagar
- 4. Vijinijham D. Tidal
 - \mathbf{C} Α В D
 - 1 (a)
 - 2 3 (b)
 - (c) 3 2 (d) 4

Ans: (d)

69. Match the following: [IAS 1999]

- A. Pearl fishing 1. Pune
- B. Automobiles 2. Tuticorin
- C. Ship building 3. Pinjore

D. Engineering goods

1

4. Marmagao

A

B

 \mathbf{C}

(a) 2

(c)

(d)

1

1

(b) 2 1

2

4 3

4

D

3

Gillz mentor e-learning PREPARATION WI



499

Ans: (a)

70. Which of the following is not a plantation crop?

- (a) Coffee
- (b) Rubber
- (c) Sugarcane
- (d) Tea

Ans: (c)



Gillz mentor e-learning BEST PREPARATION WITH US



CLICK HERE TO GET PSPCL MOCK TEST

Indian Minerals and Industries

Package 3

299

. The Himalayan region is poor in mineral resources because: [IAS 2004]

- (a) it is made of crystalline rocks
- (b) the displacement of rock strata has disturbed the arrangement of rock and made it complex
- (c) the climatic conditions are not suitable for exploitation of minerals
- (d) the terrain makes exploitation of minerals difficult and very costly due to transport difficulties

Ans: (b)

2. Which of the following is false?

- (a) Mica is usually found in metamorphic and igneous rocks
- (b) Aluminium has the advantage over iron as it is resistant to corrosion
- (c) line is mostly used in galvanising iron and steel goods
- (d) Manganese is largely used in making fertilizers

Ans: (d)

Match the following: **3.**

Place Power Project

- A. Kalpakkam 1. Thermal power project
- B. Kolkata 2. Nuclear power project



Gillz mentor e-learning PREPARATION WI



1499

C. Koyna

- 3. Tidal power project
- D. Bhavnagar
- 4. Hydro power project

- A
- В
- C
- D

- (a) 1
- 3
- 2 4

- (b) 2
- *J*
- 1
- 1

- (d) 2
- 3
- 1

Ans: (c)

Gillz mentor e-learning

4. Match the following:

Industrial Activity

Industrial Centre

A. Textile

- 1. Ludhiana
- B. Iron and Steel
- 2. Sindri

C. Fertilizer

3. Rourkela

D. Chemical

- 4. Baroda
- 5. Pune
- (0):569
- В
- C
- D

- (a) 4
- 5
- 2
- Acres

- (b) 1
- .3
- 2
- 4 1

- (c) 5
- 3

(d) 3

- 4
- 5 Subscribe

Ans: (b)

5. Match the following:

Thermal

- **Project**
- A. Dhuvaran

1. Uttaranchal

- B. Kathagudam
- 2. Andhra Pradesh
- C. Neyveli

3. Tamil Nadu

D. Obra

4. Gujarat

A

В

 \mathbf{C}

D

(a) 4

3

1

(b) 3

1

(c) (d)

4



Gillz mentor e-learning PREPARATION WITH



Ans: (d)

6. Which shipyard is known for the manufacture of bargets, coasters arid dredgers?

- (a) Hindustan Shipyard
- (b) Mazgaon Shipyard
- (c) Garden Reach Shipyard
- (d) Cochin Shipyard

Ans: (c)

7. Farakka Barrage was commissioned to : [CPO SI2002]

- (a) save Kolkata port
- (b) link North and South Bengal
- (c) supply drinking water to Kolkata
- (d) divert water to Bangladesh

Ans: (a)

8. Chhota Nagpur plateau is called the heart of industrial India because it is :

- (a) near to major iron and steel centres
- (b) a big link of roads and railways
- (c) rich in minerals and power fuels
- (d) very fertile for industrial crops

Ans: (c)

9. Which of the following are true with respect to Indian Railways?

- 1.... It is the largest public sector undertaking
- 2. Indian Railway network is the fourth largest in the world
- 3. Factories at Kapurthala and Perarnbur manufacture passenger coaches
- 4. The narrow guage lines are confined to the hilly areas only
- (a) I, II and III
- (b) I and II
- (c) II, III and IV
- (d) I, II, III and IV

Ans: (d)

10. Match the following:

Places

Industries

219 FREE ONLINE COACHING CLICK HERE AND FREE STUDY NOTES

- A. Nepanagar
- 1. HMT factory
- B. Rishikesh

2. Oil Refinery

C. Barauni

3. Newsprint

D. Pinjore

4. Antibiotic factory



Gillz mentor e-learning PREPARATION WI



A	В	C	D
(a) 1	2	3	4
(b) 3	4	2	1
(c) 2	3	1	4
(d) 4	1	2	3

Ans: (b)

11. Which of the following statement (s) regarding India's coal reserves is/are true?

- 1. Over 90 percent of total reserves are located in the valleys of Son, Damodar, Mahanadi and Godavari
 - 2. Indian coal reserves are characterised by low ash content and high calorific value
 - 3. India has limited prime coking reserves
 - (a) I only
 - (b) I and III
 - (c) II and III
 - (d) I, II and III

Ans: (c) Package 1

Package 2

Package 3

12. Match the following: [IAS 1998]

Minerals Mining area

- A: Graphite 1. Bellary
- B. Lead 2. Didwana
- C. Salt 3. Rampa
- D. Silver 4. Zawar

A	В	C	D
(a) 3	4	1	2
(b) 1	4	2	3
(c) 3	1	4	2
(d) 2	3	1	4

Ans: (b)

13. Which of the following is the oldest atomic power station?

- (a) Kalpakkam
- (b) Tarapur
- (c) Narora
- (d) Kota

Ans: (b)

14. Match the following: [SSC Graduate 2003]



River **Dam** A. Gandhi Sagar 1. Bhagirathi B. Jayakawadi 2. Krishna C. Nagarjuna 3. Godavari D. Tehri 4. Chambal В C D A (a) (d) Ans: (a) 15. Match the following: [NDA 2005] **City Industry** 1. Railway Engines A. Tirupur B. Udaipur 2. Textiles C. Rishikesh 3. Cement 4. Pharmaceuticals D. Varanasi \mathbf{C} A B 3 (a) 1 4 (b) 3 1 (d) 3 Ans: (c) Which one of the following pairs is not correctly matched? [NDA 2005] **16. Important Location (Industry / Mining)** State (a) Himgir : Uttar Pradesh

Koraput (b)

Palana (c)

Nellore (d)

: Orissa

: Rajasthan

: Andhra Pradesh

Ans: (a)

Which one of the following sequences of the oil refineries of India as they occur from **17.** south to north is correct? [CDS 2009]



- (a) Kochi Mangalore Mumbai Koyali
- (b) Koyali Mumbai Mangalore Kochi
- (c) Kochi Mumbai Mangalore Koyali
- (d) Mangalore Kochi Mumbai Koyali

Ans: (a)

18. Match the following: [CDS 2009]

Multipurpose River Project Hydel Power Station 1. Hirakud A. Rihand B. Gandak 2. Balmikinagar 3. Pipri C. Chambal 4. Kota D. Mahanadi Α B 2 (a) 3 (b) 1 (c) 3 4 (d)

Ans: (c)

- 19. Which one of the following States of India is the largest producer of lignite coal? [CDS 2009]
 - (a) Maharashtra
 - (b) Gujarat
 - (c) Madhya Pradesh
 - (d) Tamil Nadu

Ans: (d)

- 20. Which one of the following oil fields of India is the oldest and still producing oil? [CDS 2009]
 - (a) Bombay High
 - (b) Digboi
 - (c) Ankleshwar

Naharkatiya (d)

Ans: (b)

Which of the following pairs are correctly matched?

Irrigation Project State

1. Damanganga : Gujarat



Gillz mentor e-learning PREPARATION WIT



2	Girna	•	Maharashtra
∠.	Onna		wiana asmu a

3. Pamba : Kerala

Select the correct answer:

- (a) 1 and 2 only
- (b) 2 and 3 only
- (c) 1 and 3 only
- (d) 1, 2 and 3

Ans: (d) Gillz mentor e-learning

- 22. Which of the following minerals are found in a natural way in the State of Chh<mark>attis</mark>garh
 - 1. Bauxite
 - 2. Dolomite
 - 3. Iron ore
 - 4. Tin

Select the correct answer using the code given below: [IAS 2008]

- (a) 1, 2 and 3 only
- (b) 1 and 3 only
- (c) 2 and 4 only
- (d) 1, 2, 3 and 4

Ans: (d)

23. Where are Tapovan and Vishnugarh Hydroelectric Projects located? [IAS 2008]

- (a) Madhya Pradesh
- (b) Uttar Pradesh
- (c) Uttarakhand
- (d) Rajasthan

Ans: (c)

- 24. With which one of the following rivers is the Omkareshwar Project associated ? [IAS 2008]
 - (a) Chambal
 - (b) Narmada

- (c) Tapi
- Bhima (d)

Ans: (b)

- 25. In which one of the following States are Namchik-Namphuk Coalfields located? [IAS 2008]
 - (a) Arunachal Pradesh



Gillz mentor e-learning PREPARATION WIT



- (b) Meghalaya
- (c) Manipur
- (d) Mizoram

Ans: (a)

26. Consider the following statements:

- 1. Gondwana coal is a laminated, bituminous coal. .
- 2. Gondwana coal is completely free from moisture, sulphur and phosphorus.

Which of the statements given above is/are correct? [IAS 2008]

- (a) 1 only
- (b) 2 only = ST PREPARATION WITH US
- (c) Both 1 and 2
- (d) Neither 1 nor 2

Ans: (a)

27. Mahatma Gandhi Hydroelectric Project is on which river? [NDA 2008]

- (a) Godavari
- (b) Sharavati
- (c) Cauvery
- (d) Krishna

Ans: (b)

28. Match the following: [NDA 2008]

Coal fields of India State

- A. Jharia 1. Tamil Nadu
- B. Raniganj 2. Orissa
- C. Talcher 3. Jharkhand
- D. Korba 4. West Bengal
 - 5. Chhattisgarh
 - A B C D

(a) 3 (b) 2 5

5 1 4

3 (c) (d) 2 1

Ans: (a)

29. Match the following:



Gillz mentor e-learning PREPARATION WIT

4

5



Place Industry A. Muzaffarnagar 1. Cotton textiles B. Adoni 2. Sugar C. Ranchi 3. Sports goods D. Jalandhar 4. Engineering goods B A \mathbf{C} D II2 m4 nt3 r e-learning (b) BEAT PREPARATION WITH US Ans: (a) 30. Among the following States, which one has the highest amount of Nickel Ore resources? [Asstt Comm 2008] (a) Chhattisgarh Jharkhand (b) (c) Karnataka (d) Orissa Ans: (d) 31. Consider the following cities: 1. Bhatinda Jamnagar 3. Mangalore Which of the above has/have oil refineries? [Asstt Comm 2008] 1 and 2 (a) 3 only (b) (c) 2 and 3 1. 2 and 3 (d) Ans: (c) In which one of the following districts, have large reserves of diamond-bearing

kimberlite been discovered in the recent past? [IAS 2007]

- Hoshangabad (a)
- (b) Raipur
- (c) Sambalpur
- Warangal (d)

Ans: (b)



Gillz mentor e-learning PREPARATION WITH



33. Consider the following statements:

- Balaghat is known for its diamond mines.
- Majhgawan is known for its manganese deposits. 2.

Which of the statements given above is/are correct? [IAS 2007]

- 1 only (a)
- 2 only (b)
- (c) Both 1 and 2
- Neither 1 nor 2 (d)

Ans: (d)

illz mentor e-learning

34. Match the following: [IAS 2007]



Place Mineral

- 1. Chindwara A. Mica
- B. Diamond 2. Bellary
- C. Manganese 3. Panna

4. Hazaribagh

D. Copper A B

- 3 (a) 2
- (b) 2 (c)
- (d) 4

Ans: (c)

35. Match the following: [IAS 2007]

District Rich source of

- A. Almora 1. Gypsum
- B. Bikaner 2. Kyanite
- C. Singhbhum 3. Magnesite

В \mathbf{C} A

(a)	3	

1 2

(b) 3 (c)

1

(d) 1 3

Ans: (a)



Gillz mentor e-learning BEST PREPARATION WITH



- 36. Which of the following substances are found in the beach sands of many parts of Kerala?
 - 1. Ilmenite
 - 2. Zircon
 - 3. Silimanite
 - 4. Tungsten

Select the correct answer using the code given below: [IAS 2006]

- (a) 1, 2, 3 and 4
- (b) 1, 2 and 3
- (c) 3 and 4 only
- (d) 1 and 2 only PREPARATION WITH US



Ans: (b)

- 37. The Vindhyan system of rocks is important for the production of [CDS 2011]
 - (a) precious stones and building materials
 - (b) iron ore and manganese
 - (c) bauxite and mica
 - (d) copper and uranium

Ans: (a)

- 38. Which one among the following statements regarding India's coal is not correct? [CDS 2012]
 - (a) 98 percent of reserves of coal in India belongs to Gondwana period
 - (b) Unknown amount of coal lies buried under the Ganga alluvium and the Deccan Trap

mentor e-learning

- (c) Bituminous coal is found in both lower Gondwana rocks and in Tertiary rocks
- (d) Gondwana coal is mainly found in the river valleys of Damodar, Mahanadi and Godayari

Ans: (c)

- 39. In Jaitapur, which one of the following power plants is being set up? [Haryana Gr Bank PO 2011]
 - (1) Coal based
 - (2) Hydro-electric
 - (3) Gas based
 - (4) Nuclear based

(5) None of these

Ans: (4)

- 40. In which one of the following States, Mangla, Bhagyam and Aishwarya oil fields are located? [Haryana Gr Bank PO 2011]
 - Assam (1)
 - Gujarat (2)



Gillz mentor e-learning PREPARATION WITH



- (3) A.P.
- (4) Orissa
- (5) Rajasthan

Ans: (5)

41. Which one among the following is a correct sequence of production of coal in the Indian States in descending order? [NDA 2011]

- (a) Jharkhand Madhya Pradesh West Bengal Meghalaya
- (b) West Bengal Madhya Pradesh Jharkhand Meghalaya
- (c) Jharkhand West Bengal Meghalaya Madhya Pradesh
- (d) Madhya Pradesh Jharkhand West Bengal Meghalaya

BEST PREPARATION WI



Ans: (a)

42. Match the following: [NDA 2011]

Mineral	State		
A. Bauxite	1. Andhra Pi	radesh	
B. Mica	2. Orissa	Package 2	
C. Copper	3. Madhya P	radesh	599
D. Zinc	4 Raiasthan		
D. Zinc	4. Rajastian	STREET TANKS THAT	
$^{\circ}$ $^{\circ}$ $^{\circ}$	B C	Decision feet	
(a) 4		2.2	

(b) 2 (c) 4 1

3

4

(d) 2

1

4

Ans: (b)

43. Arrange the following oil refineries of India from west to east:

- 1. Koyali
- 2. Bongaigaon
- 3. Mathura
- 4. Haldia

Select the correct answer using the code given below: [CDS 2011]

- (a) 1, 2, 3, 4
- (b) 1, 3, 4, 2
- (c) 3, 1, 2, 4
- (d) 2, 4, 3, 1

Ans: (b)



Gillz mentor e-learning BEST PREPARATION WITH US



44. In which one of the following places electricity generated from hydel power? [CPO SI 2010]

- (a) Neyveli
- (b) Ennore
- **Tuticorin** (c)
- (d) Mettur

Ans: (d)

45. Coal mines in Jharkhand are located at [BPSC 2011]

- Jharia
- (b) Jamshedpur
- Ranchi
- Lohardaga (d)



Ans: (a)

46. Consider the following problems being faced by the Indian Coal Industry:

- Poor quality of coal and bottlenecks in the coal movement
 - 2. Low utilisation capacity of washeries
 - 3. Growing dependence on the import of coking coal
 - 4. Administered prices

Which of the above are correct? [BPSC 2011]

- (a) II, III and IV
- (b) I, II, III and IV
- (c) I, III and IV
- (d) I, II and III

Ans: (b)

47. Which one of the following barrages supplies water to the Indira Gandhi Canal? [CDS 2002]

- (a) Bhakra
- (b) Harika
- Narora (c)
- Pandoh (d)

Ans: (b)

48. The primary purpose of constructing the Farakka barrage is to: [CDS 1999]

- (a) preserve and maintain navigation
- (b) supply drinking water
- (c) meet the chronic power shortage
- (d) bring additional areas into irrigation

Ans: (a)

Gillz mentor e-learning BEST PREPARATION WITH US



CLICK HERE TO GET PSPCL MOCK TEST

HURRY UP!

299

The point the Land

The local lost

Subscribe Now

Althorpay cover reasons and cover the text roots section less acress from the valuables of the text roots at the text ro

An Danjah Gash Teshas 1003 Direk Tesh 2003 Section Tesh 1003 Tesha Wise Ancess All L Books - Plat Mahany 12 Haraths

49. The reservoir (a) Sutlej (b) Son (c) Rihand (d) Narmada	Sobind Sagar	is on which river in Punjab?	[CDS 2002]
Ans: (a)			
(a) nuclear pow (b) solar energy (c) hydroelectric	er Licity	ajasthan) is associated with: tor e-learr ARATION WITH	ning [
Ans: (c) 51. Match the followard River	wing: [SSC G	Graduate 2003]	
	l . Krishna		
B. Tehri 2. I		'499	599
C. Thein 3.	Ganga		
D. Nagarjuna	4. Bhagirath	TOCA Secretary rest	
A	C	weed D seeme I promes a term.	
(a) 1 2	3	4	
(b) 2 3	1 2	4 Subscribe Now	

Ans: (c)

(d) 4

52. Match the following: [Asstt Comm PF 2002]

River valley project **State**

A. Purna Project 1. Gujarat

- B: Bhima Project
- 2. Maharashtra
- C. Kakrapara Project
- 3. Punjab
- D. Tehri Dam Project
- 4. Uttaranchal
- 5. Uttar Pradesh
 - 6. Karnataka



Gillz mentor e-learning BEST PREPARATION WITH US



CLICK HERE TO GET PSPCL MOCK TEST

HURRY UP:

Parkage 1

ackage 3

299

Child Despet Check Tools

Programs Southern FEED

Votette Tribuiltie

Subscribe Now

499

All Dringaly cover Evanor

.....

Access Samuel Louises - PER

Valuation 311 Faulties

Subject to a second

599

All Dungati Caser Toxar

DEDON TORROTHER

Access All E. Danieles - Phillips

Calculate 12 Charles

Salba er Bas Nasa

- A B C D

 (a) 1 6 5
 (b) 2 3 1
- (c) 1 3 3 4 (d) 2 6 1

Ans: (b)

53. Match the following:


- A. Industries owned by individuals 1. Public Sector
- B. Industries owned by the state 2. Cooperative Sector

3

4

- C. Industries owned jointly by individuals and state

 3. Joint Sector
- D. Industries run by a group of people 4. Private sector



Ans: (a)

54. Match the following:

- A. BHEL 1. Atomic
- B. HAL 2. Electronic
- C. SAIL 3. Aeronautics
- D. BPCL 4. Chemicals
- E. NPTC 5. Iron and steel
 - A B C D E

 (a) 2 3 5 4 1
 (b) 5 4 3 2 1

- (c)
- 2
- 3
- 4
- 5

(d)

2

- 3
- 1
- 5

Ans: (a)

- 55. Which of the following is/are wrong?
- 1. Bhadravati steel plant not located near coal deposits
- 2. First modern steel plant in India Burnpur



Gillz mentor e-learning BEST PREPARATION WITH US



CLICK HERE TO GET PSPCL MOCK TEST

HURRY UP!

Parkago 1

ackage 3

299

ening posterial rands frost

SU Section Test

Secretary Sections (SIA)

Volume Transition

absenber Now

499

All Dringely Crist Teamer

Access Samuel Libraries a PER

Valuation Strengths.

Subscribe Now

599

All Dunguit Cases Toxas

THOSE BODIES WAS A

Access All I Donales - Days

Calculate 12 Characters

subscribe New

Bokaro and Bhilai steel plants - German collaboration 3. Durgapur steel plant - British help 4. 1 and 2 (a) (b) 2, 3 and 4 (c) 1, 2 and 3 2 and 3 (d) Ans: (d) Critical criteria for the location of an aluminium plant in India are the availability of **56.** bauxite and: [CDS 1999] (b) electricity (c) labour ready market (d) Ans: (b) 57. Match the following: [CDS 2001] **City** Industry A. Bangalkot 1. Paper B. Sindri 2. Chemical C. Dandeli 3. Cement 4. Fertilisers D. Vadodara 5. Machine tools

В \mathbf{C} D Α (a) 3 (b) 3 5 4 3 (c) 5 1 2 (d)

Ans: (a)

58. Match the following: [CDS 2001]

Urban Centre Product

A. Ahmedabad 1. Handloom

B. Gwalior 2. Woollen Textiles

C. Bangalore 3. Cotton Textiles



Gillz mentor e-learning BEST PREPARATION WITH US



CLICK HERE TO GET PSPCL MOCK TEST

HURRY UP!

Package 1

- ackay a

ackage 3

299

Child better three tools

50 Section Test

STOCKETTICS CHILDREN STATEMENT

Subscribe Now

499

All Dringsty care! I warms

Access Senting T. Leannes of PERF

Valuation Strengths.

Children and a second

599

All burguts cases a scan

HIRON Toront Wilson

Access All I books - Day

Calculate 12 Charles

subscribe New

D. Coimbatore

4. Silk Textiles

A

В

C

D

(a) 3

1

4

2

(b) 4 (c) 4

1

3

2

(d) 3

2

1

1

Ans: (a)

59. Which one of the following states is a leading producer of woollen textiles? [CDS 1999]

- (a) Jammu and Kashmir
- (b) Punjab EST PREPARATION WITH
- (c) Rajasthan
- (d) Himachal Pradesh

Ans: (b)

60. In which of the following products has Bangladesh emerged as the main competitor of India in the world market? [IAS 1991]

- (a) Cement
- (b) Cotton garments
- (c) Jute
- (d) Pharmaceuticals

Ans: (c)

61. Which one of the following statements is NOT correct? [IAS 2003]

- (a) India is the second largest producer of nitrogenous fertilizers in the world
- (b) India is the ninth largest steel producing country in the world
- (c) India is the second largest producer of silk in the world
- (d) India ranks third in the world in coal production

Ans: (d)

62. Apart from Tamil Nadu, lignite is found in: [IAS 2003]

- (a) Gujarat
- (b) U.P.
- (c) West Bengal
- (d) Orissa

Ans: (a)

- 63. Singhbhum is famous for: [SSC Graduate 2003]
 - (a) coal
 - (b) iron
 - (c) copper
 - (d) both (b) and (c)



Gillz mentor e-learning PREPARATION WITH



Ans: (d)

- 64. Which State of India has the largest reserves of monazite, with a high thorium content? [CPO SI 2002]
 - (a) Kerala
 - (b) Karnataka
 - (c) Gujarat
 - (d) Maharashtra

Ans: (a)

- 65. Which one of the following States enjoys ideal conditions for the development of petrochemical industries?
 - (a) Gujarat
 - (b) Maharashtra
 - (c) Tamil Nadu
 - (d) Uttar Pradesh

Ans: (a)

- 66. The largest coal reserves of India are found in: [UP PCS 2002]
 - (a) Chhattisgarh
 - (b) Jharkhand
 - (c) Madhya Pradesh
 - (d) Orissa

Ans: (b)

- 67. Consider the following areas:
 - 2. Himalayas
 - 3. Chhotta Nagpur
 - 4. Chhattisgarh
 - 5. Son Valley

What is the correct sequence of these areas in descending order of their coal reserves? [NDA 2003]

- (a) 1, 4, 3, 2
- (b) 2, 4, 3, 1
- (c) 1, 3, 4, 2

(d) 2, 3, 4, 1

Ans: (d)

68. Match the following: [NDA 2002]

Industries Locations

1. Sindri A. Cement



Gillz mentor e-learning PREPARATION WIT



- B Paper 2. Ootacamund
- C. Fertilizer 3. Nepanagar
- D. Photo film 4. Katini
 - A B C D
 - (a) 4 3 1 2
 - (b) 1 2 4 3
 - (c) 4 2 1 3
 - (d) 1Gill 3 m4nto2 e-learning

Ans: (a)

69. Ankaleshwar in India is known for the production of: [NDA 2002]

- (a) bauxite
- (b) coal
- (c) iron ore
- (d) petroleum

Package 2

Package :

Ans: (d)

70. Ankaleshwar and Navagaon are two oil fields in:

- (a) Gujarat
 - (b) Bihar
 - (c) West Bengal
 - (d) Assam

Ans: (a)


71. The first oil well in India was dug at:

- (a) Bombay High
- (b) Moran
- (c) Digboi
- (d) Naharkatiya

Ans: (c)

72. Diesel locomotives are manufactured at :

- (a) Kapurthala
- (b) Perambur



599

1003 Duck lest

1905 Topic West 1905 All Library - Pr

Shality 127 bendes

Subscribe Nov

- (c) Varanasi
- (d) Jamshedpur

Ans: (c)

73. Match the following: [CDS 1999]

Atomic Power Stations States



Gillz mentor e-learning BEST PREPARATION WITH US



CLICK HERE TO GET PSPCL MOCK TEST

HURRY UP!

Package 1

Package 3

299

Child DSDC1 (These feet)

SU Section Test

Secretary Seatons (SEE

Votable 17 builties

Subscribe Way

499

All Dringsty covil 1 years

TOCK SHOULD INST

Access to one E. Irontes e. P. H.

Malable Shartter

Subject to a second

599

All Dangati cassi. I sea

SICHOA TO COOK Classics

EFFOR Toron West

array ART Daniel - Day

Valuative 12 Characters

subscribe New

C. Loktak

A

A. Kakrapara 1. Rajasthan 2. Gujarat B. Narora C. Kalpakkam 3. Tamil Nadu D. Tarapur 4. Maharashtra E. Kota 5. Uttar Pradesh В \mathbf{C} E A D (a) (d) Ans: (c) 74. Which of the following are true with regard to coal in India? 2. Coal is found in sedimentary rocks 3. The best quality of coal is lignite 4. The largest and oldest coalfield in India is known as the 'Ruhr of India'. 5. The Damodar river valley is popularly known as the Ruhr of India. (a) I and IV (b) I, II and III (c) I, III and IV (d) II, III and IV Ans: (c) 75. Match the following: [CDS 2004] **Power Plant** State A. Koradi 1. Manipur B. Kalinadi 2. Karnataka

3. Maharashtra

 \mathbf{C}

В

- (a) 1 2 3
- (b) 2 3 1
- (c) 3 2 1 (d) 3 1 2

Ans: (c)

76. Match the following: [IAS 2004]



Gillz mentor e-learning BEST PREPARATION WITH US



CLICK HERE TO GET PSPCL MOCK TEST

HURRY UP!

scribe Now Subscribe No

An Danjah Gust Teams

1005 Direck Teat

2005 Section Dest

1005 Topic Write

Access All L books - PDF

Valuativ 12 Floritis

Sources of Energy Place A. Geothermal 1. Khambhat B. Wind 2. Manikaran C. Wave 3. Bhavnagar D. Tidal 4. Vijinjham B \mathbf{C} D A $\frac{4}{1}$ m $\frac{1}{4}$ ntc²₃r e-learning (b) BEST PREPARATION WITH US Ans: (b) 77. Match the following: [IAS 1999] A. Pearl fishing 1. Pune B. Automobiles 2. Tuticorin C. Ship building 3. Pinjore D. Engineering goods 4. Marmagao B \mathbf{C} A (a) 2 4 (b) 3

Ans: (a)

(d)

The Rourkela steel plantobtains: **78.**

- hydel power from the Hirakud dam
- 2. coking coal from Jharia coalfields
- 3. iron ore from Baba Budanhills
- I, II and III (a)
- I and II (b)

- I and III (c)
- II and III (d)

Ans: (d)

79. Match the following:

Minerals

Location



Gillz mentor e-learning PREPARATION WITH



A. Coal

1. Giridih

B. Copper

2. Jayamkondam

- C. Manganese
- 3. Alwar
- D. Lignite

4. Dharwar

- Α
- B
- \mathbf{C}
- D

- (a) 1

- (c)
- m4nto2r e-learning
- (d)





Ans: (a)

- Which one of the following lists four type of coal, arranged in the increasing order of their carbon content?
 - (a) Peat, Lignite, Bituminous, Anthracite
 - (b) Peat, Bituminous, Lignite, Anthracite
 - (c) Lignite, Peat, Bituminous, Anthracite
 - (d) Peat, Anthracite, Lignite, Bituminous

Ans: (a)

- Match the following: 81.
- A. Jharia

1. Iron Ore

B. Neyveli

2. Sulphur

- C. Singhbhum
- 3.Gold

D. Hutti

- 4. Coal
- 5. Lignite
- A
- В
- \mathbf{C}
- D

1

(a) 4

(b)

(c)

- 5 5

- 1 1

- 3 2

- (d) 5
- 1
- 3

Ans: (b)

- 82. Match the following:
- A. Salem

1. Antibiotics

B. Pimpri

2. Petroleum refining



Gillz mentor e-learning PREPARATION WI



C. Perambur

3. Alloy steel

- D: Bongaigaon
- 4. Railway coaches

- A
- В
- C
- D

(a) 3 (b) 4

(c) (d)

- 1
- 4
- 1
- 3
- - 2
- 1
- 4
- 4

2

Ans: (a)

Gillz mentor e-learning

- 83. Put in chronological order the origin of the following industries in India:
 - 2. Jute

1

- 3. Cotton Textile
- 4. Steel
- 5. Cement
- (a) I, II, IV, III
- (b) II, I, III, IV
- (c) II, I, IV, III
- (d) I, II, III, IV

Package 2

Package :

Ans: (b)

84. Which of the following statements are true with respect to iron ore?

- 2. Limestone and coal are important for smelting iron ore
- 3. More than 20% of the world iron ore deposits are in India
- 4. Odisha and Jharkhand top in the production of iron ore
- 5. Iran is the largest buyer of Indian iron ore
- (a) I, II and III
- (b) II and III
- (c) III and IV
- (d) II, III and IV

Ans: (a)

85. Match the following:

Minerals

States

- 1. Rajasthan A. Uranium
- B. Copper 2. Bihar
- C. Zinc 3. Karnataka
- D. Lignite 4. Tamil Nadu
- E. Gold 5. Odisha



Gillz mentor e-learning REPARATION WI



A	В	C	D	E
(a) 1	2	2	4	5
(b) 2	1	1	4	3
(c) 4	5	2	1	3
(d) 5	1	3	1	2

Ans: (b)

B. Coal

86. Match the following:

Minerals Areas Are

A. Gold 1. Khetri

2. Kolar

C. Copper 3. Kudremukh

D. Iron 4. Jharia

Package 1	В	C	D _{Package 2}
(a) 2	4	1	3
(b) 1	2	3	4499
(c) 4	3	2	Altri mpay cast reases
(d) 3	4	1	2 1000000000000000000000000000000000000

Ans: (a)

87. Match the following: [CPO SI 2002]

Hydel Power Project Located in

A. Koyna 1. Jammu and Kashmir

B. Kundah 2. Karnataka

C. Salal 3. Maharashtra

D. Sharavathy 4. Tamil Nadu

A B C D

(a) 2 1 4 3

- (b) 3
- (c) 3 4 1
- (d) 3

Ans: (d)

- 88. Which of the following was India's first mobile offshore drillng platform?
 - (a) Sagar Kanya



Gillz mentor e-learning PREPARATION WITH



- (b) Sagar Mata
- (c) Sagar Samrat
- (d) None of the above

Ans: (d)

89. In the realm of coal production in the world, India ranks: [NDA 2002]

- (a) first
- (b) second
- (c) third
- (d) fourth | z mentor e-learning

Ans: (d)

BEST PREPARATION WITH US



- 2. In India, the maximum part of electric energy is generated by the hydroelectric plants.
- 3. In India, the maximum part of electric energy is generated by the thermal power plants.
- 4. Neyveli Lignite Corporation Ltd. is located in Tamil Nadu.

Which of these statements is/are correct? [CPO AC 2003]

- (a) 2 and 3
- (b) 1 and 3
- (c) 2 only
- (d) 3 only

Ans: (a)

91. Which State has the largest number of sugar mills?

- (a) Punjab
- (b) Haryana
- (c) Tamil Nadu
- (d) Uttar Pradesh

Ans: (d)

92. Which one of the following does not have a unit of Hindustan Aeronautics Ltd(HAL)?

- (a) Nasik
- (b) Koraput
- (c) Kolkata
- (d) Bangalore

Package 3

599

100 a Dittock Tent

1000x Topox wase

danty (2) backs

Subscribe New

Ans: (c)

93. Match the following:

Public Sector Undertaking Location

A. Fertilizer Corporation of India 1. Pimpri



Gillz mentor e-learning PREPARATION WI



- B. Hindustan Antibiotics Ltd.
- 2. Sindri
- C. Indian Rare Earth's Ltd.
- 3. Nepanagar
- D. National Newsprint Ltd.
- 4. Alwaye

- A
- В
- \mathbf{C}
- D

- (a)

- (b) (c)

entor e-learning

Ans: (a)

94. Match the following:

- A. Central Building Research Institute
- 1. Chennai
- B. Central Road Research Institute
- 2. Roorkee
- C. Central drug Research Institute
- 3. Lucknow
- D. Central Leather Research Institute
- 4. New Delhi
- Dhanbad

Δ		
$\boldsymbol{\Lambda}$		

В

 \mathbf{C}

D

- (a)
- 3

- (b)

(c) 4

1

1

(d)

3

Ans: (b)

Which of the following is/are correct?

- Broad guage railway engines Varanasi 2.
- Electric locomotives Bhopal 3.
- Integral Coach Factory Kolkata 4.
- (a)
- 2 (b)
- (c) 3

(d) 1, 2 and 3

Ans: (b)





Indian Transportation, Communication / National Parks and Sanctuaries



Gillz mentor e-learning BEST PREPARATION WITH US



CLICK HERE TO GET PSPCL MOCK TEST

HURRY UP!

Park and 1

No.

ackage 3

299

ening respect to Asset these

50 Section Lest

Materials Transfer

To the or the Water

499

All brings to sell I varies

DOCK SHOULD BE THESE

errese semme II bounts e III.ii

Valuation Strengths.

Subscribe Now

599

All Danjah raiki Tokan

.....

11000 Francisco

areasonal posts - sta-

Calculate 12 Characters

subscribe New

- 1. Which of the following States is least developed in rail routes? [NDA 2002]
 - (a) Chhattisgarh
 - (b) Jharkhand
 - (c) Manipur
 - (d) Uttaranchal

Ans: (c)

- 2. India is divided into how many pin codes zones?
 - (a) Six
 - (b) Seven
 - (c) Eight
 - (d) Ten BEST PREPARATION WITH US



Ans: (c)

3. Match the following:

PIN code zone Jurisdiction

1. Bihar

1. Dillui

B. 4

2. Uttar Pradesh

C. 6

3. Maharasthra, Goa, Madhya Pradesh

D. 8

4. Jammu & Kashmir

5. Tamil Nadu, Kerala and Lakshadweep

A	1	В	C	D
(a)	2	3	5	Subscribe Now
(b)	5	2	3	4
(c)	1	2	3	4
(d)	2	1	5	3

Ans: (a)

- 4. The last three digits of a PIN code represent:
 - (a) zone
 - (b) sub-zone

JO<u>IN ONLINE MOCK TEST SERIES</u>

- (c) sorting district
- (d) mailing route

Ans: (c)

- 5. Match the following:
- A. Corbett National Park
- 1. Madhya Pradesh



Gillz mentor e-learning BEST PREPARATION WITH US



CLICK HERE TO GET PSPCL MOCK TEST

HURRY UP!

Sales of Sales

700

CITED DISTORT A ANGEL THAT

ALTEROCOCCUS AND ADDRESS OF

Votable 17 builties

Subscribe Man

499

All Pringage Court Teams

water and the second state of the second state of the second seco

Access Senting T. Liouvier a PEU

Malabity 31 Families

Salar Salar Salar

Package 3

599

All Dunguit Coat Tocal

titios formi wese

Access All I Dunder - Day

Calculate 12 Characters

subscribe New

- B. Hazaribagh National Park
- 2. Uttaranchal

- C. Kanha National Park
- 3. Maharashtra
- D. Shivpuri National Park
- 4. Bihar

- Α
- В
- \mathbf{C}
- D

4

- (a)
- 2
- 3

- (b) 2 (c) 3
- 2
- 3

(d) 1

2 4



Ans: (b)

BEST PREPARATION WITH US

- 6. Match the following:
- A. Gir Forest

1. Siberian cranes

e-learning

- B. Kaziranga Sanctuary
- 2. Lions
- AnsCaDachigam Sanctuary
- 3. Indian stag
- D. CMatch the following:
- 4. Rhinoceros

- A. Bandipur SancBiary
- D 1. Kashmir
- B. Dachigam Sanctuary
- 3 2. Ass**4**m
- C. Manas Sanctuary 4
- $\frac{2}{3}$ $3\frac{4}{1}$ Karnataka
- D. Perjyar Sanctuary
- 1 4 Rajasthan

D

5

5

5. Kerala

A		В

C

- (a) 1

1

- $1 \qquad \qquad 2$
- 3

 \mathbf{C}

(b) 3

2

(c) 5

- 3
- 2

- (d)
- Ans: (b)

_			
8.	Match the following:		
A.	Kaziranga National Park	1. Wild Elephant	
B.	Ghana Game sanctuary	2. Chinkara (Indian Gazelle)	
C.	Shivpuri National Park	3. Migratory Siberian	
	•	ne-horned Rhinoceros	
		ne nomed ramioceros	
	A B C		
	(a) 4 1 2 2 4 3	ntor e-learn	ing 🔂
		PARATION WITH U	JS H
ns: ($\begin{array}{cccccccccccccccccccccccccccccccccccc$		
9.		national parks in Ranthambhor	Cir and Randinur located in
7.	_	dia. To which one of the following	-
	in this connection?	Package 2	Package 3
	(a) Rajasthan		
	(b) Karnataka	499	599
	(c) Kerala		
	(d) Gujarat	SHOW TAKES COM	
ıns: (c)		
	797 2725 CAN SA		
10	•	y is located in: [CDS 2004]	
	(a) Gujarat		
	(b) Himachal Pradesh(c) Madhya Pradesh	Subscribe Now	
	(c) Madhya Pradesh(d) Maharashtra		
	(d) Waliarashua		
ıns: ((a)		
11.	Match the following: [IAS 2	2004]	
N	ational Park/Sanctuary	State	
A.	Kanger Ghati National Park	1. Chhattisgarh	

- B. Nagerhole National Park
- 2. Haryana
- C. Kugti Wildlife Sanctuary
- 3. Himachal
- D. Sultanpur Bird Sanctuary
- 4. Karnataka

- A
- В
- C

- (a) 3
- 2
- 1
- 4

D



Gillz mentor e-learning BEST PREPARATION WITH US



CLICK HERE TO GET PSPCL MOCK TEST

HURRY UP!

Parking 1

499

ackage 3

299

CITED DOUBLE LINES THAT

CONTRACTOR STATE

Section 5 Section City

Votette Tribuitte

Alt Pringing Convil 1

STREET, TOTAL

DUCKS SHOULD BE THESE

Accessor territor II Territor e ITAT

Valuation 31 Figurities

Subsection street

599

Williampute Guiser Tasam

Access All I books - Day

Calculate 12 Characters

subscribe New

- (b)

(c)

(d)

- 4
- 1

Ans: (c)

The Indian Wild Ass (Ghor-Khur) is found in: **12.**

- Sunderbans (a)
- Assam forests (b)
- the Rann of Kachch (c)
- (d)

Ans: (c)



Match the following: 13.

Tiger Reserves

States

A. Bandipur

1. Maharashtra

B. Balpakram

2. Tamil Nadu

C. Melghat

3. Meghalaya

D. Simplipal

4. Odisha

5. Karnataka

(a)	3

B

 \mathbf{C}

- (b)
- 4

1

Ans: (b)

Match the following:

National Park/Sanctuary

State

- A. Nandadevi National Park
- 1. Rajasthan
- B. Keoladeo National Park
- 2. Assam

- C. Manas Wildlife Sanctuary
- 3. Gujarat

D. Gir National Park

- 4. Mizoram
- 5. Uttarakhand

- A
- В
- \mathbf{C}
- D

- (a) 2
- 3
- 4
- 1



Gillz mentor e-learning BEST PREPARATION WITH US



CLICK HERE TO GET PSPCL MOCK TEST

HURRY UP!

299

Children Cheek and

PERSONAL PERSONAL PROPERTY.

Section 5 Section City

Votable 17 builties

Subscribe Man

499

All Dingsty cover 1 years

SUBJECT PROCESS DEST

Walnutty Strengths.

Subscribe Now

Parking a 3

599

TOTAL PRODUCT TOTAL

CHILDREN STREET, THE TOTAL PROPERTY OF THE PARTY OF THE P

THE PARTY OF THE P

Access All E. Dooles - Phil-

Calculate 12 Charles

Subscribe New

- 5 (b)

- 3

- 2 (c)
- 1
- 4
- 3 1

- 5 (d)
- 2

Ans: (b)

15. Match the following:

A. Hangul

1. Kaziranga

B. Tiger

- 2. Dachigam
- C. Indian lion

3. Sundarbans

- D. Rhinoceros
- 4. Gir Forest



- B C A D
- (a) 1

- 3

- (b) 2

Ans: (b)

16. Which is the largest tiger reserve in India? [SSC Graduate 2003]

- (a) Nagarjuna
- (b) Manas
- (c) Pench
- (d) Corbett

Ans: (d)

Which is the first National Park established in India? [Asstt Comm PF 2003] 17.

- (a) Velvadna National Park
- (b) Periyar National Park
- Bandipur National Park (c)
- Corbett National Park

Ans: (d)

Match the following: [Asstt Comm PF 2003]

Park/Sanctuary

State

- A. Keoladeo National Park
- 1. Assam
- B. Corbett National Park
- 2. Kerala
- C. Kaziranga Sanctuary
- 3. Uttar Pradesh
- D. Periyar Game Sanctuary
- 4. Rajasthan



Gillz mentor e-learning BEST PREPARATION WITH US



CLICK HERE TO GET PSPCL MOCK TEST

HURRY UP!

Parkage 1

Package 2

ackage 3

299

ening respect these test

The Charles Resolution

SO SELLION LOST

Section Section Fills

Votable 17 builties

499

All Dangage covid 1 years

200000 DAGGER 19240

TOOL Services I have

Access terms I bronks a IIII

Malmhty Strambles

Subject to a second

599

All bringing could be a

Access ART Burds - DAY

School of Charles

Subscribe New

5. Uttarakhand

A	В	C	D
(a) 2	5	4	1
(b) 4	3	1	2
(c) 2	3	4	1
(d) 4	5	1	2

Ans: (d)

19. Match the following: [CDS 1999]

National Parks Location

C

- A. Dudhwa National Park
- 1. Kullu
- B. Dachigam National Park
- 2. Lakhimpur Kheri
- C. Great Himalayan Park
- 3. Chamoli
- D. Nandadevi National Park
- 4. Srinagar
- A B
- D
- (a) 2
- 1 3
- (b) 4 3
- 2
- (c) 2

- (d) 2
- 4 1

Ans: (a)

20. Match the following: [CDS 2001]

Wildlife park/sanctuary Animal protected

A. Kaziranga

1. Elephant

B. Ranthambhore

2. Lion

C. Gir

3. Rhinoceros

D. Periyar

4. Tiger

- A
- В
- C
- D

(a)	3	2	1	4
(b)	4	2	1	3
(c)	1	4	2	3
(b)	3	$\it \Delta$	2	1

Ans: (d)

21. Match the following:



Gillz mentor e-learning PREPARATION WITH



- A. Blue Revolution
- 1. Dairy development
- B. Green Revolution
- 2. Fisheries development
- C. White Revolution
- 3. Food production

D

- D. Yellow Revolution
- 4. Silk Production

Α

B

 \mathbf{C}

- (a)

- m¹₂nt⁴₄r e-learning
- (c) (d) 3
- EST PREPARATION WITH





- (a) Vaishakha
- (b) Phalguna
- (c) Chaitra
- (d) Bhadon

Ans: (c)

23. Which of the following was not one of the consequences of the policy of exporting raw materials and food grains from India to Britain? [IAS 2003]

- (a) It raised the prices of raw materials
- (b) It brought enormous profits to unscrupulous businessman
- It led to agricultural shortage and famines
- It denuded the country of her agricultural surplus (d)

Ans: (c)

24. Which one of the following is the most possible solution for planning improvement of a metropolitan city in India? [IAS 2003]

- (a) Constructing high rise building and skyscrapers
- (b) Dispersing the factories & industries to the neighbouring but independent location.
- Building up suburbs and satellite towns around the main city (c)
- Preventing immigration of people into the metropolitan city (d)

Ans: (b)

25. Which one of the following pairs is not correctly matched? [CDS 2009]

National Park

State

(a) KanhaNational Park(b) Sultanpur National Park: Madhya Pradesh: Haryana

(c) Ranthambore National Park : Gujarat



Gillz mentor e-learning BEST PREPARATION WITH US



CLICK HERE TO GET PSPCL MOCK TEST

HURRY UP!

Park and 1

Package 2

Package 3

299

Child bester to these teest

Materials Transition

Subscribe Now

499

All Dringaly covil Teamer

STREET BASES DESCRI

no che sveneta ne al Tresit.

Access teams I books a file.

Walmitte Bliffonthee

Subject to a second

599

All Disriph Cost 1 Said

SODA DOOR RESE

Section 10 m and a contract

Colonia de la Co

a ba called Name

(d) Bandipur National Park : Karnataka

Ans: (c)

26. Match the following: [IAS 1999]

Resorts States

A. Chakrata 1. Assam

B. Hafiong 2. West Bengal

C. Kalimpong 3. Uttaranchal

D. Kufri 4. Himachal Pradesh

A B C D

(a) 1 3 2 4

(b) 3 1 4 2

(c) 3 1 2 4

(d) 1 3 4 2

Ans: (c)

27. Which among the following National Highways of India is the longest? [CDS 2005]

- (a) NH 1
- (b) NH 2
- (c) NH 3
- (d) NH 4

Ans: (b)

28. Which one among the following has the maximum number of National Parks? [IAS 2008]

- (a) Andaman and Nicobar Islands
- (b) Arunachal Pradesh
- (c) Assam
- (d) Meghalaya

Ans: (a)

29. Which among the following is the major item of export from Paradeep Port? [NDA

2008]

- (a) Rice
- Tea (b)
- Fish (c)
- Iron Ore (d)

Ans: (d)



Gillz mentor e-learning PREPARATION WITH



	JIN.	LINE MOCK IE	SI SEKIES	
30.		which one of the follovated? [CDS 2008]	ving places is the headquarters of	the North-Eastern Railway
((a)	Guwahati		
((b)	Gorakhpur		
((c)	Kolkata		
((d)	Bhubaneswar		
ıs: (b)				
31.	Wł	nere is the old and over	r 2 km-long 'Pamban Railway Bri	dge', which attracts tourists
	fro	m all over the country	? [Asstt Comm 2008]	ing [7]
	(a)	Nilgiris	illoi cicaili	9
	(b)		EPARATION WITH	IIS III
((c)	Palk straits	LI AIGAIION WIIII	
	(d)	Malabar coast		
s: (c)				
32.	Wł	nich National Highway	connects Chennai and Visakhapa	ntnam ? [Asstt Comm2008]
((a)	NH 4		
((b)	NH 5		
((c)	NH 6	499	599
W 171	(d)	NH 8		

Ans: (b)

- 33. Which one of the following is also known as Top Slip? [IAS2007]
 - (a) Simlipal National Park
 - (b) Periyar Wildlife Sanctuary
 - (c) Manjira Wildlife Sanctuary
 - Indira Gandhi Wildlife Sanctuary and National Park

Ans: (d)

- 34. Which one of the following National Highways passes through Maharashtra, Chhattisgarh and Orissa? [IAS 2007]
 - (a) NH 4
 - (b) NH 5
 - (c) NH 6
 - NH 7 (d)

Ans: (c)

- 35. Which one of the following is located in the Bastar region? [IAS 2007]
 - (a) Bandhavgarh National Park
 - (b) Dandeli Sanctuary
 - (c) Rajaji National Park
 - (d) Indravati National Park



Gillz mentor e-learning BEST PREPARATION WITH US



CLICK HERE TO GET PSPCL MOCK TEST

HURRY UP!

Package 1

Package 3

200

Child better the test

50 Section Lest.

Sections because Fills

Waterlety Tribuilties

Subscribe Now

499

All Pringaly covid 1 years

DOCK SHOULD BE THESE

Access teams I books a file.

Maladity 31 Figurities

Subject to a second

599

All Dangah rasid. Esain

FERRY Topins William

Access All I books - Day

Calculate 12 Characters

subscribe New

Ans: (d)

- 36. If a truck has to carry goods from Delhi to Bhopal via Gwalior, by National Highways (NH) following the shortest route, which one of the following groups of National Highways it has to go by ? [IAS 2007]
 - (a) NH 2, NH 11, NH 12
 - (b) NH 2, NH 3, NH 12
 - (c) NH 8, NH 3, NH 11
 - (d) NH 2, NH 25, NH 11

Ans: (b)

Gillz mentor e-learning

37. Which one of the following pairs is not correctly matched? [IAS 2006]

Railway Zone

Headquarters

- (a) North Eastern Railway : Gorakhpur
- (b) South Eastern Railway : Bhubhaneswar
- (c) Eastern Railway : Kolkata
- (d) South East Central Railway : Bilaspur

Ans: (b)

38. Which one of the following statements on biosphere reserves is not correct? [CDS 2010]

- (a) In 1973, UNESCO launched a worldwide programme on man and biosphere
- (b) Biosphere reserves promote research on ecological conservation
- (c) Nanda Devi Biosphere Reserve is located in Madhya Pradesh
- (d) Biosphere reserves are multipurpose protected areas to preserve the genetic diversity in ecosystems

Ans: (c)

39. Consider the following statements

- 1. JimCorbett National Park is the oldest National Park of India.
- 2. It was one of the nine Tiger Reserves created at the launch of the Project Tiger in 1973.
- 3. Initially it was named as 'Haile National Park'.

Which of the statements given above are correct? [CDS 2009]

(a) I and II

- I, II and III (b)
- II and III (c)
- I and III (d)

Ans: (b)

40. Which one of the following is the correct sequence of the given tiger reserves of India from north of south? [CDS 2010]



- (a) Dudwa Kanha Indravati Bandipur
- (b) Kanha Bandipur Dudwa Indravati
- (c) Indravati Kanha Dudwa Bandipur
- (d) Dudwa Kanha Bandipur Indravati

Ans: (a)

41. Consider the following railway zones:

- 1. North-Eastern Railway
- 2. Central Railway
- 3. North-Western Railway
- 4. South-Eastern Railway

Which one of the following is the correct order of locations of the headquarters of the above railway zones from westto east? [Asstt Commt 2010]

- (a) 1-2-3-4
- (b) 2-3-1-4
- (c) 3-2-4-1
- (d) 3-4-2-1

Package Z

Package 3

Ans: (b)

42. Consider the following statements:

- 1. The boundaries of a National Park are defined by legislation.
- 2. A Biosphere Reserve is declared to conserve a few specific species of flora and fauna.
- 3. In a Wildlife Sanctuary, limited biotic interference is permitted.

Which of the statements given above is/are correct? [IAS 2010]

- (a) 1 only
- (b) 2 and 3 only
- (c) 1 and 3 only
- (d) 1, 2 and 3

Ans: (c)

43. Match the following: [CDS 2012]

Tiger Reserve

State

A. Indravati

1. Karnataka

B. Periyar

2. Orissa

C. Simlipal

3. Kerala

D. Bandipur

4. Chhattisgarh

- A
- В
- \mathbf{C}
- D



Gillz mentor e-learning PREPARATION WI



- (a)
- 2
- 3
- 4

- (b) 1
- 3
- 2
- 4

(c) 4

(d)

- 3
- 2
- 1 1

Ans: (c)

44. Which one among the following is a correct sequence of the Indian ports from north to south? [NDA 2011)

- (a) Haldia Kandla Paradeep Kochi
- (b) Kandla Haldia Paradeep Kochi
- (c) Kandla Haldia Kochi Paradeep
- (d) Kochi Kandla Haldia Paradeep



Ans: (b)

45. Match the following: [NDA 2011]

Name of the Shipyard

Location

2. Vasco-da- Gama

- A. Hindustan Shipyard Limited

aga z 1. Kolk<mark>ata</mark>

C. Goa Shipyard Limited

3. Mumbai

D. Mazgaon Dock Limited

4. Visakhapatnam

- A --- --- B
- C
- D

- (a) 4
- .
- Vol

(b) 3

- 1
- 4

- (c) 4

B. Garden Reach Shipbuilders & Engineers Limited

4

- (d) 3
- 2
- 1
- 4

Ans: (c)

46. Which one of the following is NOT the port town of Gujarat? [UP PCS 2011]

- (a) Jamnagar
- (b) Okha
- (c) Porbandar
- (d) Verval

Ans: (a)

- The position of Indian Railways network in the world is [SSC Grad 2011] **47.**
 - second (a)
 - third (b)
 - fourth (c)
 - fifth (d)



Gillz mentor e-learning BEST PREPARATION WITH



499

Ans: (c)

- 48. Kanha National Park belongs to which one among the following biogeographical areas in the world? [CDS 2011]
 - (a) Tropical Sub-humid Forests
 - **Tropical Humid Forests** (b)
 - **Tropical Dry Forests** (c)
 - **Tropical Moist Forests** (d)

Ans: (a)

- 49. Which one is not located on National Highway-2 (NH-2)? [BPSC 2011]
 - (a) Aurangabad
 - Sasaram (b)
 - (c) Mohania
 - (d) Patna

Ans: (b)

- 50. Two important rivers one with its source in Jharkhand (and known by a different name in Odisha), and another, with its source in Odisha - merge at a place only a short distance from the coast of Bay of Bengal before flowing into the sea. This is an important site of wildlife and biodiversity and a protected area. Which one of the following could be this? [CSAT2011]
 - (a) Bhitarkanika
 - (b) Chandipur-on-sea
 - (c) Gopalpur-on-sea
 - Simlipal (d)

Ans: (a)

51. Match the following: [CDS 2001]

National Highway Cities

A. NH 1 1. Delhi-Kolkata

B. NH 2 2. Mumbai-Agra

3. Chennai-Thane C. NH 3

D. NH 4

4. Delhi-Amritsar

A

В

 \mathbf{C}

D

(a) 3(b) 4

1

2

2

(c) 3

2

1

3 4

(d) 4

]

2

3



Gillz mentor e-learning BEST PREPARATION WITH US



CLICK HERE TO GET PSPCL MOCK TEST

HURRY UP

ackage 3

299

Child Desired Alberta Level

A STATE OF THE STA

Materials Transition

Subscribe Now

499

All Dangage covid 1 years

Valuation 20 Characters

Subject to a second

599

All Danguts could 1-som

Access All I Dunks - Diff.

Scholing 12 Charles

subscribe New

Ans: (d)

- 52. The 'Grand Trunk Road' connects: [Asstt Comm PF 2002]
 - (a) Kolkata and Mumbai
 - (b) Delhi and Chennai
 - (c) Kolkata and Amritsar
 - (d) Tirupati and Ludhiana

Ans: (c)

- 53. Which of the following towns is not on the "Golden Quadrilateral" being created for the roads infrastructure of the country? [SSC Graduate 2003]
 - (a) Chennai
 - (b) Hyderabad
 - (c) Vishakhapatnam
 - (d) Bhubhaneshwar

Ans: (b)

- 54. Which from the following towns is not on the "Golden Quadrilateral" being created for the roads-infrastructure of the country? [SSC Graduate 2003)]
 - (a) Ajmer
 - (b) Ahmedabad
 - (c) Jabalpur
 - (d) Gaya

Ans: (c)

- 55. With reference to National Highways Development Project (NHDP), consider the following statements:
- 1. Belgaum and Nellore lie on the Golden Quadrilateral.
- 2. Vadodara and Jhansi lie on the East West Corridor.
- 3. Ambala and Kanpur lie on the North South Corridor.

Which of these statements is/are correct? [CDS 2003]

- (a) 1, 2 and 3
- (b) 2 and 3
- (c) 1 and 2

JO<u>IN ONLINE MOCK TEST SERIES</u>

(d) 1 only

Ans: (d)

- 56. Put the following states in the decreasing order by length of surfaced roads:
- 1. Maharashtra
- 2. Karnataka



299

Charge respect towards and the translation foot section foot sect

All things cover reasons a constrained rest received test received test received the first valuables of the first valuables.

200 Section feet
200 Section feet
100 from were
Access All Lineks - Plat
Malany 12 Lineks

- 3. Tamil Nadu
- 4. Uttar Pradesh
 - (a) 1, 2, 3, 4
 - (b) 4, 1, 3, 2
 - (c) 1, 3, 4, 2
 - (d) 1, 3, 2, 4

Ans: (c)

- 57. What is the correct sequence of hill stations according to height above mean sea level in descending order?
 - (a) Kodaikanal, Darjeeling, Shimla and Mahabaleshwar
 - (b) Shimla, Darjeeling, Kodaikanal and Mahabaleshwar
 - (c) Kodaikanal, Shimla, Mahabaleshwar and Darjeeling
 - (d) Mahabaleshwar, Shimla, Darjeeling and Kodaikanal

Ans: (b)

- 58. Consider the following places:
- Package 2

ackage :

- 2. Shimla
- 3. Gangtok
- 4. Mumbai
- 5. Delhi

Arrange these places in decreasing order of their atmospheric pressure on their ground surface using the codes given below: [CDS 2002]

- (a) 3, 4, 1, 2
- (b) 4, 3, 2, 1
- (c) 3, 1, 4, 2
- (d) 2, 4, 1, 3

Ans: (b)

- 59. Among the following cities, which one is at the highest altitude above mean sea level? [IAS 2003]
 - (a) Bangalore
 - (b) Delhi
 - (c) Jodhpur

(d) Nagpur

Ans: (a)

60. Match the following: [IAS 2004]

Biosphere Reserves States

1. Sikkim A. Simplipal



Gillz mentor e-learning PREPARATION WI



499

- B. Dehong Debang
- 2. Uttaranchal

C. Nokrek

- 3. Arunachal Pradesh
- D. Kanchenjunga
- 4. Odisha
- 5. Meghalaya
- A
- B
- \mathbf{C}
- D

- (a) 1

- (c)
- m2ent4r e-learning
- (d)
- - PREPARATION WITH US



Fundamental MCQs Indian

Geography

Which of the following is a trans-Himalayan river?

- (a) Ganga
- (b) Yamuna
- (c) Sutlej
- Ravi (d)

Ans: (c)

- Which of the following rivers lies in a rift valley?
 - (a) Luni
 - Chambal (b)
 - (c) Son
 - (d) Tapi



Gillz mentor e-learning PREPARATION WITH



499

Ans: (d)

3. Narmada originates from its source situated in the State of

- (a) Maharashtra
- (b) Uttar Pradesh
- (c) Madhya Pradesh
- (d) Andhra Pradesh

Ans: (c) Gillz mentor e-learning

G

- 4. The Jog Fails are situated on the
 - (a) Tapi river
 - (b) Saravathi river
 - (c) Cauvery river
 - (d) Bhima river

Package 2

Package 3

Ans: (b)

5. Why is the Delta of the Indus small compared to the Delta of the Ganga?

- (a) The Indus traverses a shorter distance than the Ganga
- (b) The Indus is not as broad as the Ganga
- (c) The path of the Indus is through arid area, whereas the Ganga collects more water alone its path of the sea
- (d) None of the above

Ans: (c)

- 6. The Indian riven of the Indus Basin are
 - (a) Sutlej, Beas and Ravi

- (b) Ganga, Beas and Sutlej
- Betwa, Sone and Kosi
- Gomati, Kosi, Gandak

Ans: (a)

Beas flows through the State of



- (a) Punjab, Haryana and Rajasthan
- (b) Punjab, Haryana, and Jammu
- (c) Punjab and Himachal Pradesh
- (d) Punjab and Haryana

Ans: (d)

8. River Cauvery flows through the state of

- (a) Madhya Pradesh, Maharashtra and Tamil Nadu
- (b) Karnataka, Kerala and Tamil Nadu
- (c) Madhya Pradesh, Gujarat and Tamil Nadu
- (d) Kerala, Karnataka and Andhra Pradesh

Ans: (b)

9. India lies

- (a) mainly in the northern hemisphere
- (b) entirely in the northern hemisphere
- (c) on the Equator
- (d) more in the southern hemisphere

Ans: (b)

10. The Arabian Sea lies to

- (a) North-East of India
- (b) South-West of India
- (c) South-East of India
- (d) North-West of India

Ans: (c)





11. Palk Strait separates India from

- (a) Pakistan
- (b) China
- (c) Andaman Island
- (d) Sri Lanka



Gillz mentor e-learning BEST PREPARATION WITH US



CLICK HERE TO GET PSPCL MOCK TEST

HURRY UP!

Parkage 1

rickinge 3

299

Child bear of their test

SUSSELLING LOST

Sections because FILE

Votable 17 builties

The relies were

499

All Dringaly convl. I wanted

Accessoration II Transfer at 1959

Valuation 311 Fauther.

Subject to a second

599

All Dungati Casar Tocar

EFFOR Toron West

Access All I books - Dist

Calculate 12 Characters

a based has bloom

Ans: (d)

12. Lakshadweep Islands are situated in

- (a) Arabian Sea
- (b) Palk Strait
- (c) Indian Ocean
- (d) Bay of Bengal

Ans: (a) Gillz mentor e-learning

- 13. India's latitudinal and longitudinal extent measured in degrees are almost the same, but its north-south extent measured in km is greater than its east-west extent. This is due to the fact that
 - (a) longitudes are not parallel lines
 - (b) the distance between latitudes remains the same but the distance between longitudes is greatest at the Equator and nil at the poles where all longitudes join
 - (c) all longitudes with their opposites form great circles
 - (d) the earth is not a perfect sphere

Ans: (b)

Subscribe Now

Subscribe New

- 14. The territorial waters of India extends up to
 - (a) 5 nautical miles
 - (b) 12 nautical miles
 - (c) 15 nautical miles
 - (d) 2 nautical miles

Ans: (b)

- 15. Which of the following States of India do not lie entirely in the Tropical Zone of the Earth?
 - (a) Kerala and Tamil Nadu
 - (b) Gujarat
 - (c) Karnataka



Gillz mentor e-learning BEST PREPARATION WITH US



CLICK HERE TO GET PSPCL MOCK TEST

HURRY UP!

2299

Into osper these real

Assertion test
Secres same 000

Volume Telepitis

ALOO

Alt Dringay Carel Treams

Store Execution Test

Access Secure I Troops & PER

Valuative ST Facility

An Diagraph Color Leading
1003 Drock Leat
2003 Sortion Lest
1003 Topic Write
Ancess All L. Books - PDF
Malanty 12 (books
Subscribe Now

(d) Maharashtra and Andhra Pradesh

Ans: (b)

16. The Indian States which have common borders with Pakistan are

- (a) Gujarat, Himachal Pradesh, Haryana and Jammu & Kashmir
- (b) Gujarat, Jammu & Kashmir, Punjab and Rajasthan,
- (c) Jammu & Kashmir, Haryana, Rajasthan and Punjab
- (d) Jammu & Kashmir, Himachal Pradesh, Punjab and Rajasthan

Ans: (b)

17. Which or the following Indian islands lies between India and Sri Lanka?

- (a) Elephanta
- (b) Rameshwaram
- (c) Nicobar
- (d) Salsette

Ans: (c)

18. The sun rises in Arunachal Pradesh two hours before it does in Dwaraka in Gujarat. This is because the former is

- (a) higher in elevation than Dwaraka
- (b) situated further north than Dwaraka
- (c) situated further east (about 30° longitude) than Dwaraka
- (d) situated about 30 ° east of Dwaraka and the earth rotates from west to east

Ans: (d)

- 19. Which of the Indian states has the maximum number of common borders with other Indian States?
 - (a) West Bengal
 - (b) Madhya Pradesh



Gillz mentor e-learning PREPARATION WITH



- (c) Uttar Pradesh
- (d) Karnataka

Ans: (b)

- 20. Which one of the following lives the three largest states of (in terms of geographical area) in the India correct descending order?
 - (a) Rajasthan, Madhya Pradesh, Maharashtra
 - (b) Uttar Pradesh, Madhya Pradesh, Andhra Pradesh
 - (c) Madhya Pradesh, Maharashtra, Andhra Pradesh
 - (d) Madhya Pradesh, Uttar Pradesh, Rajasthan

Ans: (a)

- 21. One of the states not bisected by the Tropic of Cancer is
 - (a) Odisha
 - (b) Gujarat
 - (c) West Bengal
 - (d) Rajasthan

Ans: (a)

- 22. The southern moat point of Indian territory is in
 - Tamil Nadu (a)
 - (b) Lakshadweep
 - Trivandrum (c)
 - (d) Andaman and Nicobar Islands

Ans: (d)

- 23. Which of the following do not have a common boundary with **Bangladesh?**
 - (a) Meghalaya
 - (b) Mizoram
 - Tripura (c)



Gillz mentor e-learning PREPARATION WITH



499

(d) Arunachal Pradesh

Ans: (d)

24. What is the most important geographic use of the Himalayas to India?

- (a) Prevention of invasions
- (b) Valuable source of timber
- (c) They prevent the monsoons from crossing to the north and also serve as a reservoir of water from which our perennial rivers flow
- They protect India from the icy cold north winds

Ans: (c)

25. Which of the following mountains are the oldest according to geological history?

- (a) Nilgiris
- (b) Satpura Range
- (c) Vindhyas
- (d) Aravalli

Ans: (d)

26. The general physical relief is likely to be the boldest in

- the Himalayan Mountain Complex
- (b) the Indus Ganga Plain
- the Deccan Plateau
- (d) the Central Indian Plateau

Ans: (a)

- The Garo, Khasi and Jaintia hills were formed in the same age as the
 - (a) Himalayas
 - (b) Shiwalik Range
 - (c) Malwa Plateau



Gillz mentor e-learning PREPARATION WIT



1499

(d) Himachal Range

Ans: (c)

28. The Ganga-Brahmaputra Plain widens

- (a) from east to west
- (b) from west to east
- (c) at the middle
- (d) No where





29. The Peninsular Plateau of India extends upto

- (a) Mizo Hills
- (b) Himachal Himalayas
- (c) Assam Valley
- (d) Maghalaya Hills

Ans: (d)



organization from

c of the islands

30. What is the most important characteristic of the islands (Indian) located in the Arabian Sea?

- (a) They are all very small in size
- (b) They are all of coral origin
- (c) They have a very dry climate
- (d) They are extended parts of the mainland

Ans: (b)

31. The main difference between the Eastern Ghats and the Western Ghats is the matter of

- (a) continuity
- (b) proximity of coast
- ending in Nilgiris
- height (d)

Ans: (a)



Gillz mentor e-learning PREPARATION WITH



499

32. The Nilgiris are part of the

- (a) Eastern Ghats
- (b) Western Ghats
- (c) Vindhyachal
- Tamil Nadu Hills

Ans: (b)

- 33. Which of the following is characterized by excessive dampness with a thick growth forest and a variety of wild life?
 - (a) Bhabar
 - (b) Bhangar
 - (c) Tarai
 - (d) Khadar

Ans: (c)

34. Match the following:

List-I

List-II

- A. Kumaon Himalayas
- B. Nepal Himalayas

Teesta

- C. Punjab Himalayas
- Brahmaputra
- D. Assam Himalayas

- 1. Between the Indus and the Sutlei
 - 2. Between the Kali and the
 - 3. Between the Teesta and the
 - 4. Between the Sutlej and the

Kali

Codes:

A

B

(a) 1

(b) 2



Gillz mentor e-learning PREPARATION WITH



499

OIN ONI	LINE MOC	K TEST SE	RIES			
(c) (d)		2 2	3 1	1 3		
Ans: (d)						
as (a) (b) (c) (d) Ans: (a)	Padma Meghna Hugli Swarn Gar	ment PREPAI nga RETO	or e-leation	earni with u	JS MOCK	TEST
(b) (c) (d) Ans: (a) 37. Pa	desert cold areas areas when areas of he nchmarhi Vindhyas Aravallis Nilgiris Satpuras	e there is t eavy rainfa	THE SECTION LESS THE SECTION LESS SECTION I DON'T Valuable 31 Daniel		che range o	9 si Tasima k best on test owne owks - PM

38. A rainshadow region gets

Ans: (d)

- (a) large quantity of rainfall
- (b) rainfall six months in a year
- (c) rainfall all through the year
- (d) scanty or no rainfall

Ans: (d)





CLICK HERE TO GET PSPCL MOCK TEST

HURRY UP!

299
Chity respect these treat as a section feet section feet section feet values as a section feet as

*499
Withing a control residence section less
Microscomme E books a flat
Valudity & Dantity

*599

All Paring to control of Earlies

1003 Section Lest

1003 Section Lest

1003 Section Lest

1003 Section Lest

2003 Section Lest

2004 Section Lest

2005 Sectio

- 39. Which of the following physiographic features of India is 'geologically the oldest?
 - (a) Himalayan Mountain Chain
 - (b) Indus-Ganga Brahmaputra Plain
 - (c) The Peninsular Plateau
 - (d) The Coastal Plains

Ans: (c) Gillz mentor e-learning

- 40. What is the standard time of India with reference to Greenwich Mean Time?
 - (a) 5.5 hours slow
 - (b) 11 hours fast
 - (c) 5.5 hours fast
 - (d) 11 hours slow

Ans: (c)

- 41. The Satpura range is situated between two west flowing rivers, They are
 - (a) Narmada and Luni
 - (b) Narmada and Tapi
 - (c) Tapi and Mahi
 - (d) Mahi and Luni

Ans: (b)

- 42. The Sunderbans are found in
 - (a) The Luni Basin
 - (b) Godavari Delta

- (c) Ganga Delta
- Mahanadi Delta

Ans: (c)

43. The Narmada river originate a in



- (a) Vindhyan Range
- (b) Maikal Range
- (c) Satpura Range
- (d) Mahadeo Range

Ans: (b)

44. The second largest east-flowing Peninsular river is

- (a) Godavari
- Krishna
- (c) Cauvery
- (d) Mahanadi

Ans: (b)

45. The highest point in the Aravalli range is

- (a) Dodabetta
- (b) Anaimudi
- (c) Guru Sikhar
- (d) Panchmarhi

Ans: (c)

46. Ahmedabad is situated on the river bank of

- (a) Sabarmati
- (b) Mahi
- Luni (c)
- (d) Nannada

Ans: (a)



47. The Water Fall with the highest fall in India is the

- (a) Jog Falls, Karnataka
- (b) Courtallam Falls, Tamil Nadu
- (c) Beraghat Falls, Madhya Pradesh
- (d) Ettipotala Falls, Andhra Pradesh



Gillz mentor e-learning BEST PREPARATION WITH US



CLICK HERE TO GET PSPCL MOCK TEST

HURRY UP!

Package 1

Package 3

Child DSDC1 (These foot

Excellente Losot

SUSSILIOU TOST

Materials Transfer

Subscribe Way

499

All Dringaly carel Teams

notes See Street, Lessit.

Access to one E. Irontes e. P. H.

Walnutty Strainting

Title costs a second

599

All Dangan rasid. Exch

STORAGE TO LOCK STANKS

titios: Topio wyse

successful Decides a Differ

Calculate 12 Charles

subscribe New

Ans: (a)				
`		•	•	one with a length
	er 72 km is calle	a tne	giacier.	
(a) H	ispar			
(b) S:	iachen			
(c) B	iafo			
	altaro men	tor e-l	earnir	ng [
Ans: (b)	BEST PREPA	RATION	WITH US	
	nada and Tapi floud Tapi floud and and and and and and and and and an	ow into the		
(b) Pa	alk Strait			
(c) B	ay of Bengal			
(d) G	ulf of Kachchh	499		599
Ans: (a)				
100001640	in Basil	C-11 41	•	
	samudram water	Talls is on the	ie river	
(a) K	rishna			
(b) G	odavari			
(c) M	lahana di			
(d) C	auvery			

Ans: (d)

51. They are people of yellow complexion, oblique eyes, high chick bones, spare hair and medium height," The reference here is to

- (a) Nordic Aryans
- (b) Austrics
- (c) Negroids
- (d) Mongoloids

Ans: (d)



Gillz mentor e-learning BEST PREPARATION WITH US



CLICK HERE TO GET PSPCL MOCK TEST

An Dimput cook Leading
and a finick feet
2000 Section best
1000 feath was
Access All L brokes - Pari
Subscribe Now

- 52. The first range of Himalayas to the North of Ganga Plains is the
 - (a) Satpura Mountains
 - (b) Shiwaliks
 - (c) Garo Hills
 - (d) Khasi Hills

Ans: (b) Gillz mentor e-learning



- (a) Chhota Nagpur Plateau
- (b) Karnataka Coast
- (c) Coromandal Coast
- (d) Malwa Plateau

Ans: (a)

54. Which of the following have almost the same point of beginning?

- (a) Ganga and Indus
- (b) Ganga and Brahmaputra
- (c) Beas and Tapi
- (d) Indus and Brahmaputra

Ans: (d)

- 55. Which of the following rivers makes an estuary?
 - (a) Cauvery
 - (b) Krishna
 - (c) Narmada

(d) Ganga

Ans: (c)

56. The river Damodar ends in

(a) River Ganga



Gillz mentor e-learning BEST PREPARATION WITH US



CLICK HERE TO GET PSPCL MOCK TEST

HURRY UP!

299
Chap experiment for a section feet section feet section (CD)
Valuative Exhaults

499
Alternational rest

599
All bright cost Teams
and Thick Test
200 Section test
they form were
Access All Libroics - PDF
Valuary 12 Floritis
Subscribe Now

- (b) River Hugli
- (c) The Bay of Bengal
- (d) Salt Lake

Ans: (b)

- 57. Which of the following is an east flowing river of the Peninsula?
 - (a) Tapilz mentor e-learning
 - (b) Narmada
 - (c) Mahanadi
 - (d) None of the above

Ans: (c)

- 58. Which of the following group of rivers in India are likely to show the least erosional activity?
 - (a) Himalayan rivers
 - (b) Those rising in the Great Plain of India
 - (c) The thin streams flowing into the Arabian Sea
 - (d) The eastward flowing Peninsular rivers

Ans: (d)

- 59. The youngest rivers in India originate from
 - (a) Eastern Ghats
 - (b) Western Ghats
 - (c) Himalayas
 - (d) Deccan Plateau

Ans: (c)

60. The source of the Brahmaputra is

- (a) Pindari glacier
- (b) A glacier near the Mansarovar Lake
- (c) Somewhere near Tibet



Gillz mentor e-learning BEST PREPARATION WITH US



CLICK HERE TO GET PSPCL MOCK TEST

HURRY UP!

Sales Angles

ackage 3

Child Depart Chief work

50 Section Test

Species and permanent and

Subscribe Now

499

All Dringaly carel Teams

no che sveneta ne al Tresit.

Acres semic l'Aconc e d'Al

Valuation 311 Faulties

Title costs a second

599

All Dangah casar Toca

ERROR Toront Winds

Lance All P. Donales - Day

Calculate 12 Characters

a baselina Nasa

(d) Punjab

Ans: (b)

- 61. Which of the following rivers divides the 'Deccan Tableland' from Central Highland in northern India?
 - (a) Chambal
 - (b) Krishna
 - (c) Godavari
 - (d) Narmada PREPARATION WITH US



Ans: (d)

- 62. Which of the following is not a characteristic of Peninsular rivers?
 - (a) Seasonal flow
 - (b) Meandering tendency often shifting their beds
 - (c) Flow through shallow valleys
 - (d) Little erosional activity

Ans: (b)

- 63. Tochi, Gilgit anet Hunza are tributaries of
 - (a) Ganga
 - (b) Indus
 - (c) Brahmaputra
 - (d) Yamuna

Ans: (b)

64. The right Ganga tributaries of the plain do not include

- (a) Alakananda
- Yamuna (b)
- Son (c)
- (d) Tons

Ans: (a)



Gillz mentor e-learning PREPARATION WITH



499

65. Most rivers flowing west from the Western Ghats do not Corm deltas because of

- (a) lack of eroded material
- (b) the high gradient
- (c) lack of vegetation free area
- (d) low velocity

Ans: (b) Gillz mentor e-learning

66. Which of the following is not a tributary of the Krishna?

- (a) Tungabhadra
- (b) Malaprabha
- (c) Ghataprabha
- (d) Amravati

Ans: (d)

67. India has an endless growing season because

- (a) it experiences the monsoonal type of climate
- (b) the distribution of rainfall is uneven
- (c) temperatures throughout the year are favourable for growth of plants
- (d) its soil is very fertile the greater part being alluvial

Ans: (c)

68. 'October Heat' is caused due to

- (a) the absence of rain
- (b) combination of high temperature and excessive humidity
- (c) dry hot weather

(d) None of the above

Ans: (b)

69. The weather office predicts "depression" over a certain area. It means



- (a) cloudy skies
- (b) atmospheric pressure in that area is lower than that in the surrounding areas
- (c) heavy weather causing a feeling of depression
- (d) low atmospheric pressure over a large area

Ans: (b)

70. Which time of the day is generally the hottest period all over India?

- (a) Noon
- (b) 1 pm
- (c) 3 pm
- (d) One cannot say

Package 3

Ans: (c)

71. The retreating monsoon withdraws itself from

- (a) The west coast to the east coast
- (b) North-East India to the west coast
- (c) The north to the south
- (d) North-West India to Bengal and then to Kerala

Ans: (d)

72. How do dust storms in summer affect the temperature?

- (a) Increase it
- (b) Decrease it
- (c) No effect
- (d) Cannot say

Ans: (b)

73. At which place will you find maximum sunlight in December?

- (a) Kanyakumari
- (b) Pune



Gillz mentor e-learning BEST PREPARATION WITH US



CLICK HERE TO GET PSPCL MOCK TEST

HURRY UP!

299
Chag respect these test
Assertion Test
Access Same Plan
Valuative Telepiths

Al-99
Althorphy and remains 2000 Enter Levil
1000 Section Test
Access Senior I bonks a Par
Valenty Strantles

An Danjah rasar Essans

anda fanck from

2000 Section feet

2000 Section feet

2000 Section feet

Access Aff Lands - Plan

Valuativ 12 Feeths

Subscribe New

- (c) Kolkata
- (d) Leh

Ans: (a)

74. There is heavy rainfall on the western coast of India but very little in the Deccan because

- the Deccan plateau is situated in the rain shadow of the Western Ghats
- (b) the region is bypassed by the south-west monsoons
- (c) lack of high mountains in the Deccan
- (d) of some unknown reason

Ans: (a)

75. Which of the following does not have influence over the climate in India?

- (a) Nearness to Equator
- (b) Presence of Indian Ocean
- (c) Monsoons
- (d) Ocean currents

Ans: (d)

76. The place in India receiving the lowest rainfall is

- (a) Leh
- (b) Jaisalmer
- (c) Bikaner
- (d) Jodhpur

Ans: (a)

- 77. The western disturbances which cause winter rain in India originate in
 - (a) Pakistan
 - (b) Bay of Bengal



Gillz mentor e-learning PREPARATION WITH



- (c) West Asia
- (d) Himalayas

Ans: (c)

78. How do the western disturbances affect the crops in north India?

- (a) They cause heavy damage to the standing crops
- (b) They bring in locusts which destroy the crops
- (c) They are beneficial to the crops by causing winter rain
- (d) They help in keeping the plants warm to some extent in winter

Ans: (c)

79. How do the Central Asian highlands affect the Indian climate?

- (a) The low pressure in these areas intensifies the cold during the winter
- (b) The atmospheric pressure in this region has an effect on the Indian atmosphere in summer
- (c) Dry continental air is blowing towards India throughout
- (d) The atmospheric pressure in this region has an impact on the onset of monsoon in India

Ans: (d)

80. The amount and Intensity of monsoon rainfall is determined by the frequency of

- (a) western disturbances
- (b) dust storms

- (c) cyclones
- (d) tropical depressions

Ans: (d)

81. Rajasthan receives very little rain because



- (a) it is too hot
- (b) there is no water available and thus the winds remain dry
- (c) the monsoons fail to reach this area
- (d) the winds do not come across any barrier to cause the necessary uplift to cool the winds

Ans: (d)

82. Which of the following indicates the types of soil erosion in decreasing order of damage caused In India

- (a) Ravine erosion .and gullies, alkalinity and salinity weeds and water-logging
- (b) Alkalinity and water-logging, ravine erosion and weeds
- (c) Water-logging, weeds, salinity and ravine erosion
- (d) All are equally damaging

Ans: (a)

83. Which of the weathering agents is almost peculiar to the Indian Himalayas?

- (a) Wind
- (b) Glaciers
- (c) Snowfall
- (d) Running water

Ans: (b)

84. Which of the following states has very little alluvial soil?

- (a) Bihar
- (b) Madhya Pradesh

- (c) Tamil Nadu
- (d) Punjab

Ans: (b)

85. The soils of the plains have not been derived



- (a) from the Himalayan rocks
- (b) from the Peninsular rocks
- (c) only from the rocks existing locally
- (d) from material brought by the rivers

Ans: (c)

86. Match the following types of soil and regions where they are found in India:

List-I BEST PREList-II TION WITH US

- A. Alluvial Soils 1. Highland areas of the Plateau
- B. Black Soils 2. Periphery of the Plateau
- C. Red Soils 3. Deccan Lava Tracts
- D. Laterite Soils4. River Basins and Coastal Plains

Codes:

A	В	C	D	
(a) 4	3	1		
(b) 4	2	3. ubscribe N	1	
(c) 1	2	3	4	
(d) 4	3	2	1	

Ans: (d)

87. Which of the following soils is formed under typical monsoonal conditions?

- (a) Black Soils
- (b) Red Soils
- (c) Laterite Soils
- (d) None of these

Ans: (c)



Gillz mentor e-learning BEST PREPARATION WITH US



CLICK HERE TO GET PSPCL MOCK TEST

HURRY UP!

299

This population for a section for the sec

499
Althorphy chall rannon
constants real
roos section test
Access teams I books a flat
Valence B Danthy

599
An Danjan cost Teams
and Thick feet
200 Section best
they from were
Ansess All Librory
Valuaty 12 Houring

88. Which of the following is incorrect?

- (a) Red soils are rich in iron
- (b) Black soils are rich in phosphorus nitrogen and organic matter
- (c) Alluvial soils are rich in potash but poor in phosphorus
- (d) Red soils are suitable for cultivation of pulses and coarse grains

Ans: (b) Gillz mentor e-learning

- 89. Which is the chief characteristic of the soil of the Indo-Gangetic plain?
 - (a) It is derived from Himalayan rocks
 - (b) It is rich in humus
 - (c) It is formed of peninsular rocks
 - (d) It is derived from local rocks

Ans: (a)

- 90. Tropical moist deciduous vegetation la to be found in Sahyadris, north-east plateau of the Peninsula and in the Shiwaliks. Which of the following is not a tree species of this group?
 - (a) Teak
 - (b) Sal
 - (c) Sandalwood
 - (d) Deodar

Ans: (d)

91. The Indo-Gangetic Plains of India are fertile due to

- (a) the heavy and timely rains and forests
- (b) alluvial soils brought by the rivers from the mountains
- (c) hard labour of the farmers over the generations
- (d) better irrigation facilities

Ans: (b)



92. Khaddar soils are found

- (a) in piedmont plains
- (b) in flood plains



Gillz mentor e-learning BEST PREPARATION WITH US



CLICK HERE TO GET PSPCL MOCK TEST

HURRY UP!

Parkage 1

1499

All thought cost frame

.....

Access terms I bronks a filti

Valuative Strengths.

WATER OF STREET

Package 3

599

100 Little Little

.....

ALL CARREST AND ALL CONTRACTOR

Salienty 12 Charles

a baselina Naw

- (c) over low plateaux
- (d) over steep slopes

Ans: (b)

93. "Reserved Forests" are forests

- (a) reserved for hunting
- (b) reserved for commercial exploitation and prohibited for grazing
- (c) reserved for local use
- (d) reserved for growing medicinal herbs

Ans: (b)

94. Black soils are ideal for cultivation of cotton as

- (a) their colour is black
- (b) they can retain moisture
- (c) they are made of lava
- (d) they are found on plateau regions

Ans: (b)

95. A person of mixed European and Indian blood in Latin America is called a

- (a) Mulatto
- (b) Mestizo
- (c) Meiji
- (d) Mau Mau

Ans: (b)

96. Where will you expect to find bamboo growing

- (a) At a great height from sea level
- (b) At a medium height from sea level
- (c) At a very low height from sea level
- (d) There is no such condition; it can grow anywhere



Gillz mentor e-learning BEST PREPARATION WITH US



CLICK HERE TO GET PSPCL MOCK TEST

HURRY UP!

299

Control Care Feet

Assessments

Accurate Same Clair

Validay Tribuiths

Subscribe Now

'499

Alt bringage careful (Samon 2000 Tarrell (1991

consistence E books a PDF

Williamjun rusar Tseame 1003 Direck Desc

1000x Foundwine

School Laborates

subscribe New

Ans: (c)

97. The soils which have supported agriculture for centuries without much manuring or fallowing are

- (a) alluvial and late rite soils
- (b) red and laterite soils
- (c) black and alluvial soils
- (d) laterite and black soils





98. The minimum fore at cover necessary to maintain ecological balance is

- (a) 50% of the total land area
- (b) 40% of the total land area
- (c) 33% of the total land area
- (d) 25% of the total land area

Ans: (c)

99. Which of the following is not a part of the Great Plains?

- (a) Indo-Gangetic Divide
- (b) Ganga Delta
- (c) Assam Valley
- (d) Kerala Coastal Plain

Ans: (d)

100. The Cudappah Ranges lie between

(a) Godavari and Palkonda Range

- (b) Godavari and Jamshedpur
- (c) Palar and Cauvery
- (d) Satpura and Mohadeo-Maikal range

Ans: (a)

101. In our country, the Tropic of Cancer passes through the



- (a) Central part
- (b) Northern part
- (c) Southern part
- (d) Western part

Ans: (a)

102. The tribal population in Andaman and Nicobar Islands belongs to the

- (b) Caucasoids
- (c) Mongoloids
 - (d) Negroids

Ans: (d) ------

Package 2

Package:

103. The bridge of sand and rock in the Palk Strait between India and Sri Lanka is

- (a) Palk Isthmus
- (b) Sri Lanka Bridge
- (c) Adam's Bridge
- (d) Pamban Bridge

Subscribe Now

subscribe New

Ans: (c)

104. Littoral forests occur

- (a) on hills
- (b) along the sea coasts and tidal creeks
- (c) where the rainfall is heavy
- (d) at elevated places

Ans: (b)

105. _____ is not situated on the banks of the Ganga.

- (a) Agra
- (b) Kanpur



Gillz mentor e-learning BEST PREPARATION WITH US



CLICK HERE TO GET PSPCL MOCK TEST

HURRY UP!

Parkago 1

ackage 3

200

Interest Lest

50 Section Lest

Valuation 17 hand by

To the or the Man

499

All Dringals const. Escarce

.....

Access teams I books a file.

Valuation Strengths.

Subscribe Now

599

All Dangah casar Tsan

THE REAL PROPERTY AND ADDRESS OF THE PARTY O

HIGGS Toront West

commodification - PRA

Mahality 12 Charles

subscribe New

IOIN ONLINE MOCK TEST SERIES	
(c) Allahabad	
(d) Varanasi	
Ans: (a)	
106. The largest and the most importation contributing to the country's major is (a) Laterite (b) Alluvial preparation (c) Red (d) Peaty	agricultural production
Ans: (b)	
107. Bhim Tal is a	Package 3
(a) river in West Bengal(b) lake around Nainital(c) strike valley(d) pass in Kashmir	An Dingui cost Tealing 1005 Brock Pest 2005 Section Fest 1005 Franciscos
Ans: (c)	
108. Chandra and Bhaga the two streams	join to f <mark>orm r</mark> iver

- (a) Jhelum
- (b) Indus
- (c) Ravi
- (d) Chenab

Ans: (d)

109. The Yamuna and the Sone are the tributaries of the river

- (a) Jhelam
- (b) Beas
- (c) Ravi
- (d) Ganga



Gillz mentor e-learning BEST PREPARATION WITH US



CLICK HERE TO GET PSPCL MOCK TEST

Package 1

Package 2

mrkene 3

299

Child DSDC1 (These feet

The same of the same

Materials Transition

Subscribe Now

499

All bringing court it comes

STREET BROKEN DESCRI

DUCKS SHOULD BE TASK

Access Senting Educates as PER

Mahelity Straubber.

Subscribe Now

599

All Proposition Color Teach

stores material description

2009 Section Fed

11000 February

and a Paris of the Control of the Co

Mahatan 12 Characters

tabardee New

JOIN ONLIN	NE MOCK TEST S	SERIES	
Ans: (d)			
110. Rive	r is called 'The S	Sorrow of the Benga	1'.
(a) So			
(b) D	amodar		
(c) H	ooghly		
(d) K	osi		
Ans: (b)	illz men	tor e-learn	ning 🔂
111. The	Coromandel Co	oast of India recei	ves good rains fro
cyclo	nic storms in th	e months of	
(a) Fe	ebruary and Marc	h	
(b) Ju	ıly and August		
(c) N	ovember and Dec	<mark>ember</mark>	
(d) N	one of the above	499	599
Ans: (c)			
ascertical	Cabraduia aanna	SAMOSALAMEN 1990	
	Sahyadris comm	ence in house the	
	laharashtra		
(b) K	_		
` /	arnataka ·	Subscribe Now	
(d) G	ujarat		
Ans: (a)			
113. An a	ctive volcano wa	s reported at	India in 1991.
		aman and Nicobar Is	·
` /	liabet Island, Guj		

- Rameshwaram Island, Tamil Nadu
- Mumbai Island, Maharashtra

Ans: (a)

114. The city located on the river Yamuna is

(a) Varanasi



Gillz mentor e-learning PREPARATION WIT



- (b) Lucknow
- (c) Patna
- (d) Agra

Ans: (d)

115. The driest part in India is in

- (a) Jaisalmer (Western Rajasthan)
- (b) Bhatinda (Punjab)
- (c) Darbhanga (Bihar)
- (d) Gandhinagar (Gujarat)

Ans: (a)

116. Jamshedpur city is located at the confluence site of rivers

- (a) Subarnarekha and Korkai
- (b) Ganges and Yamuna
- (c) Kosi and Brahmaputra
- (d) Damodar and Mayurakshi

Ans: (a)

117. The plateau rich in minerals in India is

- (a) Malwa Plateau
- (b) Chhotanagpur Plateau
- (c) Deccan Plateau
- (d) Mysuru Plateau

Ans: (b)

118. A famous hill station in Uttar Pradesh is

- (a) Nainital
- (b) Darjeeling
- (c) Dalhousie
- (d) Kulu

Ans: (a)



Gillz mentor e-learning BEST PREPARATION WITH US



CLICK HERE TO GET PSPCL MOCK TEST

HURRY UP!

Package 1

299

Child Desired Charles Front

50 50 100 100

Votable Principle

Subscribe Now

499

All Dringals const. Escarce

DOCK SHOULD BE THESE

terres terme I bronte e Illai

Valuation Strengths.

Subscribe Now

Package 3

599

100% Drock Sext

STATE SOLLING 1954

seems Aft I Donales - Days

Valuative 12 Characters

Subscribe New

119. Th	he tropical cyclones of the Bay of Bengal ar	re usually called
(a)	Typhoons	Ū
(c)	Depressions	
(d)		
ns: (b)		
	Ottle service and a least service	
120. Th		uns the state of
	ikkim est preparation with us	
	Gandak Kosi RETO GET PSPCL M	
\ /		
	Tista HURRY UPI	
(d)) Brahmaputra	
ns: (c)	299 '499	599
121. Ye	ercaud, a hill station of South India, is situa	ated on the
(a)	Cardamom Hills	
` ') Nilgiris	
	its of theaths Trus Valuative Streetline	
(d)	Lavadi Hills	
ns: (c)	business Now	
122.	State has the biggest area in India.	
	Maharashtra	
(b)		
(c)		
(d)		
	TREE ONLINE COACHING CLICK HERE AND FREE STUD	Y NOTES

Ans: (c)

123. Which of the following cities is not located on a river bank?

- (a) Surat
- (b) Agra



Gillz mentor e-learning BEST PREPARATION WITH US



CLICK HERE TO GET PSPCL MOCK TEST

*299
congression tost
Assessed for test
access some flan
Value v Thanths

499
Alternation feet
100 Section feet
Access Senior Element

2599
All biomatical desires
and a track desir
2000 Section fiest
and a form were
Access All L. books - PLM
Mahatay 12 Floriths
Subscribe Now

- (c) Cuttack
- (d) Mysore

Ans: (d)

124. Marmagao port is linked to the interior by means of cheap transport on rivers

- (a) Zuari and Mandovi
- (b) Bhima and Kalinadi
- (c) Varada and Malaprabha
- (d) Gangawali and Savitri

Ans: (a)

125. Where is Pygmalion Point also known as Indira Point?

- (a) Lakshadweep
- (b) Andman and Nicobar Islands
- (c) Rameswaram
- (d) Point Calimere

Ans: (b)

126. The finest natural harbour in India is

- (a) Chennai
- (b) Mumbai
- (c) Kolkata
- (d) Cochin

Ans: (b)

127. Black cotton soil of the Deccan region of India is associated

with____rocks.

- (a) Volcanic rocks
- (b) Plutonic rocks
- (c) Sedimentary rocks
- (d) Hypabysal rocks



Gillz mentor e-learning BEST PREPARATION WITH US



CLICK HERE TO GET PSPCL MOCK TEST

HURRY UP!

Parkago 1

299

ening respect these trees.

ANY TOTAL RESULT

The second of th

Materials Transition

Subscribe Man

499

All Dangaly covil 1 years

....

Access teams I books a file.

Valuation Strengths.

Subscribe How

Package 3

599

All Danguit Coat Toca

HOOSE ECONO WASSE

transport Aff E. Donalde - PRAF.

Scholing 12 Charles

a baselina Naw

JOIN ONLINE MOCK TEST SERIES Ans: (a) 128. The _____ Lake of India has very high salinity. (a) Sambhar (Rajasthan) (b) Wular (Jammu & Kashmir) (c) Chilka (Odisha) (d) Pulicut (Tamil Nadu) Gillz mentor e-learning Ans: (a) 129. Throughout the Ages the maximum number of streams of people came to India via (a) The western Himalayan passes (b) Tibet (c) The sea (d) The eastern Himalayan passes Ans: (a) 130. The earliest arrivals in India are believed to be Negritos. At which one of the following places are they mainly found now? (a) Punjab (b) Rajasthan (c) Uttar Pradesh (d) Andaman Islands Ans: (d)

131. The highest point of the Nilgiri Hills is

(a) Kalsubai

- (b) Salher
- (c) Doda Betta
- (d) Pushpagiri

Ans: (c)

132. A prominent break in the continuity of the Sahyadris is



Gillz mentor e-learning BEST PREPARATION WITH US



CLICK HERE TO GET PSPCL MOCK TEST

Package 1
Package 2
Package 3

* 299
** 499
** 599
** All Danipay and Frank

ISTROCK DOST

SUBSCIDENT TOO Section Lest

Access Section Lest

Valuates 17 faults

Valuates 17 faults

Valuates 17 faults

Subscribe Now

- (a) Doda Betta (b) Anamudi Peak (c) Anaimalai Hills (d) Palghat Gap Ans: (d) 133. The longest of all the Indus tributaries is the (a) Ravi Z mentor e-learning (c) Chenab (d) Jhelum Ans: (c) 134. The second largest river system in India, next to the Ganga system, is that of____. (a) Godavari (b) Krishna (c) Brahmani (d) Baitarni
- Ans: (a)

- 135. The Tropic of Cancer which passes through India is to/of the equator.
 - (a) at right angles
 - (b) $^{231}\frac{1}{2}$ to the North
 - $(c)^{\frac{23}{2}}$ to the South

(d) 90° to the South

Ans: (b)

136. The Himalayas are considered as _____ type of mountains.

- (a) relief
- (b) submarine



Gillz mentor e-learning PREPARATION WIT



- (c) volcanic
- (d) tectonic

Ans: (d)

137. The famous Naki lake is in

- (a) Nainital
- (b) Mussorie
- (c) Rishikesh
- (d) Pushkar



Ans: (a)

138. The original home of the gypsies was

- (a) Egypt
- (b) Russia
- (c) India
- (d) Persia

Ans: (c)

139. The Himalayan forests include

- (a) European Oak Forests
- (b) Coniferous Forests
- (c) Alpine Vegetation
- (d) All the three

Ans: (d)

140. The river which rises in the Kamarpet hill in Chhotanagpur Plateau of Bihar and called "The River of Sorrow" is











- (a) Mahanadi
- Damodar (b)
- Krishna
- Godavari (d)

Ans: (b)



Gillz mentor e-learning PREPARATION WITH



499

IN UNLINE MUCK TEST SERIES	
141 is known as the Queen of the Arab	ian Sea.
(a) Cochin	
(b) Mumbai	
(c) Mangalore	
(d) Surat	
ns: (a)	
142. The wont affected state of India by the n	n <mark>enace</mark> of sea erosion
is BEST PREPARATION WITH	
(a) Kerala	
(b) Odisha BETTO GETTES POL	
(c) Gujarat	
(d) Andhra Pradesh	
ns: (a)	*F00
143. The smallest Union Territory of India (a)	rea wise) is
(a) Lakshadweep	MOD'S Direck beat
(b) Puducherry	
(c) Daman and Diu	
(d) Dadar and Nagar Haveli	
Subscribe Now	
ns: (a)	
144. The total area of the Republic of Ind	ia is of the order of
•	
(a) 2.2 m;11; and a m 1-m;	

⁽a) 2.3 million sq km

⁽b) 3.3 million sq km

⁽c) 4.3 million sq km

(d) 5.3 million sq km

Ans: (b)

145. Blue Mountain (peak) is located in_____.

(a) Tamil Nadu



Gillz mentor e-learning BEST PREPARATION WITH US



CLICK HERE TO GET PSPCL MOCK TEST

Package 1
Package 2
Packag

An Dimpur Color Tealing
1003 Direck Teal
2003 Section Test
1003 Topic Write
Anxess All I Direcks - Plat
Malanty 12 (britis)
Subscribe New

JOIN ONLINE MOCK TEST SERIES (b) Kerala (c) Mizoram (d) Kamataka Ans: (c) 146. The Khasi and Jaintia Hills are located in____ (a) Arunachal Pradesh (b) Meghalaya Manipur (d) Nagaland Ans: (b) 147. The Mountain Peak located where the Tsangpo-Brahmaputra river takes a hairpin bend from West-East trend to North-South trend is (a) Saramati (b) Shillong (c) Namcha Barwa (d) Karbi Ans: (c) 148. Loktak Lake, a big lake of North East India, is located in (a) Assam

- (b) Arunachal Pradesh
- Manipur (c)
- Tripura (d)

Ans: (c)

149. The Outer Himalayas correspond with

- (a) the Karakoram range
- (b) the Shiwalik range
- (c) the Kailas range



Gillz mentor e-learning BEST PREPARATION WITH US



CLICK HERE TO GET PSPCL MOCK TEST

HURRY UP!

ening respect to work more

SUSSILION TOST

VI. 1775 ... 1775 ... 1775 ... 1775 ... 1775 ... 1775 ... 1775 ... 1775 ... 1775 ... 1775 ... 1775 ... 1775 ...

Subscribe Now

499

Alt Dringaly carel Teams

.....

Access teams I become a file.

Malabity 31 Families

Subscribe How

Package 3

599

TOTAL PARTY TOTAL

ZDO Sertion less

THESE TRACEROSCOSE

perfection of the contract

- (d) the Hindukush range
- Ans: (b)

150. The mangrove forests are present in

- (a) the Eastern Ghats
- (b) the Sunderbans
- (c) the Western Ghats
- (d) the Aravallis



63

151. A rain shadow zone is present in India

- (a) along western flanks of the Aravallis
- (b) along the eastern slopes of the Western Ghats
- (c) along the western slopes of the Eastern Ghats
- (d) along the northern flanks of the Vindhyas

Ans: (b)

152. The Laccadives are an example of

- (a) Islands resulting from submarine earthquakes
- (b) Volcanic Islands
- (c) Coral Islands
- (d) None of the above

Ans: (c)

153. _____ river is sometimes referred to as "Dakshin Ganga".

- (a) Panner
- (b) Godavari

- (c) Krishna
- (d) Cauvery

Ans: (b)

154. The part of India receives maximum insolation.



- (a) northern
- (b) eastern
- (c) western
- (d) southern

Ans: (d)

of natural vegetation in India?

- (a) The Coastal Plains
- (b) The Deccan Plateau
- (c) The Himalayas
- (d) The Ganga Plain

Ans: (c)

Package 2

Package 3

156. The river Tsangpo flows through before entering India?

- (a) Myanmar
 - (b) Pakistan
 - (c) Tibet
 - (d) China

Ans: (c)

Subscribe Now

Subscribe New

157. The Peninsular rivers which do not join the Arabian Sea are

- (a) Narmada and Tapi
- (b) Narmada and Cauvery
- (c) Godavari and Krishna
- (d) Tapi and Cauvery

Ans: (c)

158. The highest peak in India is

- (a) Mt Everest
- (b) Kanchenjunga
- (c) Mt Godwin Austin (K2)



Gillz mentor e-learning BEST PREPARATION WITH US



CLICK HERE TO GET PSPCL MOCK TEST

HURRY UP!

299
congressor constraint
assume for
some some fun
Valuity Trimitis

Subscribe Now

No.

1499

Withingap case! Evans

attory family test

100 - Section Test

cross-some E books a PER

Malelity, S Flantic,

Title costs a second

Package 3

599

2005 Section lest

Access All I books - Plat

a baselina Naw

JOIN ON	LINE MOCK TEST S	<u>ERIES</u>		
(d)	Dhaulagiri			
Ans: (c)				
M	ne two northeaster onsoon winds and on Arakan Yoma and P Garo, Khasi and Jai Barail and Patkai h Khasi and Pegu Yo	cause heavy ra Pegu Yoma Intia hills ills	ins in Assam are	n West
	Iimadri'' is the term	GET PSP	CL MOCK T are known.	
	Siwalik Ranges		Package :	
(c) (d)	Middle Himalayas Greater Himalayas	499	×manique com 4	
71115. (u)	ecanne.000 Ac	roce section test	2003 Section D	
	ne chief coal bearing Siwaliks Gondwanas	g formation in	India is known as t	

(c) Vindhyans

(d) Cuddappahs

Ans: (b)

162. Which one of the following racial groups is popularly known as the Aryans?

- The Proto-Australoids (a)
- The Mediterraneans
- The Brachycephals (c)
- The Nordics (d)

Ans: (d)



Gillz mentor e-learning PREPARATION WI



163. The Indus Valley Civilization was based on the racial stocks of

- (a) Mediterraneans
- (b) Nordics
- (c) Negritos
- (d) None of the above

Ans: (a) Gillz mentor e-learning

164. The maximum percentage of the tribal population in India consists of

- (a) Santhals
- (b) Bhils
- (c) Mundas
- (d) Nagas

Ans: (a)

165. The Bhils and the Kols live

- (a) along the Vindhya ranges
- (b) in the Nilgiris
- (c) in the North-East frontiers of India
- (d) All over India

Ans: (a)

166. In the Andaman Islands live the

- (a) Todas
- (b) Onge
- (c) Gonda

(d) Lepcha

Ans: (b)

167. Where are the Lepchas mainly to be found staying?

(a) Meghalaya



Gillz mentor e-learning BEST PREPARATION WITH US



CLICK HERE TO GET PSPCL MOCK TEST

HURRY UP!

299

Interest the track that

Assertion lest
Access same Plan

Valuable Tabulths

499
Alternative reservations section test
roos section test
Access section I books a Plat
Valuative St Facilities

2009 Section Leafus
2009 Section Lest
2009 Section Lest
1009 Topic Write
Access Alf L. Dooks - Par
Valuaty 12 Footba

- (b) Mizoram
- (c) Sikkim
- (d) Arunachal Pradesh

Ans: (c)

168. The Mopplah are to be found in

- (a) Manipur
- (b) Assam
- (c) Keralast preparation with us
- (d) Andhra Pradesh

Ans: (c)

169. The Abhors are

- (a) an Adivasi tribe in Bastar
- (b) a clan of dacoits
- (c) a tribe of Mongoloid blood
- (d) extinct now

Ans: (c)

170. During which decade did the population record a negative growth rate?

- (a) 1921-31
- (b) 1911-21
- (c) 1941-51
- (d) 1931-41

Ans: (b)



171. In which area are Zoroastrians concentrated?

- (a) Tamil Nadu
- (b) Andhra Pradesh
- (c) Maharashtra
- (d) Madhya Pradesh



Gillz mentor e-learning BEST PREPARATION WITH US



CLICK HERE TO GET PSPCL MOCK TEST

HURRY UP!

Package 1

ackage 3

299

Child DSDC1 (These foot

SUSSELLOR LOST

er ere out on

Subscribe Now

499

All Douglay const. I some

DOCK SHOULD BE THESE

Access to one E. Irontes e. P. H.

Walnut W. S. F. Burther,

Subject to a second

599

All Dangah Casar Tsan

......

titios: Topio wese

Access All E. Dandos - Phillips

Calculate 12 Characters

a based has bloom

Ans: (c)

172. Which of the following is wrongly matched?

- (a) Shompens Andaman and Nicobar
- (b) Minicoy Lakshadweep
- Khasi Mizoram (c)
- Garo Chhatisgarh

Gillz mentor e-learning Ans: (d)

173. In which of the following states would you not find Bhils?

- (a) Gujarat
- (b) Karnataka
- (c) Madhya Pradesh
- (d) Uttar Pradesh

Ans: (d)

174. Where would you find Oraon, Munda, Santhal, Gonds and Asurs?

- (a) Chhattishgarh
- (b) Andhra Pradesh
- (c) Mahrashtra

(d) Jharkhand

Ans: (d)

175. Among the following the most urbanised community in India is

(a) Muslim

- (b) Hindu
- (c) Parasi
- (d) Gujarati

Ans: (c)

176. Nanda Devi peak forms a part of



Gillz mentor e-learning BEST PREPARATION WITH US



CLICK HERE TO GET PSPCL MOCK TEST

HURRY UP!

Package 1
Package 2
P
299
Althorpaycov Panis
Decrease Feet

All Dimput colds Lealing
and American Lealing
2005 Section Lest
20

- (a) Assam Himalayas
- (b) Kumaon Himalayas
- (c) Nepal Himalayas
- (d) Punjab Himalayas

Ans: (b)

- 177. What is the correct sequence of the riven Godavari, Mahanadi, Narmada and Tapi in the descending order of their lengths?
 - (a) Godavari Mahanadi Narmada Tapi
 - (b) Godavari Narmada Mahanadi Tapi
 - (c) Narmada Godavari Tapi Mahanadi
 - (d) Narmada Tapi Godavari Mahanadi

Ans: (b)

178. Consider the following animals of India:

1. Crocodile 2. Elephant

Which of these is/are endangered species?

- (a) Only 1
- (b) Only 2
- (c) Both 1 and 2
- (d) Neither 1 nor 2

Ans: (c)

179. The first cement factory was built in India in 1904 at

- (a) Ranchi
- (b) Hazaribagh
- (c) Chennai
- (d) Hyderabad

Ans: (c)



Gillz mentor e-learning BEST PREPARATION WITH US



CLICK HERE TO GET PSPCL MOCK TEST

HURRY UP!

299

Christopher Assessment

Assessmented

Valuative Education

All Dangay card Trains

2007 Innel feet

1007 Section Test

Access Same I books a PDI

Valebry B Flamble

599

All bright cost Tealing

1003 forces teal

2003 Section test

1003 force were

Access All Libroits

Valuary 12 Libroits

Subscribe Now

180. The first shore based integrated steel project in India is coming up at

- (a) Ernakulam
- (b) Tuticorin
- (c) Visakhapatnam
- (d) Mangalore

Ans: (c) Gillz mentor e-learning

- 181. The first coal mine in India
 - (a) Dhanbad
 - (b) Jharia
 - (c) Raniganj
 - (d) Asansol

JRRY UP

Ans: (c)

182. What is Obra?

- (a) Copper project in Rajasthan
- (b) Super thermal power project in Uttar Pradesh
- (c) Atomic power plant at Kalpakkam
- (d) Hydroelectric project in Uttar Pradesh

Ans: (b)

183. Geothermal energy may serve as an important source of energy in

- (a) The Konkan Coast
- (b) Ladakh District
- (c) Aravalli Hills

(d) Narmada Valley

Ans: (b)

184. The State having the maximum number of oil wells on its land portion is



- (a) Gujarat
- (b) Maharashtra
- (c) Assam
- (d) Bihar

Ans: (a)

185. The advantage of micro-hydel projects is that they

- (a) make use of water of the perennial hill streams and irrigation canals
- (b) prevent flash floods
- (c) save water
- (d) involve less cost

Ans: (d)

Package 2

Package 3

- 186. Which of the following is a wrong combination of location and hydroelectric projects undertaken by the NHPC?
 - (a) Baira Siul-Himachal Pradesh
 - (b) Salal-Jammu and Kashmir
 - (c) Loktak-Sikkim
 - (d) Devi Ghat-Nepal

Subscribe Now

Subscribe Nov

Ans: (c)

- 187. Which industry provides jobs to the maximum number of people?
 - (a) Iron textiles
 - (b) Cotton textiles
 - (c) Sugar industry

(d) Tea processing

Ans: (b)

188. Which of the following is not an international airport?

(a) Palam



Gillz mentor e-learning BEST PREPARATION WITH US



CLICK HERE TO GET PSPCL MOCK TEST

HURRY UP!

299
Christopher Lack Foot
As Care & Lost
As Service Some Clin
Valuate - 17 booths

499
All Dangay Carel Transactions from Section Test
Access Sentire E bones a PLP
Validity St Fauths.

All Dissipational Teams
1003 Dissipation Leafus
2003 Section Lest
1003 Topic Wise
Access All L Dissipation
Valuative 12 Charities
Subscribe New

- (b) Dum Dum
- (c) Meenambakkam
- (d) Ahmedabad

Ans: (d)

189. India has the world's highest road which connects

- (a) Leh and Srinagar
- (b) Leh and Manali
- (c) Srinagar and Jammu
- (d) Sikkim and Darjeeling

Ans: (b)

190. Where is Arvi earth station for satellite communication?

- (a) Uttar Pradesh
- (b) Tamil Nadu
- (c) Maharashtra
- (d) Gujarat

Ans: (d)

191. Where was India's rocket launching station set up?

- (a) Sriharikota
- (b) Arvi
- (c) Thumba
- (d) Port Blair

Ans: (c)

192. The first nuclear reactor of India is named

- (a) Urvashi
- (b) Apsara
- (c) Kamini
- (d) Rohini

Ans: (b)



Gillz mentor e-learning BEST PREPARATION WITH US



CLICK HERE TO GET PSPCL MOCK TEST

HURRY UP!

Parkago 1

299

Child Design Children Level

SCINNELLION LOST

Valuable 17 builties

Subscribe Man

499

Alt Dringaly carel Teams

DOCK SHOULD BE THESE

Access territor II bronnes e III.II

Valuation Strengths.

Subscribe Now

Package 3

599

1000 - Direck Seven

Same All P. Breeder - Day

Calculate 12 Charles

subscribe New

193. Which one of the following shipyards makes warships for the Indian Navy?

- (a) Cochin Shipyard, Cochin
- (b) Hindustan Shipyard, Visakhapatnam
- (c) Mazagaon Dock, Mumbai
- (d) Garden Reach Workshop, Kolkata

Ans: (c) Gillz mentor e-learning

- G
- 194. India provides ideal conditions for air travel because
 - (a) it is a vast country
 - (b) it has a huge population
 - (c) its climatic conditions are favourable
 - (d) it has extensive mountain tracks

Ans: (c)

- 195. Which one of the following towns is not situated along the Grand Trunk Road?
 - (a) Allahabad
 - (b) Lucknow
 - (c) Agra
 - (d) Kanpur

Ans: (b)

- 196. The commodity which accounts for the maximum volume of goods transported by the railways in India is
 - (a) iron and steel
 - (b) coal

- (c) mineral oil
- metallic ores (other than iron ore)

Ans: (b)

197. Wheels and exles for railways are produced



IOIN ONLINE MOCK TES	T SERIES	
(a) at Bengaluru		
(b) at Chennai		
(c) at Varanasi		
(d) Nowhere in Indi	ia	
Ans: (a)		
(b) Godavari	wing is not a navigable of each learn with	
Ans: (d)	UKKILUP	Professor
199. Match the following	ng inland waterways a	nd the areas served
by them:	499	599
List-I	List-II	
A. Backwaters	1. Goa	
B. Buckingham Canal	2. Ke	rala when the same and the same
C. Cumbarjua Canal Pradesh	Subscribe Now 3.	Tamil Nadu and Andhra
Codes:		

A

(a) 1

(b) 2

В

(c) 2

3

(d) 1

Ans: (b)

200. The National highways system is the responsibility of



Gillz mentor e-learning PREPARATION WITH



499

- (a) State Governments
- (b) Central Government
- (c) A special Roads Authority
- (d) State and Central Government

Ans: (b)

201. How many major ports are there on the east coast of India?

- (a) 631112 mentor e-learnin
- (b) 4 BEST PREPARATION WITH US
- (c) 3
- (d) 5 HERE TO GET PSPCL MOCK TEST

Ans: (a)

202. Which is the croup of languages spoken by the largest number of people in India?

- (a) Indo-Aryan
- (b) Dravidian
- (c) Austro-Asiatic
- (d) Sino-Tibetan

Ans: (a)

Subscribe Now

Subscribe Nov

203. To which group do belong?

- (a) Negritoes
- (b) Proto-Australoids
- (c) Mongoloids
- (d) Western Brachycephals

Ans: (b)

204. The Periyar Game Sanctuary in Kerala is renowned for

- (a) tiger
- (b) lion
- (c) wild elephant



Gillz mentor e-learning PREPARATION WIT



- (d) spotted deer
- Ans: (c)

205. Which sanctuary has been selected as an alternative home for the Indian lion?

- (a) Bandipur Sanctuary (Karnataka)
- (b) Ghana Sanctuary (Bihar)
- (c) Periyar Sanctuary (Kerala)
- (d) Chandra Prabha Sanctuary (UP)



Ans: (d)

206. In which of the following areas is Konkani spoken as the local language?

- (a) Kerala and Karnataka
- (b) Maharashtra and Goa
- (c) Odisha and West Bengal
- (d) Andhra Pradesh

Ans: (b)

207. Where do Birhors live?

- (a) Chhattishgrah
- (b) Assam
- (c) Nagaland
- (d) Tamil Nadu

Ans: (a)

208. In general it la observed that the rate of population growth

has been_____in the densely populated areas compared to sparsely populated areas.

- (a) Low
- (b) High
- (c) Negligible



Gillz mentor e-learning BEST PREPARATION WITH US



CLICK HERE TO GET PSPCL MOCK TEST

HURRY UP

Package 1

Package 3

ening bestern check the

Excellence Bost

SUSSITION TOST

Materials Transition

Subscribe Now

499

All Dringaly Carel Technical

Access Section II broades a PERF

Walnutty Strengths.

Subject to a second

599

All Danjah Gast Tsan

100000

HIDOX Toron West

Succession of the Deputies - 47597

Calculate 12 Characters

a baselina Naw

(d) Almost the same

Ans: (a)

- 209. After which one of the following tribes of India has a supercontinent of ancient geological history of the world been named?
 - (a) Santhals
 - (b) Khonds mentor e-learning
 - (c) Bhilsest preparation with us
 - (d) Gonds

Ans: (d)

210. Where is the Black Pogoda?

- (a) Konark
- (b) Khajuraho
- (c) Madurai
- (d) Egypt

Ans: (a)

- 211. Mudumalai Sanctuary famous for elephants and deer is situated in
 - (a) Assam
 - (b) Gujarat
 - (c) Tamil Nadu
 - (d) Karnataka

Ans: (c)

- 212. Which of the following combinations of riven and cities situated on their banks is wrong?
 - (a) Lucknow Gomati
 - (b) Ayodhya Saryu
 - (c) Badrinath Alaknanda



Gillz mentor e-learning BEST PREPARATION WITH US



CLICK HERE TO GET PSPCL MOCK TEST

HURRY UP:

299

This peak for these feet

The first Lose

Ad Serrior Lose

Accuse Seame CER

Valuable Telepithe

499
Althopaycovi ryana
2000 Eanol feel
1000 Section Feel
Access Same E books a film
Valudity 3 Flanting

XII Dangah rakit Tsams Juna Brack Test 2005 Section Fest 1005 Form Write Anness All L. Danks - PDF Valuativ 12 Formits Subscribe Now

(d) Vijayawada – Narmada

Ans: (d)

213. The Bhutia group of languages does not include

- (a) Laddakhi
- (b) Tibetan
- (c) Lepcha
- (d) Sherpa





214. Economically the most important forests of India are

- (a) Tidal forest
- (b) Thorn forest
- (c) Evergreen forest
- (d) Tropical deciduous forest

Package 3

599

Ans: (d)

215. A few showers of rain during the months of December and January are beneficial to the rabi crops because they

- (a) make the plant strong
- (b) protect the crops from frost
- (c) cause fall in temperature
- (d) provide moisture for the germination of seeds

Ans: (b)

216. The correct sequence of the eastward flowing rivers of the penisular India from north to south is

- (a) Subarnarekha, Mahanadi, Godavari, Krishna, Pennar, Cauvery and Vaigai
- (b) Subarnarekha, Mahanadi, Krishna, Godavari, Cauvery, Vaigai and Pennar
- (c) Mahanadi, Subarnarekha, Godavari, Krishna, Cauvery, Pennar



Gillz mentor e-learning BEST PREPARATION WITH US



CLICK HERE TO GET PSPCL MOCK TEST

HURRY UP!

299

Image period a task area?

Assume the Lost

Assume Summe Plan

Valuable Telepoths

499
Alternational reservance from Section Test
Access Section Test
Access Section I Danks a Plan
Mahality II Dankta

599
All Danjah Gast Technic
and Entick Test
200) Section Dest
time from were
Access All Chaoks - Plat
Vallativ 12 Claritis
Subscribe Now

and Vaigai

(d) Mahanadi, Subarnarekha, Krishna, Godavari, Cauvery, Vaigai and Pennar

Ans: (a)

217. The main hydroelectric power potential of the Indus river system lies in India and not in Pakistan because

- (a) the need for hydroelectric power is greater in India than the Pakistan
- (b) India has superior technology to develop hydroelectric power
- (c) India has a greater labour force to develop hydroelectric power
- (d) the mountain stages of these rivers lie in India

Ans: (d)

Package 2

ackage 3

218. Which multipurpose project was taken up first of all after independence?

- (a) Bhakra Nangal Project
- (b) Damodar Valley Project
- (c) Kosi Project
- (d) None of these

Subscribe Now

Subscribe New

Ans: (b)

219. Which of the following states is the "Sugar Bowl" of India?

- (a) Uttar Pradesh
- (b) Himachal Pradesh
- (c) Tamil Nadu
- (d) Andhra Pradesh

Ans: (a)

220. Which of the following are not kharif crops?

- Bajara and Maize
- (b) Rice and Jowar



Gillz mentor e-learning PREPARATION WI



1499

- (c) Sugarcane and Groundnut
- (d) Barley and Mustard

Ans: (d)

221. The world's longest masonry dam is

- (a) Hirakud
- (b) Bhakra Nangal
- (c) Nagarjuna Sagar
- (d) Aswans t preparation with us



Ans: (a)

222. The Koal Project is aimed towards

- (a) irrigation
- (b) drainage and power generation
- (c) power generation and load control
- (d) irrigation, flood control and power generation

Ans: (d)

223. The Farakka Project la mainly aimed towards

- (a) irrigating more land in West Bengal
- (b) utilizing maximum of Ganga water
- (c) preserving the port of Kolkata
- (d) production of electricity

Ans: (c)

224. Which is India's largest multipurpose river valley project?

(a) Bhakra Nangal

- (b) Damodar Valley
- Nagarjunasagar
- Thungabhadra

Ans: (a)



Gillz mentor e-learning PREPARATION WITH



499

225. Mahi Project will greatly benefit

- (a) Maharashtra
- (b) Punjab
- (c) Gujarat
- (d) Uttar Pradesh

Ans: (c)

226. Which of the following projects is administered by more than one State?

- (a) Nagarjunasagar
- (b) Kosi
- (c) Hirakud
- (d) Tungabhadra

Ans: (d)

227. Which region in India is known as the 'Rice Bowl of India'?

- (a) Indo-Gangetic Plain
- (b) Krishna-Godavari Delta region
- (c) North-East region
- (d) Kerala and Tamil Nadu

Ans: (b)

228. The States involved In the Dandakaranya Project are

- (a) Uttar Pradesh, Maharashtra and Karnataka
- (b) Karnataka, Andhra Pradesh and Tamil Nadu
- (c) Odisha, Madhya Pradesh, and Andhra Pradesh
- (d) Kerala, Tamil Nadu, Andhra Pradesh

Ans: (c)

229. Match the following:

List-II List-II



Gillz mentor e-learning BEST PREPARATION WITH US



CLICK HERE TO GET PSPCL MOCK TEST

HURRY UP!

Packago 1

Package 5

ening position care a sect

50 Set Don Lest

Sections Source, PEO

Valuable Principle

Subscribe Man

499

All Dringaly Carol Toward

OCC SOCTION TEST

Accessor territor II Territor e ITAT

Valuation Strengths.

Subjection Brown

599

100 a Direk Test

2005 Section lost

coss All Educio - PDF

Walleting 12 Characters

a based has bloom

A. Beas Project

- 1. Krishna
- B. Nagarjunasagar Dam
- 2. Godavari

C. Ukai Project

3. Bhagirathi

- D. Pochampad Project
- 4. Tapi

E. Tehri Project

5. Pong Dam

Codes:

les. Gillz mentor e-learning



(b) 5

- 4
- 2

- (c) 5
- 1
- 2 Pucknage 2
- 5

(d) 1

4

3

2

5

Ans: (b)

230. Which of the following hydro-electric stations is situated in Uttar Pradesh?

- (a) Mayurakshi
- (b) Rihand
- (c) Kangsabati
- (d) Hirakud

Ans: (b)

231. Hidkal Dam is on the river

- (a) Krishna
- (b) Cauvery

- (c) Pennar
- (d) Ghataprabha

Ans: (d)

232. The multipurpose project irrigating maximum area in India



is

- (a) Beas
- (b) Bhakra Nangal
- (c) Damodar Valley
- (d) Hirakud

Ans: (d)

233. The Rajasthan Canal (now called the Indira Gandhi Canal) draws its water from the

- (a) Yamuna
- (b) Chambal
- (c) Sutlej
- (d) Sutlej and Beas

Ans: (d)

234. Canal irrigation la moat Important in north India because the

- (a) soil is porous
- (b) level of underground water is high
- (c) sources of the canals are the perennial rivers
- (d) regions is densely populated

Ans: (c)

235. The first marine sanctuary in India, having within its bounds coral reefs, mollusca, dolphins, tortoises and various kinds of sea birds, has been established in

(a) Sundarbans

- (b) Chilka Lake
- (c) Gulf of Kachchh
- (d) Lakshadweep

Ans: (b)





CLICK HERE TO GET PSPCL MOCK TEST

HURRY UP!

299

Into experiment and a section for the section for the section for the section Section for the section Sec

499
Alternative and reserve and their reserve and Florida and feel and their reserve and Florida and F

2599
All Danjub cost Teaths
1005 Direck Test
2005 Section Test
1005 Toron West
Access All I. Danker - Plat
Malauty 12 February
Subscribe New

236. Gypaum is round in

- (a) Rajasthan
- (b) Odisha
- (c) Assam
- (d) Madhya Pradesh

Ans: (a)

237. In India, diamonds are found at

- (a) Panna (MP) REPARATION WITH US
- (b) Golkonda (AP)
- (c) Khetri (Rajasthan)
- (d) None of these

Ans: (a)

Package 2

Package 3

238. The Himalayan region is poor in mineral resources because

- (a) it is made up of crystalline rocks
- (b) displacement of rock strata has disturbed the arrangement of rocks and made it complex
- (c) the climatic conditions are not suitable for exploitation of minerals
- (d) the terrain makes exploitation of minerals difficult and very costly due to transport difficulties

Ans: (b)

239. Where in India is mica mined?

- (a) Nasirabad (Rajasthan)
- (b) Gaya (Bihar)

- (c) Nellore (Andhra Pradesh)
- All the above (d)

Ans: (d)

240. Which of the following is associated with the recent discovery



of tungsten by the Geological Surveyor India?

- (a) Agucha in Rajasthan
- (b) Thar Desert in Rajasthan
- (c) Tuensang in Nagaland
- (d) Sirohi in Rajasthan

Ans: (d)

241. What is Bailadila famous for?

- (a) Bauxite PREPARATION WITH US
- (b) Iron ore
- (c) Copper REIO GERSPOLMOCATES
- (d) Coal

Ans: (b)

Package 2

Package:

242. India has eight coastal states but more than half the sea salt is made along the Gujarat coast because

- (a) Gandhiji started the salt movement in Gujarat
- (b) Low rainfall and relative humidity are ideal for the production of salt through evaporation of sea water
- (c) Kandla port exports salt
- (d) The salinity of sea water is very high near the Gujarat coast

Ans: (b)

243. Gondwana coalfields are found in

- (a) Assam
- (b) Madhya Pradesh
- (c) Meghalaya

Jammu and Kashmir (d)

Ans: (b)

244. Which central government agency is responsible for the mapping and exploration of minerals?



- The Geological Survey of India
- (b) Surveyor General of India
- National Mineral Development Corporation Ltd
- **Indian Bureau of Mines**

Ans: (a)

245. What is Gomia in Jharkhand famous for?

- (a) Coal fields
- (b) Manganese mines
- (c) Fertilizer plant
- (d) Explosives factory

Ans: (d)

246. India's forest sponge iron plant is at

- (a) Kothagudam
- (b) Kurnool
- (c) Cuddappah
- (d) Kavaratti

Ans: (a)

247. The Indian city famous for glass bangle industry is

- (a) Lucknow
- (b) Sikandrabad
- Firozabad (c)
- (d) Agra

Ans: (c)



248. The first machine made paper was manufactured

- (a) in 1870 near Kolkata
- (b) in 1903 in Mumbai
- (c) in 1910 at Delhi
- (d) After independence



Gillz mentor e-learning BEST PREPARATION WITH US



CLICK HERE TO GET PSPCL MOCK TEST

HURRY UP!

Package 1

Package 3

299

Child DSDC1 (These foot

50 Section Test

Secretary Seatons, Fill II

Automate 13 months

The relies were

499

All Dringaly carel Teams

O'CO SHOUSTON THESE

Access to one E. Irontes e. P. H.

Midwitte Strautter

Subscribe How

599

All Dungate Gast. Escan

EFFOR Toron Wilson

Service All P. Donalds - David

Calculate 12 Characters

a baselina Nasa

Ans: (a)

249. The first cotton mill was set up at Fort master in Kolkata in

- (a) 1919
- (b) 1926
- (c) 1818
- (d) 1854

Ans: (c) Gillz mentor e-learning



250. HMT industries are set up at

- (a) Kalamassery
- (b) Hyderabad and Bengaluru
- (c) Pinjore and Ajmer
- (d) All of the above

Package 3

Ans: (d)

251. The nuclear power plant in India which will provide power mainly for agriculture is located at

- (a) Kalpakkam
- (b) Narora
- (c) Kota

(d) Tarapur

bacribe Nov Subscribe Nov

Ans: (b)

252. The first fertilizer plant was set up at

- (a) Nangal (Punjab)
- (b) Sindri (Bihar)

- (c) Alwaye (Kerala)
- (d) Trombay (Maharashtra)

Ans: (b)

253. Penicillin is produced at

(a) Bengaluru



Gillz mentor e-learning BEST PREPARATION WITH US



CLICK HERE TO GET PSPCL MOCK TEST

HURRY UP!

| Package 2 | Pack

An Diagnorosal Teams
and Track Teat
2009 Section Dest
1009 Tours wise
Access All I Books - Par
Valuaty 12 Feaths

- (b) Alwaye
- (c) Poona
- (d) Pimpri

Ans: (d)

254. Tanks are manufactured at

- (a) Kanpur
- (b) Chittaranjan
- (c) Perambur PREPARATION WITH US
- (d) Avadi

Ans: (d)

255. Passenger and merchant ships are constructed at

- (a) Mazagaon Docks
- (b) Hindustan Shipyard at Visakhapatnam
- (c) No place; the Indian docks only make navy ships
- (d) Goa shipyard

Ans: (b)

256. Railway passenger coaches are manufactured at

- (a) Varanasi
- (b) Chittaranjan
- (c) Perambur
- (d) Kolkata

Ans: (c)

257. The Bokaro steel plant has been set up with the assistance of

- (a) Former USSR
- (b) UK
- (c) USA
- (d) Germany

Ans: (a)



Gillz mentor e-learning BEST PREPARATION WITH US



CLICK HERE TO GET PSPCL MOCK TEST

HURRY UP!

Package 1

299

error respect to their root

SUSSITION TOST

Votable Principle

Subscribe Now

499

Alt Douglay cover 1 source

DOCK SHOULD BE THESE

Accessor territor II Territor e ITAT

Valuation Strengths.

Subscribe Now

Package 3

599

1000 a Direck Desch

2009 Sertion Less

THESE TRACEROSSEC

increased and reserved and increased

alighty 12 changing

Subscribe New

258. The first Alumina plant in India is situated at

- (a) Kiriburu (Jharkhand)
- (b) Ratnagiri (Maharashtra)
- (c) Sirpur (Andhra Pradesh)
- (d) Korba (Madhya Pradesh)

Ans: (d)

259. The major thermal power station fed on natural gas is at

- (a) Lunejest preparation with us
- (b) Trombay
- (c) Naharkatiya
- (d) Digboi

Ans: (c)

Package 2

Package 3

260. Which one of the following east flowing rivers of India has rift valley due to down warping

- (a) Damodar
- (b) Mahanadi
- (c) Sone
- (d) Yamuna

Subscribe Now

Subscribe Nov

Ans: (a)

261. 'Saddle peak' the highest peak of Andaman and Nicobar islands is located in

- (a) Great Nicobar
- (b) Middle Andaman
- (c) Little Andaman

(d) North Andaman

Ans: (d)

262. The Alamatti is on the river

(a) Godavari



Gillz mentor e-learning BEST PREPARATION WITH US



CLICK HERE TO GET PSPCL MOCK TEST

HURRY UP!

299

Chapter Charles Food

Aschiele Eost

So Section Test

Section Summerful

Valuates Tribuiths

499
Althorphy cost review
2003 Section Test
1003 Section Test
Access Section I Books a PDF
Maledity B Dignthy

599
All bright cost Teams
and Thick Test
200 Section test
they form were
Access All Libroics - PDF
Valuary 12 Floritis
Subscribe Now

- (b) Cauvery
- (c) Krishna
- (d) Mahanadi

Ans: (c)

263. Which of the following is not renowned for the manufacture of silk?

- (a) Bhagalpur (Bihar)
- (b) Srinagar (Jammu and Kashmir)
- (c) Moradabad (Uttar Pradesh)
- (d) Mysore (Karnataka)

Ans: (c)

264. India has one land-locked and protected port which is at

- (a) Paradeep
- (b) Chennai
- (c) Kolkata
- (d) Visakhapatnam

Ans: (d)

265. The air transport industry was nationalized in the year

- (a) 1953
- (b) 1950
- (c) 1948
- (d) 1947

Ans: (a)

- 266. Which one of the following rivers thrice forks into two streams and reunites a few miles farther on, thus forming the islands of Srirangapatanam, Sivasamudram and Srirangam?
 - (a) Cauvery
 - (b) Tungabhadra



Gillz mentor e-learning BEST PREPARATION WITH US



CLICK HERE TO GET PSPCL MOCK TEST

HURRY UP!

Package 2
Packag

All Dissipate color Technical and a track feet 2009 Section Lest 1009 Section Lest 1009 Section Wise Access Add Dissipate 12 February 12 F

- (c) Krishna
- Godavari (d)

Ans: (a)

267. The port commanding the largest hinterland in India is

- (a) Mumbai
- (b) Kandla
- mentor e-learning (c) Kolkata
- Chennai



Ans: (c)

268. The EEZ (Exclusive Economic Zone) of India is

- (a) 12 miles
- (b) 360 km
- (c) 140 km
- (d) None of these

Ans: (b)

269. The satellite construction centre in India is at

(a) Peenya

- (b) Sriharikota
- (c) Thumba
- (d) Bengaluru

Ans: (a)

270. Where is the MIG engine manufactured in India?

- (a) Koraput
- (b) Bengaluru
- (c) Ozarest preparation with us
- (d) Hyderabad

Ans: (a)

271. Which of the following Railway zones and their

- Headquarters is not correct?

 (a) North-Eastern-Gorakhpur
- (b) South-Central-Hyderabad
- (c) Eastern-Kolkata
- (d) Western-Mumbai

Ans: (b)

272. Lac is secreted by

- (a) trees like rubber
- (b) certain kinds of birds
- (c) some animals
- (d) a certain type of insect which feeds on the saps of trees such as Palas, Ber and Kusum

Ans: (d)

273. Lac is used in making

- (a) Gramophone records
- (b) Varnish
- (c) Sealing wax and lithographic ink



Gillz mentor e-learning BEST PREPARATION WITH US



CLICK HERE TO GET PSPCL MOCK TEST

HURRY UP!

*499
All transpay const reserved to the Section Test
Access Samue E houses of Ell'
Mahality & Families

2599

All Danjan color Technic

and Thinck Front

2005 Section Dest.

1005 From Write

Access All L Danks - PDV

Vollativ - 12 Tennitis

Subscribe Now

(d) All the above

Ans: (d)

274. The chief competitor of India in the field of lac is

- (a) Thailand
- (b) The United States of America
- (c) Japan
- (d) China z mentor e-learning





275. Mumbai High refers to the

- (a) Greater Mumbai area
- (b) Highest place in Mumbai
- (c) Slopes of Western Ghats
- (d) Oil field below seabed off Mumbai island

Ans: (d)

276. All example of a mineral occurring as layers in sedimentary rocks is

- (a) lignite
- (b) gold
- (c) lead
- (d) tin

Ans: (a)

277. Which city is served by Diamond Harbour?

(a) Mumbai



- (b) Visakhapatnam
- (c) Kolkata
- Rangoon (d)

Ans: (c)



Gillz mentor e-learning PREPARATION WITH



499

278. Operation Flood refers to

- (a) Blue revolution
- (b) Green revolution
- (c) White revolution
- (d) All the three

Ans: (c)

279. In the agricultural resources, cereals comprise

- (a) rubber, oil seeds, groundnut
- (b) cotton, Jute, hemp
- (c) tea, coffee, cocoa
- (d) rice, wheat, millets

Ans: (d) ------

ackage 2

ackage :

280. 'Black Gold' refers to

- (a) Coal
 - (b) Petroleum
 - (c) Gold
 - (d) Diamond

Ans: (b)

Subscribe Nov

Subscribe Nov

281. Ganges, Brahmaputra, Mahanadi, Cauvery, Narmada, Godavari and Krishna are extensive areas of

- (a) Inland fisheries
- (b) Estuarine fisheries
- (c) Coastal fisheries
- (d) Deep sea fisheries

Ans: (a)

282. The National Geophysical Research Institute is located in

- (a) Pilani
- (b) Goa



Gillz mentor e-learning BEST PREPARATION WITH US



CLICK HERE TO GET PSPCL MOCK TEST

HURRY UP!

299
concessor assessed
assessed tost
seems some 000

Subscribe Now

Package 2

499

Alternaphy and reserved attractance test massessment test

Subject to a second

Package 3

All Dissipations 1 see

2005 Section Fest. 1005 Tourn west

Valuative 12 Country

Subscribe New

- (c) Lucknow
- (d) Hyderabad

Ans: (d)

283. The Institute of Petroleum Reservoir Studies is located in

- (a) Ahmedabad
- (b) Badodara
- (c) Kolkata mentor e-learning
- (d) Lucknow PREPARATION WITH US



Ans: (a)

284. The four important ports of the West Coast of India, from South to North, in that order, are

- (a) Kandla, Mumbai, Goa, Cochin
- (b) Goa, Mumbai, Cochin, Kandla
- (c) Mumbai, Kandla, Goa, Cochin
- (d) Cochin, Goa, Mumbai, Kandla

Ans: (d)

285. For transporting large quantities of crude oil on land, over long distances the moat economical mode is

- (a) by pipelines
- (b) by rail tankers
- (c) by road tankers
- (d) by river barges

Ans: (a)

286. Economically exploitable lignite occurs in

- (a) Andhra Pradesh
- (b) Tamil Nadu
- (c) Karnataka
- (d) Kerala



Gillz mentor e-learning BEST PREPARATION WITH US



CLICK HERE TO GET PSPCL MOCK TEST

HURRY UP!

Package 1

ackage 3

299

CHARLEST CALLED TOOL

50 Section Test

Section Service PRO

Votable Tribuilties

Subscribe Now

499

All Dringaly Carel Technical

Notice to Section 17 Thomas a 1959

Valuation Strengths.

Subscribe Now

599

All Pringiti raiser Tocal

100000

HIRON Toront Wilson

Service All P. Donalds - David

Calculate 12 Characters

a ba called Name

Ans: (b)

287. Economically exploitable Gypsum occurs in

- (a) Andhra Pradesh
- (b) Bihar
- Rajasthan (c)
- Maharashtra (d)

Ans: (c)

Gillz mentor e-learning



288. The McMahan Line is a boundary between

- (a) India and China
- (b) India and Pakistan
- (c) India and Bangladesh
- (d) India and Nepal

Ans: (a)

289. Nagarjunasagar Dam was built on

- (a) Mahanadi river
- (b) Damodar river
- (c) Krishna river
- (d) Cauvery river

Ans: (c)

290. The state which tops in the production of rubber is

- (a) Tamil Nadu
- (b) Karnataka
- (c) Kerala

(d) Odisha

Ans: (c)

291. The first river valley project started in India is

- (a) Bhakra Nangal Project
- (b) Damodar Valley Project



Gillz mentor e-learning BEST PREPARATION WITH US



CLICK HERE TO GET PSPCL MOCK TEST

HURRY UP!

299

Chay respect Anneal rest

Assertion feet

Access Seame Clin

Validity 12 feet by

ALOS

Althorphythal real

and section lest

Access senic E books a Por

Valelity & Danthy

599
All Danjah Gash Tasims
1003 Drock Test
2003 Section Test
1003 Tobac Wise
Access All L Danks - Plat
Malanty 12 Florida
Subscribe Now

- (c) Kosi Project
- (d) Hirakud Project

Ans: (b)

292. Which among the following is not a raw silk producing state?

- (a) Bihar
- (b) Himachal Pradesh
- (c) Karnataka
- (d) Jammu and Kashmir



Ans: (a)

293. Coir, Copra, Coconut, Cashew are mainly exported from

- (a) Mumbai
- (b) Cochin
- (c) Tuticorin
- (d) Chennai

Ans: (b)

294. The Himalayas are formed of parallel fold range a of which the oldest range is

- (a) the Shivalik Range
- (b) the Lesser Himalayas
- (c) the Great Himalayan Range
- (d) the Dhaula Dhar Range

Ans: (c)

295. Which one of the following soil types of India is rendered

infertile by the presence of excess iron?

- (a) Desert sand
- Alluvial (b)
- (c) Podzolic
- (d) Lateritic



Gillz mentor e-learning BEST PREPARATION WITH



499

Ans: (d)

296. Hampi is in

- (a) Andhra Pradesh
- (b) Tamil Nadu
- (c) Karnataka
- (d) Sri Lanka

Ans: (c)

Gillz mentor e-learning



297. Singhbhum where copper ore is mined is in

- (a) Uttar Pradesh
- (b) Jharkhand
- (c) Andhra Pradesh
- (d) Odisha

Ans: (b)

298. Hindustan Machine Tools has its factories at

- (a) Bengaluru (Karnataka)
- (b) Kalamassery (Kerala)
- (c) Pinjore (Haryana)
- (d) All the three places above

Ans: (d)

299. Naharkatiya oilfields are located in

- (a) Tripura
- (b) West Bengal
- (c) Assam

(d) Madhya Pradesh

Ans: (c)

- 300. Which country assisted India in the launching of her first satellite 'Aryabhatta'?
 - (a) USA



Gillz mentor e-learning BEST PREPARATION WITH US



CLICK HERE TO GET PSPCL MOCK TEST

HURRY UP:

Package 1
Package 2
Package 3

1299
1499
1599
1599
1599
1599
1500 Package 2
Package 3

2599
1500 Package 3

2599
1500 Package 3

2599
2500 Package 3

2500 Pac

- (b) United Kingdom
- (c) Former USSR
- (d) Germany

Ans: (c)

301. Which of the following fertilizer plants is not in the public sector?

- (a) Bhatinda Mentor e-learning
- (b) Nangalst preparation with us
- (c) Kota
- (d) Gorakhpur GERSPOLIVO (EST

Ans: (c)

302. The deepest mine in Asia is

- (a) Jaduguda mine
- (b) Kolar Gold mine
- (c) Suladesi mine
- (d) West Irian mine

Ans: (b)

303. "The Dowlaiswaram Anicut" is an important canal system in the

- (a) Godavari Delta
- (b) Krishna Delta
- (c) Ganga Delta
- (d) Cauvery Delta









Ans: (a)

304. One-tenth of the total salt produced in India comes from

- (a) Tamil Nadu Coast
- (b) Sambhar Lake
- (c) Chilka Lake



Gillz mentor e-learning BEST PREPARATION WITH US



CLICK HERE TO GET PSPCL MOCK TEST

HURRY UP!

299
congressed there test
disclose lost
souses too lost
secons some Plo
Valulty Tribuths

ALOS

Althorphythal real

and section lest

Access senic E books a Por

Valelity & Danthy

599
All Danjah casar Tsams
and Antick heat
2005 Section hest
trox form West
Access All L Books + Plat
Valuary 12 Floritis
Subscribe Now

(d) Wular Lake

Ans: (b)

305. In which part of India is Dogri spoken?

- (a) West Bengal
- (b) Assam
- Jammu and Kashmir
- (d) Rajasthan Mentor e-learning





306. The Gobindsagar Reservoir is in

- (a) Mettur Dam
- (b) Bhakra Dam
- (c) Ranjit Sagar Dam
- (d) Rajasthan Canal

Ans: (b)

307. 'Sagar Samrat' is

- (a) an oil drilling platform in Mumbai High
- (b) an island in Indian Ocean
- a ship used for Antarctica expedition
- a space craft

Ans: (a)

308. Which one of the following types of erosion is responsible for the formation of Chambal Ravines?

(a) Splash



- (b) Sheet
- (c) Rill
- (d) Gully

Ans: (d)



Gillz mentor e-learning BEST PREPARATION WITH US



CLICK HERE TO GET PSPCL MOCK TEST

HURRY UP:

Parkage 1

299

Child together Children and

SUSSELLOU LOST

Variable Whenthe

Subscribe Now

499

All Dungaly cost. Evans

Access tempor II beauty a diffu

Valuation Strengths.

Subscribe Now

Package 3

599

All Dangair Cases Tocal

EFFOR Toron West

Access All I Dender - Day

Scholing 12 Charles

subscribe New

309. The longest distance covered by one Broad Gauge train in India is between

- (a) Kanniyakumari and Jammu Tawi
- (b) Guwahati and Tiruvananthpuram
- (c) New Delhi and Chennai
- (d) Gorakhpur and Cochin

Ans: (a) Gillz mentor e-learning

- 310. The system or shifting cultivation in the north eastern region of India is called
 - (a) Jhuming
 - (b) Bewar
 - (c) Taungya
 - (d) Ladang

Ans: (a)

311. Diamond mine are being worked at_____.

- (a) Hazaribagh, Jharkhand
- (b) Kolar, Karnataka
- (c) Neyveli, Tamil Nadu
- (d) Panna, Madhya Pradesh

Ans: (d)

- 312. The Portuguese possessions Goa, Daman and Diu were liberated in ______.
 - (a) 1961
 - (b) 1971

- (c) 1981
- (d) 1951

Ans: (a)

313. Sriharikota, an important unit or the Indian Space Research



JOHN ON LINE WICER TE	JI DEIKIED	
Organisation is lo (a) Kerala (b) Karnataka		
(c) Andhra Pradesł(d) Tamil Nadu	1	
Ans: (c) 314. Which among the	~ - -	ces have most marked even though located
	ng the same latitude?	
(a) Bengaluru and	CATAL MINISTRAL	
(b) Mumbai and V		
(c) Ajmer and Shill		
(d) Nagpur and Ko		
	4.99	599
Ans: (c)		
315. Loktak is a	TOTAL CONTRACTOR LANGE	
(a) Valley		
(b) Lake		
(c) River		
(d) Mountain Rang	Subscribe Now	
(d) Wioumani Kang		
Ans: (b)		
316. Periyar Wild Life (a) Andhra Pradesh	-	in (d) K
(b) Tamil Nadu	-	a

r

(c) Kerala

nataka Ans: (c) State.

317. The highest dam in India is the dam.

(a) Maithan





- (b) Bhakra
- (c) Hirakud
- (d) Machkund

Ans: (b)

318. Hazaribagh district in Jharkhand has rich deposits of

- (a) gold
- (b) mica z mentor e-learning
- gypsum
- (d) lead

Ans: (b)

- 319. The oldest nuclear power plant at Tarapur is located on the border between
 - (a) Maharashtra and Karnataka
 - (b) Karnataka and Andhra Pradesh
 - (c) Maharashtra and Gujarat
 - (d) Gujarat and Rajasthan

Ans: (c)

320. Nayveli Power Project is a _ **Power Project.**

- (a) Hydro-electric
- (b) Nuclear
- Thermal (c)
- (d) Non-conventional

Ans: (c)

- 321. In Thanjavur delta _____ crop is cultivated three times in a year.
 - (a) Wheat
 - (b) Rice
 - (c) Sugarcane



Gillz mentor e-learning PREPARATION WIT



(d) Groundnut

Ans: (b)

322. The National Atlas and Thematic Mapping Organisation (NATMO) is located at

- (a) Kolkata
- (b) Lucknow
- (c) Dehradun Mentor e-learning
- (d) New Delhi Preparation with us



Ans: (a)

323. The great one horned Indian Rhino is round in

- (a) Corbett National Park
- (b) Kanha National Park
- (c) Kaziranga Game Sanctuary
- (d) Periyar Game Sanctuary

Ans: (c)

324. The 'Ruhr or India' is

- (a) Mumbai-Pune region
- (b) Damodar Valley region
- (c) Chennai-Bengaluru region
- (d) Delhi-Kanpur region

Ans: (b)

325. In India the yield per hectare is very low in

(a) intensive farming

- (b) extensive farming
- (c) commercial cultivation
- (d) plantation agriculture

Ans: (b)





CLICK HERE TO GET PSPCL MOCK TEST

HURRY UP!

299

The point their rest

The best for lest

Access some Pill

Value Va

All Daniel Common Services Services Section Test Access Section E Books & Par Mandrey & Planting

2599
All banjan caker Lealing
and Latek Feat
2005 Section test
1005 Feat West
Access All Lateks - Plat
Valighty 12 Limiths
Subscibe Now

326. The Manchester or South India is

- (a) Chennai
- (b) Coimbatore
- Bengaluru (c)
- (d) Madurai

Ans: (c)

327. Rihand Valley Project is located in the state of

- Uttar Pradesh = PARATION WITH
- Jharkhand
- (c) Odisha
- (d) Madhya Pradesh

Ans: (a)

328. _____ is a planned city in India.

- (a) Varanasi
- (b) Srinagar
- (c) Pune
- (d) Chandigarh

Ans: (d)

329. ICF (Integral Coach Factory) is at

- (a) Alwaye
- (b) Coimbatore
- (c) Chennai
- (d) Bhadravati

Ans: (c)

- 330. The Grand Trunk road between Mumbai and Chennai passes through____and____.
 - (a) Pune and Bengaluru
 - (b) Sholapur and Hubli



Gillz mentor e-learning BEST PREPARATION WITH US



CLICK HERE TO GET PSPCL MOCK TEST

Package 1
Package 2
Packag

2599

All biographs court facilities

1003 Direck feat

2003 Section feet

1003 Form Wate

Access All Libroria

Malinity 12 Florities

Subscribe Now

- (c) Ahmednagar and Hyderabad
- (d) Barsi and Guntur

Ans: (a)

331. The main drawback of the railway network in India is

- (a) lack of rolling stock
- (b) existence of single track in many areas
- (c) lack of coal
- (d) the presence of three types of gauges



Ans: (d)

332. Air travel has become very important for the north eastern part of India mainly because,

- (a) the region is mountainous
- (b) population density is low
- (c) surface transport routes have to go around Bangladesh
- (d) air transport is cheaper

Ans: (c)

333. Soil of Western Rajasthan have a high content or

- (a) Aluminium
- (b) Calcium
- (c) Nitrogen
- (d) Phosphorus

Ans: (b)

334. The National Highway - 1 connects Delhi to

- (a) Chennai
- Kolkata (b)
- Mumbai
- Amritsar (d)

Ans: (d)



Gillz mentor e-learning PREPARATION WITH



499

(a) (b) (c)	•	lay when the rainfall am in 24 hours mm in 24 hours min 24 hours min 24 hours	ndian Meteorological t a point received is
336. Th	e deepest land	locked and protected p	
(b) (c)	Marmugoa Visakhaptanam Mumbai Cochin	TO GET PSPCL	
ns: (b)	99	broad gauge track in l	ndian railway is
(b) (c)	1.676 m 1.114 m 1.98 m 2.55 m	Manufaction feet Manufaction feet Access tenure II tronks a filly Valuative B Flanting	
	e Damodar-Tri m-navigation c	ibeni Canal which serv	
	137km 147km	67km Ar	

(c) 157km

(a)

long.

339. The roadways linking Mumbai and Agra passes through

(a) Nasik and Gwalior





- (b) Pune and Bhopal
- (c) Badodara and Jhansi
- (d) Jaipur and Kanpur

Ans: (a)

340. The Buckingham Canal runs through

- (a) Tamil Nadu and Karnataka
- (b) Kerala and Andhra Pradesh
- (c) Tamil Nadu and Kerala
- (d) Andhra Pradesh and Tamil Nadu

Ans: (d)

341. Hindustan Aeronautics Limited (HAL) is in

- (a) Mumbai
- (b) Kolkata
- (c) Bengaluru
- (d) Chennai

Ans: (c)

342. Prince, Victoria and Alexandria are the three important and busy docks at

- (a) Cochin
- (b) Visakhapatnam
- (c) Chennai
- (d) Mumbai

Ans: (d)



343. Railways are more in North Indian plains because

- (a) the area is more productive
- it is densely populated
- the region offers least physical resistance
- (d) All the above



Gillz mentor e-learning PREPARATION WI



Ans: (d)

344. Tin Bigha Corridor is an issue, between India and

- (a) Pakistan
- (b) Nepal
- (c) Myanmar
- (d) Bangladesh

Ans: (d) Gillz mentor e-learning

345. Which one among the following states is smallest in area?

- (a) Andhra Pradesh
- (b) Gujarat
- (c) Karnataka
- (d) Tamil Nadu

Package 2

Package 3

Ans: (d)

346. Which of the following sets of three ports is on the east coast of India?

- (a) Cochin, Goa, Mumbai
- (b) Mumbai, Kolkata, Chennai
- (c) Paradeep, Kakinada, Nagapattinam
- (d) Machilipatnam, Kandla, Aleppey

Ans: (c)

347. The National Institute of Oceanography is located at

- (a) Kandla
- (b) Mumbai

- (c) Cochin
- (d) Goa

Ans: (d)

348. Plants are associated with the social forestry programmes in India?



Gillz mentor e-learning BEST PREPARATION WITH US



CLICK HERE TO GET PSPCL MOCK TEST

Package 1
Package 2
Package 3

* 299
**My PSDCL Lives real*
And Discription Lives
Access Sume PD

* Subscribe Now

* Subs

IOIN ONI	LINE MOCK TI	EST SERIES	
(b) (c)	Teak Neem Eucalyptus Banyan		
Ans: (c)			
(a) (b) (c)	Ganga Brahmaputra Yamuna	lowing rivers of India cale and enter e-lear research with IO GET PSPCL	us [
Ans: (b)			
350. W]	hich of the foll	l <mark>owing south Indian riv</mark>	e <mark>rs has the largest</mark>
(a) (b) (c)	sin? Godavari Krishna Cauvery Mahanadi	An bringap cover reasons Store Executive rest 1000 Section Test Access Section E brones a PEF Valudity St Dambles	All bringin cost Teams Tools brock heat 2005 Section best 1005 Tools Wise Access All L brocks - PDC
Ans: (a)		Subscribe Now	
pa s (a)		of the following States theses	ne Ganga does not

(c) West Bengal

(d) Uttar Pradesh

Ans: (a)

- 352. Through which of the following sets of states does Krishna river flow?
 - (a) Karnataka, Andhra Pradesh



Gillz mentor e-learning PREPARATION WI



- (b) Maharashtra, Madhya Pradesh
- (c) Maharashtra, Andhra Pradesh
- (d) Maharashtra, Karnataka

Ans: (d)

353. Which of the following rivers flows between Vindhya and Satpura ranges?

- (a) Mahanadi Caran Caran
- (b) Tapiest preparation with us
- (c) Narmada
- (d) Chambal GERS CL Control of the C

Ans: (c)

354. The Ganga plain widens from

- (a) south to north
- (b) west to east
- (c) north to south
- (d) east to west

Ans: (d)

355. Which of the following is a distributary of the Ganga?

- (a) Yamuna
- (b) Sone
- (c) Chambal
- (d) Hugli

Ans: (d)

356. Which of the following States does not share the drainage basin of the Krishna?

- Maharashtra (a)
- (b) Karnataka
- (c) Andhra Pradesh



Gillz mentor e-learning PREPARATION WITH



Tamil Nadu (d)

Ans: (d)

- 357. Which of the following states does not share the drainage basin of the Cauvery?
 - (a) Andhra Pradesh
 - (b) Karnataka
 - (c) Kerala Z mentor e-learning
 - Tamil Nadu



Ans: (a)

Which of the following clties/towns does not lie on the banks of the Ganga?

- (e) Kanpur
- (f) Fatehpur
- (g) Ghazipur
- (h) Farrukhabad

Ans: (b)

- 358. Which of the following places does not lie on the banks of Godavari?
 - (a) Nanded
 - (b) Bhadrachalam
 - Rajhamundry
 - Kakinada (d)

Ans: (d)

359. By what name is India's eastern coast known?

- (a) Coromandel Coast
- Bay of Bengal
- Eastern Ghat Coast
- (d) Kolkata Chennai Coast



Gillz mentor e-learning PREPARATION WITH



Ans: (a)

360. Which of the following represents the southernmost geographical unit of India?

- (a) Cape Comorin (Kanyakumari)
- (b) Rameshwaram
- (c) Lakshadweep
- (d) Great Nicobar Island





361. Who demarcated the boundary line between India and Pakistan?

- (a) Lord Curzon
- (b) Lord Canning
- (c) Cyril Radcliffe
- (d) Stafford Cripps

Ans: (c)

400

499

oli sesa sioos naceli de

362. In which of the following States is Sambhar lake located?

- (a) Madhya Pradesh
- (b) Maharashtra

(c) Gujarat

(d) Rajasthan

Ans: (d)

363. The boundary between India and China is known as

(a) Radcliffe Line

- (b) Durand Line
- McMahan Line
- (d) Maginot Line

Ans: (c)

364. The Duncan Pass is located between



Gillz mentor e-learning BEST PREPARATION WITH



499

- (a) Afghanistan and India
- (b) Pakistan and Afghanistan
- (c) South Andaman and Little Andaman
- (d) Shivalik and Karakoram

Ans: (c)

365. The Valleys of Peninsular India are generally

- (a) U-Shaped
- (b) V-Shaped PREPARATION WITH US
- (c) Deep
- (d) Not so deep

Ans: (a)

366. The river system which depends more on melting of snow for its water supply is the

- (a) Ganga
- (b) Indus
- (c) Godavari
- (d) Brahmaputra

Ans: (b)

Subscribe Now

Subscribe New

367. Which of the following is not one of the traditional Indian seasons (ritus)?

- (a) Vasant
- (b) Grishma
- (c) Margsheersha
- (d) Sharad

Ans: (c)

368. Who introduced the term 'monsoon'?

- (a) The British
- (b) The Mughals



Gillz mentor e-learning BEST PREPARATION WITH US



CLICK HERE TO GET PSPCL MOCK TEST

HURRY UP!

Parkage 1

Package 3

299

ening posterior choice from

SUSSITION TOST

Secretary Sections (SIA)

Votable 17 builties

Subscribe Way

499

All Dringals const. Example

Access Samuel Libraries a PER

Valuation Strengths.

Subject to a second

599

All Danjah casar 1-sca

FERRY Topins West

Lances All P. Donales - Days

Calculate 12 Charles

a baselina Nasa

- (c) The Arabs
- (d) The Chinese

Ans: (c)

369. Monsoon is caused by

- (a) Temperature changes
- (b) Seasonal reversal of winds
- (c) Humidity difference
- (d) Pressure differences



Ans: (d)

370. To which kind of rock does marble belong?

- (a) Metamorphic rock
- (b) Sedimentary rock
- (c) Igneous rock
- (d) Volcanic rock

Ans: (a)

371. Which of the following types of soils is found throughout India in all climatic zones?

- (a) Saline and Alkaline soils
- (b) Red soils
- (c) Laterite soils
- (d) Alluvial soils

Ans: (a)

372. Which of the following is the most fertile soil in India?

- (a) Black soil
- (b) Alluvial soil
- (c) Red soil
- (d) Laterite soil

Ans: (b)



Gillz mentor e-learning BEST PREPARATION WITH US



CLICK HERE TO GET PSPCL MOCK TEST

HURRY UP!

299
chay experiment assumed assume that seems some fluid valuable.

499
Althogay cool resonance too test
roos section test
access teams I books a fill yellolicy a Danthey

25.99

All Danjah casar Leahac

and Little Leaf

2005 Section Lest

1005 Inno West

Access All Little Control

Valuative 12 Literative

Subscribe Now

373. For the cultivatio	n of which crop is blac	ck soil moat suitable
(a) Cotton	_	
(b) Rice		
(c) Jute		
(d) Wheat		
(u) Wheat		
ans: (a)		
374. Which of the follo	owing can be used to c	orrect acidic soil?
	EPARATION WITH	
(b) Lime	LI AIGATION WITH	
(c) Vegetable comp	ost GET PS PCL	
(d) Calcium super		
ans: (b) =kase 1	Package 2	
375. Which type of soi	l retains maximum wa	ter? 599
(a) Sandy soil		
(b) Clayey soil	2000 CARRES 1890	
(c) Loamy soil		
(d) Rocky soil		
ans: (b)	Subscribe Now	
376 Which of the follo	owing is an ore of iron	?

- (a) Bauxite
- (b) Haematite
- (c) Dolomite
- (d) Alunite

Ans: (b)

377. Bauxite is the ore of

- (a) Aluminium
- (b) Copper
- (c) Zinc



Gillz mentor e-learning PREPARATION WITH



499

(d) Mica

Ans: (a)

378. Mekong Ganga Co-operation Project is

- (a) an irrigation project involving India and Myanmar
- (b) a joint tourism initiative of some Asian countries
- (c) a hydroelectric power project involving India, Bangladesh and Myanmar
- (d) a defence and security agreement of India with its eastern neighbours

Ans: (b)

- 379. Some people in Manipur live in houses bunt on floating islands of weeds and decaying vegetation held together by suspended slit. These islands are called
 - (a) Tipis
 - (b) Barkhans
 - (c) Phoomdis
 - (d) Izba

Ans: (c)

Subscribe Now

380. The national highway from Amritsar to Kolkata via Delhi is numbered

- (a) 1
- (b) 2
- (c) 4
- (d) 8

Ans: (a)

- 381. What is the main attraction of Kaziranga Sanctuary located in Assam?
 - (a) Tiger



Gillz mentor e-learning **PREPARATION WIT**



- (b) Spotted deer
- (c) Nilgai
- (d) One horned Rhinoceros

Ans: (d)

382. What is Bandipur Sanctuary situated in Karnataka particularly noted for

- (a) Wild Elephant
- (b) Indian Bison EDARATION WITH US
- (c) Rhinoceros
- (d) Spotted Deer

Ans: (d)

383. In ancient times the name Ratnakar denote

- (a) Arabian Sea
- (b) Bay of Bengal
- (c) Indian Ocean
- (d) Confluence of Ganga, Yamuna and Saraswati

Ans: (a)

384. According to historical geography Bharata Varaha is a part of

- (a) Pushkharadweepa
- (b) Jambudweep
- (c) Kraunchidweepa
- (d) Kushadweepa

Ans: (b)

385. Which of the following is not primarily a kharif crop in India?

- (a) Wheat
- (b) Rice



Gillz mentor e-learning PREPARATION WITH



499

- (c) Maize
- (d) Cotton

Ans: (a)

386. Gujarat is noted for the cultivation of

- (a) Cotton
- (b) Sugarcane
- (c) Saffron mentor e-learning
- (d) Jute est preparation with us



Ans: (a)

387. Black soil derived from volcanic rocks with humus is suitable for growing

- (a) rice
- (b) wheat
- (c) cotton
- (d) grapes

Ans: (c)

388. Which of the following is a rabi crop?

- (a) Cotton
- (b) Mustard
- (c) Maize
- (d) Rice

Ans: (b)

389. The Nagarjunasagar Project is an important multipurpose

project on the river _____ in the ____ district of Andhra Pradesh.

- (a) Godavari, West Godavari
- (b) Mahanadi, Krishna
- (c) Krishna, Nalgonda



Gillz mentor e-learning BEST PREPARATION WITH US



CLICK HERE TO GET PSPCL MOCK TEST

Parkage 1

Package 2

ackade 3

299

Child bester to these took

A STATE OF THE PARTY.

SUSSITION TOST

THE STATE OF THE SAME

Subscribe Now

499

All Douglass could be a made

STREET, STREET

DOCDESSO CHORUTESIA

Access Senting F. Brontes & P.D.P.

Mahelity 31 Faulties

Subscribe Now

599

All Dominio Cost - Essin

Group's narried in Terror

2009 Section Fest.

11100 February

access Aff E. Davides - PEM.

Mahanity 12 Charles

Subscribe New

<mark>IOIN ON</mark> I	LINE MOCK T	EST SERIES		
(d)	Tungabhadra, East Godavari			
Ans: (c)				
390. Th	ne Satnura Tł	nermal Power Station is in		
	Uttar Pradesh			
(b)				
(c)	Madhya Pradesh			
(d)	Maharashtra Company Co			
		REPARATION WITH U		
Ans: (c)	DE31 F	KEPAKAIION WIIII (, ,	
391. To	bacco was int	roduced into India by the		
(a)	Chinese			
(b)	Portuguese			
(c)	English	Package 2		
(d)	French	499	599	
Ans: (b)		SARTHANDAN CASAR C		
392. In	which of	the following areas of	India is there	an
ov	erlapping pla	ntation of tea and coffee?		
(a)	North-east			
(b)	North-west	Subscribe Now		
(c)	South-west			
(d)	South-east			
Ans: (c)				
393. Th	e Hirakud P	roject harnesses the water	of the	(b
	Ganga	~		`

tlej

river.

- (c) Mahanadi
- (d) Tapi

Ans: (c)



Gillz mentor e-learning BEST PREPARATION WITH US



CLICK HERE TO GET PSPCL MOCK TEST

Package 1

299

Child Peckage 2

All Double Code Peach

All Double C

599
Anthonjon cost Teams
and thick heat
200 Section test
they from wive
Access All Library
Valuation 12 Cleanths
Subscribe Now

394. The Talcher Thermal Power Station is in

- (a) Odisha
- (b) Maharashtra
- (c) West Bengal
- Meghalaya (d)

Ans: (a)

395. The Damodar Valley Project concerns two states

- Madhya Pradesh and Uttar Pradesh
- (b) West Bengal and Bihar
- (c) Maharashtra and Karnataka
- (d) Haryana and Punjab

Ans: (b)

396. Mayurakshi Project is an undertaking of the Government of

- (a) Maharashtra
- (b) West Bengal
- (c) Andhra Pradesh
- (d) Uttar Pradesh

Ans: (b)

397. Rabi crop is sown in

- (a) October November
- (b) April May
- (c) January February
- (d) August September

Ans: (a)

398. The 'Todas' are one of the major tribes found in

- (a) Sikkim
- (b) Assam
- (c) Nilgiris



Gillz mentor e-learning PREPARATION WITH



499

- (d) The Andaman and Nicobar Islands
- Ans: (c)

399. The Matatilla Project is

- (a) executed by Uttar Pradesh
- (b) executed by Madhya Pradesh
- (c) a joint venture by Uttar Pradesh and Madhya Pradesh
- (d) a joint venture by Uttar Pradesh and Bihar
- Ans: (c)

BEST PREPARATION WITH US

400. The Sharavati Project is a/an

- (a) thermal project
- (b) hydro-electric project
- (c) multipurpose p<mark>roject</mark>
- (d) irrigation project

Ans: (b)

401. Arable lands refer to

- (a) pasture land
- (b) fallow land
- (c) woodland
- (d) cultivable land

Ans: (d)

402. In India economically exploitable lignite deposits occur at

- (a) Neyveli, Tamil Nadu
- (b) Singareni, Andhra Pradesh

Substantian New

- (c) Talcher, Odisha
- Jharia, Bihar (d)

Ans: (a)

403. The Rajasthan Canal Project coven



- (a) Punjab
- (b) Punjab, Haryana and Rajasthan
- (c) Haryana
- (d) Rajasthan

Ans: (b)

404. The land-locked natural harbour along the east coast of India is

- (a) Visakhapatnam paration with us
- (b) Chennai
- (c) Kolkata
- (d) Paradeep

Ans: (a) -----

Package 2

Package:

406. Oilfield of India has the largest quantity of recoverable reserves.

- (a) Moran Oilfield
- (b) Mumbai High (off shore) Oilfield
- (c) Ankaleshwar Oilfield
- (d) Naharkatiya Oilfield

Ans: (b)

407. The Palk Bay lies between

- (a) Gulf of Kachchh and Gulf of Khambhat
- (b) Gulf of Mannar and Bay of Bengal
- (c) Lakshadweep and Maldive Islands
- (d) Andaman and Nicobar Islands

Ans: (b)

408. Consider the following rivers:

- 1. Kishenganga
- 2. Ganga



Gillz mentor e-learning BEST PREPARATION WITH US



CLICK HERE TO GET PSPCL MOCK TEST

299

The period factor for the second sound for the form of the Valuation for the second for the second sound s

Althorpay cover reasons and cover the first text roots section text access senior E bunks a fill wateries.

An Danjah casa Teams
and a finck feet
2005 Section Feet
1005 Tourn Mose
Ansess All Librories - PDF
Valuativ - D Floritis

- 3. Wainganga
- 4. Penganga

The correct sequence of these rivers when arranged in the North - South direction is

- (a) 1, 2, 3, 4
- (b) 2, 1, 3, 4
- (c) 2, 1, 4, 3 mentor e-learning
- (d) 1, 2, 4, 3 preparation with us



Ans: (a)

409. The National Metallurgical Laboratory of India is at

- (a) Jamshedpur
- (b) Dhanbad
- (c) Roorkee
- (d) Ranchi

Ans: (a)

410. Forest Research Institute is at

- (a) Mumbai
- (b) Cambay
- (c) Dehradun
- (d) Simla

Ans: (c)

411. The moat important commercial forests of India are

(a) Tropical evergreen

- (b) Mangrove
- (c) Tropical deciduous
- (d) Coniferous

Ans: (c)





CLICK HERE TO GET PSPCL MOCK TEST

HURRY UP!

299
contrastications for
forest section for
secure seame. Plat
Validity 12 hours

All Discontinues of the Control of t

599
All Danjub cost Teaths
1005 Direck Test
2005 Section Test
1005 Term West
Access All L Danks - Plat
Malighty 12 L banks
Subscribe Now

412. Which is common to Guwahati, Barauni, Koyali, Haldia, Digboi and Mathura?

- (a) Public sector refineries, owned by the Indian oil corporation are located in these places
- (b) They are prominent game sanctuaries
- (c) They are hill stations
- (d) Oil and natural gas commission has its units in all these places

Ans: (a)

BEST PREPARATION WITH US

- 413. Among sources of power India has largest of
 - (a) coal
 - (b) oil
 - (c) natural gas
 - (d) lignite

Ans: (a)

414. HBJ pipe line is being laid for a distance of 1730 km in order

to

- (a) provide cooking gas for villages
- (b) provide employment for rural population
- (c) provide feedstock for six large fertilisers
- (d) serve the power requirements of many states

Ans: (c)

415. India is particularly poor in reserves of

- (a) coal
- (b) iron ore

- (c) non-ferrous metals
- (d) limestone

Ans: (c)

416. The HBJ pipe line serves the fertilizer plant(a) at



- (a) Hazira (Gujarat)
- (b) Bijaipur (Madhya Pradesh)
- Jagdishpur (Uttar Pradesh)
- (d) All the three

Ans: (d)

417. of Indian tea production comes from Assam, West Bengal, Kerala and Tamil Nadu

- (a) 50%
- (b) 75%
- (c) 98%
- (d) 30%

Ans: (c)

418. The Indian sub-continent was originally part of a huge landmass called

- (a) Jurassic landmass
- (b) Aryavarta
- (c) Indiana
- Gondwana continent

Ans: (d)

419. Anjuna, Baga, Colva, Majorda, and Miramar are beaches in

- (a) Chennai
- (b) Goa
- (c) Mumbai
- (d) Visakhapatnam

Ans: (b)

420. Iron ore mines are located in

- (a) Salem, Bhadravati, Raniganj
- (b) Hazaribagh, Jharia, Kudremukh



Gillz mentor e-learning BEST PREPARATION WITH US



CLICK HERE TO GET PSPCL MOCK TEST

HURRY UP!

Package 1

.

ackage 3

CITED POSTOCI CANCEL TOOL

The Charles Loss Co.

Votable 17 builties

The relies were

499

All Dringaly Crowl Takanas

OCH SHOULD IN THESE

Accessoration II houses a filter

Walnutty STEmpter

Subscribe Now

599

All Danjah Gast Tsah

100000

EFFOR Toron West

come All E. Donnier - Drive

Calculate 12 Characters

ubscribe New

- (c) Monghyr, Balaghat, Hazaribagh
- (d) Singhbhum, Mayurbhanj, Bastar

Ans: (d)

421. Which of the following is not primarily a rabi crop in India?

- (a) Wheat
- (b) Gram
- (c) Jutellz mentor e-learning
- (d) Linseed T PREPARATION WITH US



Ans: (c)

422. Where was the first cotton mill set up in India?

- (a) Mumbai
- (b) Coimbatore
- (c) Surat
- (d) Kolkata

Ans: (d)

423. With which one of the following industries is Coimbatore associated?

- (a) Gold
- (b) Gujarat
- (c) Cotton Textile
- (d) Sericulture

Ans: (c)

424. Where was India's first rocket launching station set up?

- Sriharikota (a)
- (b) Arvi
- Thumba (c)
- Port Blair (d)

Ans: (c)



Gillz mentor e-learning PREPARATION WITH



499

425. India conducted its first nuclear explosion at

- (a) Apsara
- (b) Pokharan
- (c) Koyana
- (d) Kalpakkam

Ans: (b)

426. Which one of the following railway zones has the maximum route length in kilometres?

- (a) Northern
- (b) Southern
- (c) Central
- (d) Western

Ans: (a)

427. Where is the headquarters of South-Central Railway located?

- (a) Itarsi
- (b) Mumbai
- (c) Secunderabad
- (d) Vijayawada

Ans: (c)

428. Which one of the following is the most important port of Gujarat?

- (a) Porbandar
- (b) Surat

- (c) Kandla
- Diu (d)

Ans: (c)

429. The airport of Mumbai is called



OIN ONLINE MOCK TES	T SERIES	
(a) Dum Dum(b) Sahar(c) Palam(d) Meenambakkam	l	
Ans: (b)		
430. Which one of the formand Trunk Road (a) Allahabad (b) Lucknow (c) Agra (d) Kanpur	d?tor e-leari	ning T
Ans: (b)	Package 2	
431. Which one among India?(a) Kolkata(b) Kochi(c) Mumbai(d) Visakhapatnam	the following has the	largest shipyard In
Ans: (b)		
432. Which language number of people in (a) Bengali		poken by the larges

(b) Marathi

(c) Tamil

(d) Telugu

Ans: (a)

433. What is the official language of Nagaland?

(a) Nagali



Gillz mentor e-learning BEST PREPARATION WITH US



CLICK HERE TO GET PSPCL MOCK TEST

HURRY UP!

299
congressor conservation
decrease loss
sorses some 900
Valuity 170 on the

*499
All Danipay Cover I Samuel
Some Paries Level
Todo Section Test
Access Samuel F Books & Plan
Valuative St Families

599
All bargational Teams
and Direct Teat
200 Section test
100 form West
Access All Libration
Valuative 12 Florities
Subscribe Now

- (b) English
- (c) Assamese
- (d) Chinese

Ans: (b)

434. Match the following:

List-II List-II

(Industries) (Industrial Centres)

A. Pearl fishing 1. Pune

B. Automobiles 2. Tuticorin

C. Ship building 3. Pinjore

D. Engineering goods 4. Marmagao

Codes:

- (a) 2 1 4
- (b) 2 ···· 1
- (c) 1 2 4 3
- (d) 1 2 3 4

Ans: (a)

435. Match the following:

List-II List-II

(Rivers) (Dams)

- A. Cauvery
- B. Krishna
- C. Narmada
- D. Chambal

- 1. Alamatti
- 2. Mettur
 - 3. Gandhi Sagar
 - 4. Sardar Sarovar



Gillz mentor e-learning BEST PREPARATION WITH US



CLICK HERE TO GET PSPCL MOCK TEST

HURRY UP!

Parkage 1

Child DSDC1 (These foot

William Carl & Transport Court

Section Section Filtre

Author as investor

Subscribe Now

499

Alt Dringage covel it was no

Section with the section of the sect

Valuation Strengths.

Subscribe Now

Package 3

599

All Dangah Casar Toca

Other Southern Loss

THESE TRACES SECOND

Colombia and Company

a ba called Name

Codes:

- (a)

- (b) 2

- (c) 2

e-learning

Ans: (b)

(d)

436. Match the following:

- List-I

(Minerals)

- (Mining areas)
- A. Graphite
- 1. Bellary

- B. Lead
- 2. Didwana

- C. Salt
- 3. Rampa
- D. Silver
- 4. Zawar

Codes:

- (c) 3

- (d) 2

Ans: (b)

437. Match the following:

List-I List-II

(Places) (Industries)

A. Jamnagar 1. Aluminium

2. Wollen Textile B. Hospet

EPARATION



- C. Korba
- 3. Fertilizers
- D. Haldia
- 4. Cement
- 5. Iron and Steel

Codes:

- (a) 4

- (b) 2

- BEST PREPARATION WITH



Ans: (b)

438. Match the following:

List-I

List-II

(Towns)

(Specialisation)

A. Alibag

1. Fishing centre

B. Balapur

2. Holiday resort

- C. Nhava Sheva
- 3. Petro-chemical cplx

D. Ratnagiri

4. Port

Codes:

(b) 2

(c) 3

- (a)

JOIN ONLINE MOCK	TEST SERIES
------------------	-------------

(d) 2

1

4

3

Ans: (b)

- 439. Which of the following places are known for paper manufacturing industry?
 - Yamunanagu 1)



Gillz mentor e-learning BEST PREPARATION WITH



499

- Guwahati 2)
- 3) Shahabad
- 4) Ballarpur

Choose the correct answer using the codes given below:

Codes:

- 1,2 and 3 mentor e-learning
- (b) 1, 2 and 4
- 1, 3 and 4
- (d) 2, 3 and 4



Ans: (b)

440. Which of the following pairs are correctly matched?

Idukki 1.

Thermal power station

- 2. Sabarigiri
- Hydroelectric project
- 3. Ghatprabha
- Irrigation project

- 4. Ramganga
- Multipurpose project

Select the correct answer by using the codes given below:

Codes:

(a) 2, 3 and 4

- (b) 1, 2, 3 and 4
- (c) 3 and 4
- (d) 1 and 2

Ans: (a)

- 441. Which one of the following gives the two largest Union Territories of India (in terms of geographical area) in the correct descending order?
 - (a) Andaman and Nicobar Islands and Delhi
 - (b) Chandigarh, Lakshadweep
 - (c) Delhi, Puducherry
 - (d) Delhi, Chandigarh

Ans: (a)

Package 2

Package

442. The water of the Luni river is

- (a) Fresh
 - (b) Fresh in upper reaches and salty in the lower reaches
 - (c) Salty
 - (d) Fresh in rainy season and salty in other seasons

Ans: (b)

Subscribe Now

a barriba Naw

443. Rain shadows are associated with

- (a) Convectional rainfall
- (b) Orographic rainfall
- (c) Cyclonic rainfall
- (d) Orographic cyolonic rainfall

Ans: (b)

- 444. Which one of the following is a famous hill station of South India?
 - (a) Panchmarhi
 - (b) Ootacamund



Gillz mentor e-learning BEST PREPARATION WITH US



CLICK HERE TO GET PSPCL MOCK TEST

HURRY UP!

499
All Dongay Cover Tyansa
2007 Earlies Levi
1008 Section Test
Acress Senior F Books a PDF
Valedity 3 F Building

599

All Dingstroot Feaths

1003 Dinck Lest

2003 Section Lest

1003 Trans Write

Access All L Dooks - PDF

Malanty 12 Florities

Subscribe Now

- (c) Madurai
- (d) Araku Valley

Ans: (b)

445. Rayalaseema is a region of which one of the following States?

- (a) Karnataka
- (b) Maharashtra
- (c) Andhra Pradesh
- (d) Tamil Nadu REPARATION WITH US



Ans: (c)

446. "Konkan" is a region of which one of the following States?

- (a) Karnataka
- (b) Maharashtra
- (c) West Bengal
- (d) Kerala

Ans: (b)

447. To check the expansion of Thar desert which one of the following methods is expected to yield the best results?

- (a) Artificial rain
- (b) Construction of canals
- (c) Afforestation
- (d) Construction of Dams

Ans: (c)

448. In which one of the following cities can one never have the

sunshine directly overhead at noon?

- (a) Bengaluru
- (b) Mumbai
- (c) Visakhapatnam
- (d) Delhi



Gillz mentor e-learning BEST PREPARATION WITH US



CLICK HERE TO GET PSPCL MOCK TEST

HURRY UP!

Package 1

Package 3

299

Child Despoi Chief Took

50 Section Test

- Control of the Cont

Subscribe Man

499

All bringing const. I warns

O'CO SHOULD BE THESE

terrese territor II leventes e III. II

Midwitte Strautter

Subject to a second

599

All Danguit Coat Toca

1000000

1000 Form West

Access All E. Dondon - PEN

Calculate 12 Characters

subscribe New

Ans: (d)

449. Which of the following pairs of states and their important crops are correctly matched?

Kerala **Tapioca**

Maharashtra Cotton

West Bengal Jute

4. Gujarat Groundnut Groundnut

Select the correct answer by using the codes given below:



Codes:

- (a) 1, 2 and 3
- (b) 1, 2 and 4
- (c) 1, 3 and 4
- (d) 2, 3 and 4

Ans: (d)

450. Which one of the following is not conducive to the formation of deltas?

- (a) Currents and Tides
- (b) Calm winds
- (c) Absence of large lakes along the course of the river
- (d) Sheltered coastline

Ans: (a)

451. Lucerene is a

(a) Cereal crop

- (b) Cash crop
- (c) Foliage crop
- (d) Fibre crop

Ans: (c)



Gillz mentor e-learning BEST PREPARATION WITH US



CLICK HERE TO GET PSPCL MOCK TEST

HURRY UP!

Package 1

299

emigrosteri i mer test

50 Section Test

Subscribe Man

499

All bringing const. I warns

TOCK SHOULD INST

Access teams I become a file.

Malable Shartter

Subject to a second

Package 3

599

All Dungan Cases Tokar

HOS BODO WEST

Succession of the Deposits of Philipping

Walleting 12 Characters

subscribe New

452. Approximately what percentage of world's cattle population is to be found in India?

- (a) 50%
- (b) 18%
- (c) 80%
- (d) 7%

Ans: (b) Gillz mentor e-learning



- 453. Foot and mouth disease is common among
 - (a) Birds
 - (b) Goats and sheep only
 - (c) Cattle only
 - (d) Cattle, goats, sheep and other hoofed animals

Ans: (d)

454. "Mulching" is the term used for the process of

- (a) Covering the roots of plants with loose material, dung, etc. in order to protect them from soil erosion etc.
- (b) Breaking down big pieces of soil into small ones
- (c) Transplanting of paddy seedlings
- (d) Nitrogen fixation of soil by use of fertilizers

Ans: (a)

455. Which of the following helps in the 'greening process' of crops?

- (a) Sunshine
- (b) Phosphatic fertilizers

- (c) Nitrogenous fertilezers
- Potassic fertilizers

Ans: (c)

456. Through which one of the following Indian states the Tropic



of Cancer does not pass?

- (a) Manipur
- (b) Tripura
- (c) Gujarat
- (d) Rajasthan

Ans: (a)

457. The winter rain in Chennai is caused by

- (a) South-West Monsoons
- (b) North-East Monsoons
- (c) Intense Land and Sea Breezes
- (d) Cyclonic winds in the Bay of Bengal

Ans: (b) -----

Package 2

Package:

458. At which place will you find maximum sunlight in December?

- (a) Kanniyakumari
- (b) Pune
- (c) Kolkata
- (d) Leh

Ans: (a)

Subscribe Now

Subscribe Nov

459. Belt of Doldrums exists in which of the following regions?

- (a) Polar region
- (b) Equatorial region
- (c) Sub-Polar region
- (d) Sub-Tropical region

Ans: (b)

460. Match the following:

List-II List-II

(Crops) (Geographical conditions)



Gillz mentor e-learning BEST PREPARATION WITH US



CLICK HERE TO GET PSPCL MOCK TEST

HURRY UP!

Parkage 1

ackage 3

299

Child Doctors Check Tools

SUSSITION TOST

Secretary Sections (SIA)

Votable 17 builties

Subscribe Now

499

All Dringals const. Examin

Access termine II Transcor (IIII)

Valuation Strengths.

Subject to a second

599

All Danjah Gast Tsan

100000

brown All F. Brooks - Day

School of Charles

Salara Day Name

- A. Barley
- 1. Hot and dry climate with poor soil

- B. Rice
- 2. Cool climate with poorer soil
- C. Millets
- 3. Warm and moist climate with high altitude

- D. Tea
- 4. Hot and moist climate with rich soil

Codes:

AGillz_Bmentor e-loarning



- (a) 2 BEST 4 REPARATION 3 ITH US
- (b) 3 1 2 4 1 1 2 2
- (c) 2 1 4 3
- (d) 3 2 4 1 1

Ans: (a)

Package 2

Package 3

461. Which region gets first monsoon in summer?

- (a) Himalayas
- (b) Western Ghats
- (c) Eastern Ghats
- (d) Gangatic Plain

Ans: (b)

Subscribe Now

Subscribe New

462. What is the International Date Line?

- (a) An imaginary line connecting places of the same altitude
- (b) It is 180° Meridian from Greenwich
- (c) Region within 5° of the Equator
- (d) None of these

Ans: (b)

463. Which states is the biggest producer of cashewnut?

- (a) Tamil Nadu
- (b) Assam
- (c) Kerala



Gillz mentor e-learning BEST PREPARATION WITH US



CLICK HERE TO GET PSPCL MOCK TEST

HURRY UP!

Package 1

ackage 3

enrightened street real

50 Set Floor Tost

Security Sections Fill II

Waterlety Tribuilties

Subscribe Man

499

Alt Dringaly const. Facines

nucleose extrem heat

Access to one E. Irontes e. P. H.

Valuation Strengths.

Subscribe How

599

All Danjah Gast Tscan

BROOK Tracero weeks

The Artistantia Committee of the Committ

Subscribe New

(d) Punjab

Ans: (a)

- 464. What will be the difference in time of two cities situated on the same longitude but one in northern and the other in southern hemisphere?
 - (a) No difference
 - (b) Four hours difference
 - (c) Four minutes difference
 - (d) There are no such cities

Ans: (a)

465. What causes earthquakes?

- (a) Occurrence of underground water
- (b) Volcanic eruptions
- (c) Occurrence of cracks and fissures in rocks
- (d) No definite cause has been found so far

Ans: (b)

- 466. As we move from the Pole to the Equator along the longitude, what la true of the variety of crops and animals?
 - (a) Both increase
 - (b) Both decrease
 - (c) Variety of crops increases but that of animals decreases
 - (d) Variety of animals increases but that of crops decreases

Ans: (a)

467. Why does a farmer plough his fields in summer?

- (a) To prevent alkalinity of soil
- (b) To prevent acidity of soil
- (c) To prevent the surface from becoming hard
- (d) To fertilize the soil



Gillz mentor e-learning BEST PREPARATION WITH US



CLICK HERE TO GET PSPCL MOCK TEST

HURRY UP!

299

Imag respect tables most

Increase feet

Source Source Plan

Valuable Tolouths

499
All Douglas Cover Evanse

2000 Earnes Level

1000 Section Level

Access Secure C books a filter

Valuative S Douglas

An Danjah Gast Teams

1003 Direck Teat

2003 Section Test

1003 Topic Write

Ancess All L Books - PDV

Volumy 12 Floridas

Subscribe Now

Ans: (c)

468. If it rains only for two months which of the following will yield maximum crop per hectare?

- (a) Short term crops
- (b) Long term crops
- (c) Pulses
- (d) Millets mentor e-learning





469. How would you increase the yield of maize crop?

- (a) Evolve high yielding varieties of seeds to suit different agroclimatic regions
- (b) Develop high yielding varieties
- (c) Develop disease-resistant varieties
- (d) Develop early and very early maturing varieties suitable for rainfall areas

Ans: (a)

470. Where in India is the rift valley to be found?

- (a) Brahmaputra Valley
- (b) Godavari Valley
- (c) Cauvery Valley
- (d) Narmada Valley

Ans: (d)

471. In an area with more than 200 cm annual rainfall and slopy

hills, which of the following crops can be cultivated best?

- (a) Tea
- (b) Jute
- (c) Tobacco
- (d) Cotton



Gillz mentor e-learning BEST PREPARATION WITH US



CLICK HERE TO GET PSPCL MOCK TEST

HURRY UP!

Parkago 1

Package 3

233

CHIEF DSDC LANGE TOOK

SUSSITION TOST

100 1001 000 000

To the or the Man

499

All Dringely Covel Twenty

creases senting E. Lionnes at 1910.

Valuation Strengths.

Subject to a second

599

Will Dangate Cassil Toxal

areas All F. Donnier - Day

Mahality 12 Charles

subscribe New

Ans: (a)

472. On account of which one of the following reasons, we can say that Asia and Australia at one time were joined together?

- (a) Fossils of Marsupials are found in Asia
- (b) Culture of both places has many similarities
- (c) Climate is quite similar
- (d) The big green fields found in Australia are very much like those in Asia

Ans: (a)

473. Which one of the following pairs is not correct?

- (a) New Moore Island India
- (b) Hurricane China Sea
- (c) Doldrums The equator
- (d) Trade winds Winds which blow towards the equator

Ans: (b)

474. Deltas are formed where the shores are free of

- (a) Low tide
- (b) Hard rocks
- (c) High tide
- (d) Trees

Ans: (b)

475. Who prepares topographical maps of India?

(a) Goelogical Survey of India

- (b) Archaeological Survey of India
- (c) Survey of India
- (d) Geographical Survey of India

Ans: (c)

476. The Indian peninusula as compared to the north Indian





CLICK HERE TO GET PSPCL MOCK TEST

Package 1
Package 2
Package 3

* 299
**May Desper Alle France

All Disriply Carel France

All Disriply Carel France

Access Sume Plan

Access Sume Plan

Valuable Title Inter

Valuable Title Inter

Subscribe Now

Subscribe Now

Subscribe Now

Package 3

* 499

* 599

All Disriply Carel France

Access All Educates Plan

Valuable Title Now

Subscribe Now

Subscribe Now

plains is

- (a) Rich in mineral
- (b) More stable
- (c) At a higher level
- (d) All the above

Ans: (d)

477. The Islands of Lakshadweep are

- (a) of volcanic origin
- (b) of coral origin
- (c) of continental origin
- (d) elevated portions of sub-marine mountains

Ans: (b) ------

Package 2

Package 3

478. There is no Scheduled Caste population in

- (a) Punjab
 - (b) Nagaland
 - (c) Gujarat
 - (d) Manipur

Ans: (b)

Subscribe Now

Subscribe New

479. There is no Scheduled Tribe population in

- (a) Kerala
- (b) Tamil Nadu
- (c) Punjab
- (d) Rajasthan



Ans: (c)

480. Wild asses are found in

- (a) Parkal, Warangal (Andhra Pradesh)
- (b) Rann of Kutch, Gujarat
- (c) Manas, Barpeta (Assam)



Gillz mentor e-learning BEST PREPARATION WITH US



CLICK HERE TO GET PSPCL MOCK TEST

HURRY UP!

Package 1

ackage 3

299

Child DSDC1 (These foot)

50 Section Test

Sections because Fills

499

All Pringaly cover Evansor

DOCK SHOULD BE THESE

Access teams I become a file.

Malable 31 Faulttee

Title costs a second

599

All Pringiti raiser Tocal

EFFOX FORM WEST

transport Aff E. Donalde - PRAF.

Calculate 12 Characters

a baselina Nasa

(d) Chandraprabha, Varanasi

Ans: (b)

481. Heavy water plants are generally located near

- (a) Major irrigation projects
- (b) Hydroelectric projects
- (c) Fertilizer plants
- (d) Nuclear power plants





482. The driest part of India is

- (a) Rann of Kutch
- (b) Rajasthan
- (c) Leh

(d) Hinterland of Western Ghats

Ans: (c)

483. The edible oil commonly used in India for preparation of toilet soap is

- (a) Linseed oil
- (b) Mustard oil
- (c) Soyabean oil
- (d) Coconut oil

Ans: (d)

484. Major coal deposits of India occur in

(a) Seams separated by igneous rocks

- (b) Seams separated by sedimentary rocks
- (c) Seams separated by metamorphic rocks
- (d) Open cast mines

Ans: (b)



485. Jute fibre is obtained from which part of the Jute?

- (a) Root
- (b) Stem
- (c) Leaf
- (d) Fruit

Ans: (b)

486. Which part of India receives rainfall from both the South-West and North-West monsoons?

- (a) Tamil Nadu
- (b) Odisha
- (c) Lakshadweep Islands
- (d) Andaman and Nicobar Islands

Ans: (d)

487. The Ganges in Bangladesh is known as the

- (a) Farakka
- (b) Brahmaputra
- (c) Padma
- (d) Sonar

Subscribe No.

Ans: (c)

488. The Idukki hydroelectric plant la on the river

- (a) Godavari
- (b) Krishna
- (c) Periyar
- (d) Tungabhadra

Ans: (c)

489. A fertile soil, suitable growing common crops, is like to have a pH value of

(a) three



Gillz mentor e-learning PREPARATION WI



- (b) four
- (c) six to seven
- (d) nine to ten

Ans: (d)

490. Which one of the following pairs is correctly matched?

- (a) Teak: Jammu and Kashmir
- (b) Deodar: Madhya Pradesh
- (c) Sandalwood : Kerala
- (d) Sundari: West Bengal

Ans: (d)

491. The largest area under plantation in India is in

- (a) Kerala
- (b) Karnataka
- (c) Tamil Nadu
- (d) Assam

Ans: (d)

492. Match the following:

List-II List-II

(Mangrove) (State)

- A. Achra Ratnagiri 1. Karnataka
- B. Coondapur 2. Kerala
- C. Pichavaram 3. Andhra Pradesh

- D. Vembanad
- 4. Maharashtra
- 5. Tamil Nadu

Codes:

A

B

D



Gillz mentor e-learning PREPARATION WIT



499

(a) 2

1

5

4

(b) 4

5

3

2

(c) 2

5

3

4

(d) 4

1

5

2

Ans: (d)

493. Open stunted forests with bushes and having long roots and sharp thorns or spines are commonly found in

- (a) Eastern Odisha
- (b) North-Eastern Tamil Nadu
- (c) Shiwaliks and Terai regions
- (d) Western Andhra Pradesh

Ans: (d)

Package 2

ackage 3

494. The shape of the Himalayas is like

- (a) A straight line
- (b) An arc
- (c) A zigzagline
- (d) A spiral

Ans: (b)

Subscribe Brown

Subscribe New

495. When dew point la reached it is said that at that temperature

- (a) the atmosphere is said to be saturated with water vapour
- (b) the relative humidity of the atmosphere is 100%
- (c) the atmosphere can hold no more water vapour
- (d) All the above

Ans: (a)

496. The approximate age of the Aravillis range is

- (a) 370 million years
- (b) 470 million years
- (c) 570 million years



Gillz mentor e-learning BEST PREPARATION WITH US



CLICK HERE TO GET PSPCL MOCK TEST

HURRY UP!

Package 1

Package 3

299

THE PROPERTY AND A TOOL

50 Section Test

Valuable Tribunities

Subscribe Now

499

All Dringaly carel Teams

DOCK SHOULD BE THESE

Access teams I become a file.

Walnutty Strengths.

Subject to a second

599

All Danjah raist 1 sar

EFFOR Toron West

transport Aff E. Donaldo - PTAF

Calculate 12 Charles

subscribe New

(d) 670 million years

Ans: (d)

497. Which one of the following statements is not true?

- (a) Ghaggar's water is utilized in the Indira Gandhi Canal
- (b) Narmada raised from Amarkantak region
- (c) Nizatn Sagar is situtated on the Manjra river
- (d) Penganga is a tributary of the Godavai





498. Which of the following is a natural harbour?

- (a) Visakhapatnam
- (b) Mumbai
- (c) Chennai
- (d) Kolkata

Ans: (b)

Package 2 Package

499

499. Which of the following hill stations is not located in Himachal Pradesh?

- (a) Kulu
- (b) Manali
- (c) Shimla
- (d) Ranikhet

Ans: (d)

500. Which of the following States is called the "Garden of Spices"?

- (a) Karnataka
- (b) Kerala
- (c) Andhra Pradesh
- (d) Tamil Nadu

Ans: (b)



Gillz mentor e-learning BEST PREPARATION WITH US



CLICK HERE TO GET PSPCL MOCK TEST

HURRY UP!

299
Chay respect to the access to the control of th

Al-99
Alt Dringay Carel Treams
Store Execution Test
100 - Section Test
Access Secure I Troops & PDF
Valuative ST Facility

An Dangan cour Tealms

1005 Diock Teat

2005 Section Test

1005 Topic Write

Access All I Dooks - PDF

Valuativ 12 Floriths

Subscribe Now

501. The capacity of the atmosphere to hold water vapour

- (a) Increases as the temperature increases
- (b) Decreases as the temperature increases
- (c) Increases as the temperature decreases
- (d) Decreases as the temperature decreases

Ans: (a)

502. In India the problem of utilisation of agricultural wastes is in

- (a) Conversion of cellulose into sugar
- (b) Conversion of bran into molasses
- (c) Conversion of starch into alcohol
- (d) Conversion of sugar into carbohydrates

Ans: (a)

Package 2

ackage 3

503. Consider the following statements:

- 1. Tides are of great help in navigation and fishing
- 2. High tide enables big ships to enter or leave the harbour safely
- 3. Tide prevents siltation in the harbours
- 4. Kandla and Diamond Harbour are tidal ports

Which of these statements are correct?

Salba editor Nava

- (a) 1 and 4
- (b) 2, 3 and 4
- (c) 1, 2 and 3
- (d) 1, 2, 3 and 4

Ans: (d)

504. Which of the following is a new bio-fertilizers?

- (a) Green Blue Algae
- (b) Nitrates
- (c) Compost
- (d) Farmyard manure



Gillz mentor e-learning BEST PREPARATION WITH US



CLICK HERE TO GET PSPCL MOCK TEST

HURRY UP!

Package 1

ockage 3

299

Child bester I vivore acces.

50 Section Test

Stock and Southern Fill II

Votable Principle

Subscribe Now

499

All Dringaly carel Teams

Accessoration II houses a filter

Valuation Strengths.

Subscribe How

599

All bangati casar 1 san

Access All I books - Dist

Calculate 12 Characters

subscribe New

Ans: (a)

505. Which of the following is a tropical monsoon crop?

- (a) Jowar
- (b) Chillies
- (c) Rice
- (d) Ragi

Ans: (c) Gillz mentor e-learning



506. Soyabeans are rich in

- (a) Vitamin A
- (b) Proteins
- (c) Minerals
- (d) Carbohydrates

Package 2

Package 3

Ans: (b)

507. Rotation of crops means

- (a) Same crop is grown again and again
- (b) Two crops are grown simultaneously to increase productivity of the soil
- (c) Different crops are grown in succession to maintain the soil fertility
- (d) None of the above

Ans: (c)

508. Which of the following is the correct order of increasing size of the grains of soil particles?

- Clay 1.
- Silt
- Sand
- Gravel
- **BCDA** (a)
- **ABCD** (b)



Gillz mentor e-learning BEST PREPARATION WITH US



499

- (c) DCBA
- (d) ADCB

Ans: (b)

509. Match List I with List II and select the correct answer by using the codes gives below the lists:

List-I (Climatic conditions) List-II or e-learning (Resons) A. Chennai is warmer than Kolkata North-East Monsoon B. Snowfall in Himalayas Altitude C. Rainfall decreases from West Bengal to Punjab Western depressions D. Sutlej-Ganga Plain gets some rain in winter Distance from sea 5. Latitude

Codes:

B (a) 1 (b) 4 (c) 5

- (d) 5
- 3
- 4

Ans: (c)

510. Which State in India is known as the 'Granary of India'?

- (a) Haryana
- (b) Andhra Pradesh



Gillz mentor e-learning PREPARATION WITH



499

- (c) Punjab
- (d) Kerala

Ans: (c)

- 511. What is the main advantage of transplantation method in rice cultivation?
 - (a) This method ensures maximum utilization of land
 - (b) It is helpful in achieving an economical use of water and a higher yield of grain
 - (c) It helps in early harvesting
 - (d) The draining of water from the field before harvesting is made easy

Ans: (b) -kage 1

Package 2

Package 3

- 512. With reference to the area devoted to its cultivation pulses hold the third place in India. Which crops occupy the first and second places respectively?
 - (a) Rice and Wheat
 - (b) Rice and Cotton
 - (c) Jowar and Cotton
 - (d) Jowar and Bajara

Ans: (a)

- 513. Which of the following types of soils is most suited for tea cultivation?
 - (a) Laterite soils
 - (b) Red soils

- (c) Black soils
- (d) Alluvial soils

Ans: (a)

514. Which of the following is not one of the important steps in



processing tea leaves?

- (a) Withering
- (b) Rolling
- (c) Fermenting
- (d) Drying

Ans: (c)

515. What is the best source of pure cellulose?

- (a) Coirest preparation with us
- (b) Cotton fibre
- (c) Jute fibre
- (d) Hemp

Ans: (b)

Package 2

Package:

516. Which is the best irrigated State in India?

- (a) Andhra Pradesh
 - (b) Uttar Pradesh
 - (c) Punjab
 - (d) Maharashtra

Ans: (c)

Subscribe Now

Subscribe Nev

517. Which of the following is not a multi-purpose project involving more than one State in India?

- (a) Nagarjunasagar
- (b) Damodar Valley Corporation
- (c) Bhakra Nangal
- (d) Chambal

Ans: (a)

- 518. On which of the following sets of rivers are Nagarjunasagar, Ukai, Hirakud, and Thein Dam located respectively?
 - (a) Krishna, Mahanadi, Godavari, Tapi



- (b) Cauvery, Krishna, Narmada, Beas
- (c) Krishna, Tapi, Mahanadi, Ravi
- (d) Godavari, Brahmaputra, Narmada, Yamuna

Ans: (c)

519. What was the primary purpose of constructing the Farakka Barrage?

- (a) Preservation and maintenance of Kolkata port for navigation
- (b) To supply Ganga water to Bangladesh
- (c) To bring additional area of West Bengal under irrigation
- (d) To meet the chronic power shortage in Kolkata

Ans: (a)

520. Which dam in India has the distinction of being the longest main stream dam in the world?

- (a) Bhakra Nangal Dam
- (b) Rihand Dam
- (c) Tehri Dam
- (d) Kosi Project

Ans: (c)

521. Govind Ballabh Pant Sagar which has the distinction of being the largest man-made lake in Asia, forms part of

- (a) Damodar Valley Project
- (b) Chambal Project
- (c) Tehri Dam
- (d) Kosi Project

Ans: (b)

522. Which one of the following provides the correct sequence of occurrence of four towns/cities as one proceeds from west to east?



Straine Less
Straine Hon Test
Section Source PER
Valuation Transition

Subscribe Now

An Dringay Cover Teams

Store Excellent

1000 Section Test

Access Secure E brooks a PEN

Matchew St Daniths

All Dissipational Technical and America Technical Technical Technical Access Affil Dissipation Volume V. 12 February 12 Februa

- (a) Rajkot, Baroda, Kharagpur, Bilaspur
- (b) Bikaner, Aligarh, Darbhanga, Nowgong
- (c) Indore, Rourkela, Agartala, Jamshedpur
- (d) Nasik, Aurangabad, Berhampur, Nanded

Ans: (b)

523. Which of the following is not one of the non-conventional sources of energy in India?

- (a) Solar Energy EPARATION WITH US
- (b) Geo-Thermal Energy
- (c) Thermal Energy
- (d) Tidal Power

Ans: (c)

Package 2

Package 3

524. Which of the following non-conventional sources of energy holds out the maximum promise in India?

- (a) Solar Energy
- (b) Geothermal Energy
- (c) Tidal Energy
- (d) Wind Energy

Subscribe Now

Subscribe Now

Ans: (a)

525. In India the most important source of energy is

- (a) Petroleum
- (b) Coal
- (c) Nuclear
- (d) Hydro-electricity

Ans: (b)

526. What is meant by 'energy crisis'?

- (a) Shortage of hydro-electricity
- (b) Malnutrition leading to short supply of energy in the human



Gillz mentor e-learning BEST PREPARATION WITH US



CLICK HERE TO GET PSPCL MOCK TEST

HURRY UP!

Package 1
Package 2
Packag

2599
All Danjah caka Tsama
and Tarak Test
2005 Section 1981
1005 Form Write
Access All L Danks - PDF
Volume L2 Limites
Subscribe Now

body

- (c) Shortage of the thermal power
- (d) Impending danger of total exhaustion of fossil fuels like coal and petroleum

Ans: (b)

- The Bhadravati Steel Plant is the only plant which is managed by a State Government. Which is that State Government?
 - (a) Tamil Nadu
 - (b) Odisha
 - (c) Andhra Pradesh
 - (d) Karnataka

Ans: (d)

- 528. Which of the following is the major centre of production of railway wagons?
 - (a) Asansol
 - (b) Chittaranjan
 - (c) Jamshedpur
 - (d) Perambur

Ans: (a)

- 529. Which of the following fertilisers provides maximum amount of nitrogen?
 - (a) Calcium Nitrate
 - (b) Urea

- (c) Ammonium Sulphate
- Nitrolium (d)

Ans: (b)

530. Which sugar is obtained from grapes



- (a) Lactose
- (b) Maltose
- (c) Glucose
- (d) Sucrose

Ans: (c)

as an 'ecological hot spot'?

- (a) Western Himalayas
- (b) Eastern Himalayas
- (c) Western Ghats
- (d) Eastern Ghats

Ans: (c)

Package 2

Package:

- 532. Which of the following is not one of the reasons for concentration of jute mills in Kolkata?
 - (a) Cheap and abundant power supply
 - (b) Availability of coal
 - (c) A large supply of cheap labour and water required for industry
 - (d) The port of Kolkata can easily export all the jute goods

Ans: (a)

533. The thermal power plant of Bokaro is located in

- (a) Bihar
- (b) Chhattisgarh
- (c) Jharkand
- (d) Odisha

Ans: (c)

534. Khetri project in Rajasthan has been set up for producing

- (a) Zinc
- (b) Manganese



Gillz mentor e-learning BEST PREPARATION WITH US



CLICK HERE TO GET PSPCL MOCK TEST

HURRY UP!

299

The penchance rest

The trace lost

Service same fill

Validay Trianths

Subscribe Now

.

All Dangage and Transaction and Control Section 1981

Control Section 1981

Control Section 2 Control

Subscribe How

Package 3

SHIPMAN TOOK TOOK SHIPMAN SHIPMAN SHIPMAN SHIPMAN TOOK TOOK

nema All E Danies - Park

a based has bloom

- (c) Copper
- (d) Salt

Ans: (c)

535. What is Pimpri, a place in Maharashtra, known for

- (a) Leather goods
- (b) Soaps
- (c) Electric goods
- (d) Penicillin



Ans: (d)

536.	Match	me	10110	wing:

List-I

(Places) A. Hyderabad

- B. Tiruchirapalli
- C. Surat
- D. Nasik

List-II

(Rivers)

- 1. Godavari
 - 2. Tapi
 - 3. Cauvery
 - 4. Musi

Codes:

Α

B

D

- (a) 4

- (b)

- (c)

- (d) 2
- 4
- 1
- 3

Ans: (a)

- 537. Which of the following is not a major rubber producing states?
 - (a) Kerala



Gillz mentor e-learning BEST PREPARATION WITH US



CLICK HERE TO GET PSPCL MOCK TEST

HURRY UP!

299

The paper there and a section feet section feet some feet section feet section

499
All bringing covil reasons
2007 Lands field
1005 Section Test
Acres Senior F brings a PLF
Valudity Straintles

599

An bingar cost Teams

1003 Direct Team

2003 Section Dest

1004 Franciscos

Anness All El Books - Par

Valoury 12 Francis

- (b) Karnataka
- (c) Tamil Nadu
- (d) Odisha
- (e) All of these

Ans: (d)

538. Which of the following is a Horticulture Crop?

- (a) Paddy mentor e-lear
- (b) Wheat = PREPARATION WITH US
- (c) Mango
- (d) Bajara RE OGE PSP CLIVOCK ES
- (e) None of these

Ans: (c)

Package 2

Package:

- 539. The Govt. of India has decided to increase the export of cashewnut. Which of the following is NOT a majorcashewnut growing State?
 - (a) Goa
 - (b) Maharashtra
 - (c) Kerala
 - (d) Andhra Pradesh
 - (e) Uttar Pradesh

Ans: (e)

540. "Indira Gandhi Canal", which is around 450 km long, provides irrigation facility mainly to which of the following states?

- (a) Punjab
- (b) Haryana
- (c) Madhya Pradesh
- (d) Gujarat
- (e) Rajasthan



Gillz mentor e-learning BEST PREPARATION WITH US



CLICK HERE TO GET PSPCL MOCK TEST

HURRY UP!

Packago 1

rickage 3

299

ening people (Aleck Teet)

50 Section Test

Secretarios permanente (m.

To the or the Man

499

All Dringaly carel Teams

no che sveneta ne al Tresit.

Access Samme E. Loones a PEU

Walnutty STEmpter

Subject to a second

599

All Dungati Cales Local

EFFOR Toron West

brown All F. Brooks - Day

Calculate 12 Characters

a ba called Name

Ans: (e)

541. Which of the following la the major rubber producing states in India?

- (a) Punjab
- (b) Odisha
- (c) West Bengal
- (d) Kerala
- nentor e-learning (e) Madhya Pradesh



Ans: (d)

542. The NTPC has decided to set up its first coal-based power plant in which of the following North-Eastern States?

- (a) Assam
- (b) Arunachal Pradesh
- Mizoram
- (d) Meghalaya
- (e) None of these

Ans: (a)

543. Which of the following is a major sugarcane-producing state in India?

- (a) Odisha
- (b) Arunachal Pradesh
- (c) Kerala
- (d) Maharashtra
- (e) Manipur

Ans: (d)

- 544. Which of the following is/are considered a Renewable Source of Energy?
 - (A) Wind Energy
 - Solar Energy (B)



Gillz mentor e-learning PREPARATION WI



- (C) Nuclear Energy
- (a) Only (A)
- (b) Only (B)
- (c) Only (C)
- (d) Only (A) and (B)
- (e) All (A), (B) and (C)

Ans: (d) Gillz mentor e-learning



- (a) Wheat
- (b) Rice ERETO GET PSPCL MOCKTES
- (c) Maize
- (d) Jowar
- (e) Cotton

Ans: (e)

546. India is the largest tea producing country in the world. It is grown in which of the following states mainly?

- (a) Punjab
- (b) Haryana
- (c) Bihar
- (d) Odisha
- (e) Assam

Ans: (e)

547. Which of the following cannot be called a rubber-producing state?

- (a) Kerala
- Uttar Pradesh (b)
- Tamil Nadu
- (d) Karnataka
- (e) All are rubber-producing states



Gillz mentor e-learning PREPARATION WITH



1499

Ans: (b)

548. Which of the following is grown in the cold climate of Kashmir?

- (a) Coconut
- (b) Palm
- (c) Saffron
- (d) Jutellz mentor e-learning
- (e) All of these



Ans: (c)

549. Which of the following is NOT a plantation crop?

- (a) Coconut
- (b) Potato
- (c) Oil Palm
- (d) Cashew
- (e) Rubber

Ans: (b)

550. Which of the following is NOT a cash crop?

- (a) Tobacco
- (b) Cotton
- (c) Coffee
- (d) Bajara
- (e) Tea

Ans: (d)

551. Gold Mines in India are located mainly in

- (a) Kolar
- (b) Raniganj
- (c) Jadugoda
- (d) Veeranam
- (e) None of these



Gillz mentor e-learning BEST PREPARATION WITH US



CLICK HERE TO GET PSPCL MOCK TEST

HURRY UP!

Package 1

.

rickinge 3

Child bester Chiefe Level

The Children Losse

SUSSILIOU IOSE

Material at Street Sec.

Subscribe Now

499

All Dringage court Twares

Valuation 20 Character

Subscribe Now

599

All Diagna cost 1 san

1000000

anne All Filmsky - Dist

Calculate 12 Charles

a baselina Nasa

Ans:	(a)
<i></i>	XX

552. Which of the following is known as the 'Pearl City'?

- (a) Kandla
- (b) Tuticorin
- (c) Kochi
- (d) Hyderabad

Ans: (d)

Gillz mentor e-learning

553. The Buckingham Canal, which has been declared a National Waterway of India recently, is a canal running from

- (a) Punjab to Haryana
- (b) Mumbai to Goa
- (c) Vijayawada to Villupuram
- (d) Cochin to Kozhikode
- (e) Kanyakumari to Rameshwaram

Ans: (c)

554. In which of the following states is Rosa Power Plant located?

- (a) Uttar Pradesh
- (b) Madhya Pradesh
- (c) Odisha
- (d) Haryana
- (e) Punjab

Ans: (b)

555. Which of the following is NOT a food crop?

- (a) Maize
- (b) Bajra
- (c) Paddy
- (d) Wheat
- (e) Cotton



Gillz mentor e-learning BEST PREPARATION WITH US



CLICK HERE TO GET PSPCL MOCK TEST

HURRY UP!

Parkage 1

299

enrigiosabel American

STATE STATE OF THE STATE OF

Sections because FILE

Votable 17 builties

Subscribe Now

499

Alt bringing const. I some

Valuation 20 Character

Chinese has been

Package 3

599

All Dunguit Coat Tocal

titos: Topo wase

Access Add Charles - Day

School of Charles

subscribe New

Ans: (e)

- 556. India has the second largest concentration of tribal people in the world. Which of the following countries is the first in this regard?
 - (a) France
 - (b) China
 - (c) Iraq | z mentor e-learning
 - (d) Iran
 - (e) Africa



Ans: (e) A HERETO GET PSPCL MOCK TEST

- 557. Which of the following is the name of very violent and serious type of winds which bring a lot of disaster?
 - (a) Trade winds
 - (b) Hurricane
 - (c) Cirrus
 - (d) Stratus
 - (e) None of these

Ans: (b)

Subscribe Now

Subscribe Nev

- 558. In which of the following states, Teesta Urja hydro-power project is proposed to be set up?
 - (a) Sikkim
 - (b) Andhra Pradesh
 - (c) West Bengal
 - (d) Arunachal Pradesh

(e) Assam

Ans: (a)

559. India shares its border with China along the Himalayan range. Which of the following states touches the border of China?



Gillz mentor e-learning BEST PREPARATION WITH US



CLICK HERE TO GET PSPCL MOCK TEST

Package 1
Package 2
Package 3

* 299
**ing twint there test*

* An inapply and Trains

* Subscribe Now

Package 2

Package 3

* 499

* 599

**All bumps and Trains

* An inapply and Trains

* An in

- (a) Punjab
- (b) Bihar
- (c) Arunachal Pradesh
- (d) Chhattisgarh
- (e) All of these

Ans: (c)

560. Which of the following is NOT a plant product?

- (a) Camphor PREPARATION WITH US
- (b) Aloe vera
- (c) Vanilla
- (d) Kiwi
- (e) All are plant products

Ans: (e)

561. Major producer of mulberry silk in India is

- (a) Jammu and Kashmir
- (b) Jharkhand
- (c) Karnataka
- (d) Assam
- (e) Himachal Pradesh

Ans: (c)

562. Which of the following places in India does not have a nuclear power plant?

- (a) Narora
- (b) Rawatbhata



- (c) Silchar
- (d) Tarapore
- (e) Kalpakkam

Ans: (c)



Gillz mentor e-learning BEST PREPARATION WITH US



CLICK HERE TO GET PSPCL MOCK TEST

HURRY UP!

Package 1

299

error respect to the reservoir

50 Section Test

er one our or

Subscribe Man

499

All Dringshound Teams

no che sveneta ne al Tresit.

Access territor II bronnes e III.II

Valuation Strengths.

Subscribe Now

Package 3

599

100% Drock Sext

anne All F. Donales - Drive

Calculate 12 Charles

subscribe New

563. Kanha Tiger Reserve is situated in Mandla district of

- (a) Rajasthan
- (b) Uttar Pradesh
- (c) Chhattisgarh
- (d) Madhya Pradesh
- (e) Maharashtra

Ans: (d) Gillz mentor e-learning

564. Which one of the following Indian rivers does not have a delta at its egress?

- (a) Tapi
- (b) Godavari
- (c) Cauvery
- (d) Mahanadi

Ans: (a)

565. The Jawar mines of Udaipur are famous for

- (a) Marble
- (b) Zinc
- (c) Granite
- (d) Bauxite

Ans: (b)

566. Match the following:

List-II List-II

A. Varanasi I. Indian Rare Earths Ltd

B. Koyali II. Hindustan Machine Tools Ltd

C. Pinjore III. Diesel Locomotive Works

D. Alwaye IV. Petro-Chemical Complex

Codes:



Gillz mentor e-learning BEST PREPARATION WITH US



CLICK HERE TO GET PSPCL MOCK TEST

HURRY UP!

Parkage 1

ackage 3

299

At way three her Howell

Votable Tribuilties

Subscribe Now

499

All Divingary Const. Francis

Otto Secretary Lent

Accessor territor II Territor e ITAT

Valuation Strengths.

Title costs a second

599

1000 Dick best

2009 Section less.

titos fopo wese

a baselina Naw

- B D (a) I II III IV (b) IV Ш II (c) III IV (d) III IV
- Ans: (c)

567. Oil refinery located near the of field is

- (a) Nunamati
- (b) Visakhapatnam
- (c) Mathura
- (d) Koyali

Ans: (a)

568. Khasi and Garo tribes mainly live in

- (a) Kerala
- (b) Tamil Nadu
- (c) Meghalaya
- (d) Mizoram

Ans: (c)

569. The largest producer of wood pulp is

- (a) India
- (b) Canada
- (c) Russia
- (d) USA

Ans: (d)

570. The places Alwaye, Koyna and Korba have

- (a) Aluminium Industries
- (b) Thermal Power Plants
- (c) Oil Refineries



Gillz mentor e-learning BEST PREPARATION WITH US



CLICK HERE TO GET PSPCL MOCK TEST

HURRY UP!

299

Imagination there are a second relation feet second relation that we will be a second relation to the second

499
Althogacout reason and test
rode Section Test
Access Same Chamber (Chr.
Mahality, Schantley

All Danjan cases Learns
and Lines From More
Access All Lines - PDF
Volunty - 12 Fronths
Subscribe Now

(d) Nuclear Power Plants

Ans: (a)

571. 'Blight' the disease of potato can be cured by

- (a) Dionine
- (b) Bordeaux mixture
- (c) Diathane
- (d) DDT | z mentor e-learning

Ans: (b) BEST PREPARATION WITH US



572. Match the following:

List-I

List-II

(Lakes) (States) Package 2

Package 3

- A. Wular
- 1. Odisha
- B. Chilka
- 2. Rajasthan
- C. Loktak
- 3. Manipur

- D. Nakki
- 4. Jammu and Kashmir

Codes:

- A B C
- (a) 1
- **a**
- 3
- 4

- (b) 4
- 1
- 3
- 2

- (c) 3
- 4
- 1
- 2

- (d) 4
- 3
- 2
- 1

Ans: (b)

- 573. India's indigenous pigs generally give birth to _____ young ones at a time.
 - (a) 10 to 12
 - (b) 8 to 10



Gillz mentor e-learning BEST PREPARATION WITH US



CLICK HERE TO GET PSPCL MOCK TEST

HURRY UP!

299

Interest of the Lost

Straight Lost

Straight Lost

Accords Same Plan

Valuable Tribuiths

ALSO
All bringsty cost is some some field took section test tooks a fill without a fill without a fill without a fill builds.

All Dissipar color Technic 1003 Direck Teat 2003 Section Test 1003 Topic Wise Access All I Direcks - Plat Maliatry 12 Floritis

- (c) 4 to 6
- (d) 2 to 4

Ans: (c)

574. The principal cause of soil damage in Punjab and Haryana is

- (a) Deforestation
- (b) Soil erosion
- (c) Excessive cultivation
- (d) Salinity and water logging



Ans: (d)

575. Which one of the following is a breed of cattle famous for high milk yield as well as draught capacity?

- (a) Mewati
- (b) Tharparkar
- (c) Kankrej
- (d) Red Sindhi

Ans: (b)

576. Main constituents of biogas are

- (a) Methane and carbon monoxide
- (b) Butane and carbon monoxide
- (c) Methane and carbon dioxide
- (d) Ethylene and carbon dioxide

Ans: (c)

577. Consider the following mountain ranges of Jammu and

Kashmir:

- 1. Karakoram
- 2. Ladakh
- 3. Zanskar
- 4. Pir Panjal



Gillz mentor e-learning BEST PREPARATION WITH US



CLICK HERE TO GET PSPCL MOCK TEST

HURRY UP!

Package 1

Package 3

299

THE PARTY LAND TO SELECT

SUSSELLION LOST

Secretary Service Clin

Subscribe Now

499

Alt Dringaly const. Escapes

O'Cle Secretaria Levil

Accessor territor II Territor e ITAT

Walnutty Strainting

Subjection Brown

599

All Danjah Casal Total

HIDOX Toppor weeks

Access All E. Donales - 1959.

Calculate 12 Characters

subscribe New

Which of the following arrangements is correct according to their locations from north to south?

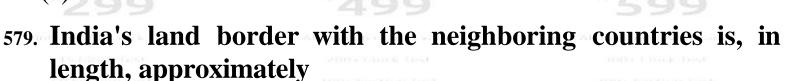
- (a) 2, 3, 1, 4
- (b) 1, 4, 3, 2
- (c) 1, 2, 3, 4
- (d) 2, 4, 1, 3

Ans: (c) Gillz mentor e-learning



- 578. Which of the following is a non-metallic mineral?
 - (a) Bauxite
 - (b) Magnesium
 - (c) Gypsum
 - (d) Manganese

Ans: (c)



- (a) 8 thousand km
- (b) 15 thousand km
- (c) 10 thousand km
- (d) 16 thousand km

Ans: (c)

- 580. Which of the following rivers of the Indian sub-continent covers the longest distance from its source to the sea into which it drains?
 - (a) Indus

- (b) Godavari
- Ganga (c)
- Brahmaputra

Ans: (c)



Gillz mentor e-learning PREPARATION WITH



499

- 581. The paleomagnetic results obtained from India indicate that in the past, the Indian landmass has moved
 - (a) northward
 - (b) southward
 - (c) eastward
 - (d) westward

Ans: (a) Gillz mentor e-learning



List-I List-II

- A. Deccan Traps 1. Late cenozoic
- B. Western Ghats 2. Pre-cambrian
- C. Aravalli 3. Cretaceous Eocene
- D. Namada-Tapi Alluvial deposits
 - 5. Plestocene

Codes:

5/blaribe New	D	Subscribe	Now D
(a) 3	5	1	4
(b) 3	1	2	5
(c) 2	1	3	4
(d) 1	4	2	5

Ans: (b)

4. Cambrian

583. The only State which produces saffron in the Indian Union is

- (a) Assam
- (b) Rajasthan
- Jammu and Kashmir
- (d) Sikkim



Gillz mentor e-learning PREPARATION WITH

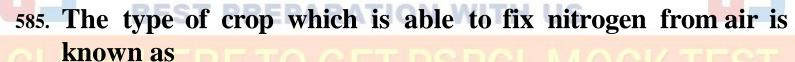


A	ns:	(c)
_		\sim

584. The total length of the river Ganga is about

- (a) 3000 km
- (b) 3425 km
- (c) 2500 km
- (d) 2750 km

Ans: (c) Gillz mentor e-learning



- (a) Legume
- (b) Rice
- (c) Tuber
- (d) Potato

Ans: (a)

586. Indian Standard Time (IST) is determined according to the

local time of which one of the following longitudes?

- (a) 0° Longitude
- (b) 68° E Longitude
- (c) c) $^{97\frac{1}{4}g}$ E Longitude
- (d) d) $82\frac{1}{2}$ E Longitude

Ans: (d)

587. Which one of the following Indian towns has the longest sea beach?

- (a) Kolkata
- (b) Mumbai
- (c) Chennai
- (d) Cochin

Ans: (c)



Gillz mentor e-learning BEST PREPARATION WITH US



CLICK HERE TO GET PSPCL MOCK TEST

HURRY UP!

Package 1

299

error respect to the reservoir

50 Section Test

Materials Transition

Subscribe Now

499

Alt Dringaly carel Teams

Access termine II brontes e d'Ibri

Valuation Strengths.

Subscribe Now

Package 3

599

Charles execute territoria

HIDOX Toppor weeks

Access All I books - Day

Valuative 12 Characters

subscribe New

588. Which of the following States has the most critical problem of erosion of its coastal areas by the sea?

- (a) Kerala
- (b) Andhra Pradesh
- (c) West Bengal
- (d) Tamil Nadu

Ans: (a) Gillz mentor e-learning



- 589. Coal is an example of
 - (a) Igneous rocks
 - (b) Sedimentary rocks
 - (c) Metamorphic rocks
 - (d) None of the above

Ans: (b)

590. River Luni drains into

- (a) Kerala Coast
- (b) Ganga delta
- (c) Godavari delta
- (d) Rann of Kachchh

Ans: (d)

- 591. The State in India which produces the largest quantity of common salt is
 - (a) Rajasthan
 - (b) Kerala
 - Maharashtra



(d) Gujarat

Ans: (d)

592. Urea is prepared by the chemical reactions of

(a) Ammonium sulphate and calcium chloride



Gillz mentor e-learning BEST PREPARATION WITH US



CLICK HERE TO GET PSPCL MOCK TEST

HURRY UP!

299
Chity Petrol Pales and Technical Lost
Street Both
Street Some Pitt
Valuable Telepiths
Subscribe Now

499
Alt Dringay Covil Teams
2000 Exact feet
1000 Section Test
Access Secure E tronks a PER
Matchiev S Flamilies

599
All Dangate color Technic
and a france Leafe
2005 Section Lest
1005 Teams Write
Access All L. Dankes - Par
Volumy 12 Flances
Subscribe Now

- (b) Ammonia and carbon dioxide
- (c) Chlorine and water
- (d) Acetamide and ethyl alcohol

Ans: (b)

593. For the study of climate which of the following is not relevant?

- (a) Flash point
- (b) Steenson screen
- (c) Dew point
- (d) Hygrogram

Ans: (a)

594. The famous Ama<mark>rnath and Vaishnodevi shrines are located in the State of</mark>

- (a) Uttar Pradesh
- (b) Madhya Pradesh
- (c) Rajasthan
- (d) Jammu and Kashmir

Ans: (d)

Subscribe Now

Subscribe New

595. Which of the following is not a seed borne disease?

- (a) Redrot of sugarcane
- (b) Potato mosaic
- (c) Brown leaf spot of rice
- (d) Black gram of cotton

Ans: (b)

596. The Buckincham Canal is an inland water way in

- (a) United Kingdom
- (b) Australia
- (c) India



Gillz mentor e-learning BEST PREPARATION WITH US



CLICK HERE TO GET PSPCL MOCK TEST

HURRY UP!

Parkage 1

Les .

ackage 3

299

CITED DISDOL CALCULATION

SU Section Test

Section Seatons Philip

Waterlety Tribuilties

Subscribe Now

499

All Dringely Creek Common

.....

Access some E. books a PER

Walnutty Strengths.

Subscribe How

599

All bringing cost. Exam

seem All I Donales - Divi

Calculate 12 Characters

subscribe New

(d) New Zealand

Ans: (c)

597. The Chennai – Bengaluru – Coimbatore - Madurai region is

- (a) A major industrial region
- (b) A major agricultural region e-learning
- (c) Mangrove forest region
- (d) Dry Mountainous (Hilly) region



Ans: (a)

598. In which of the following states are the Aravalli mountains located

- (a) Jammu and Kashmir
- (b) Rajasthan
- (c) Himachal Pradesh
- (d) Madhya Pradesh

Ans: (c)

599. Which of the following is not one of the reasons why the northern mountains are of great importance to India

- They protect the country from invasion
- (b) They influence the climate
- They provide water to the plains
- They possess valuable vegetation and animal life

Ans: (a)

600. Which of the following statements about the Himalayan rivers is not correct?

- (a) They have very large basins
- (b) Many of them pass through giant gorges
- (c) They perform very little erosion activity



Gillz mentor e-learning BEST PREPARATION WITH US



CLICK HERE TO GET PSPCL MOCK TEST

HURRY UP:

299

Chry DSDCL Clark Food

Assessment Fost
Second Seame Plin
Valuative Valuation

*499
All Dangay Cast Transaction Less
100 Section Less
Acress Same Ellows & PDF
Valedity #1 Buildis

All Danjub caset Teams
and Thick Teat
2005 Section Lest
1005 Torm Wive
Access All L Danks - PLV
Volunty 12 Franchs
Subscribe Now

Over the plain they display a strong meandering tendency and often shift their beds

Ans: (c)



